

Julie Leonard, Chair, Place 1 LaKesha Small, Vice Chair, Place 7 Anthony Butler, Place 2 Cresandra Hardeman, Place 3 Prince John Chavis, Place 4 Jennifer Wissmann, Place 5 Cecil Meyer, Place 6

Planning & Zoning Commission Regular Meeting

Wednesday, April 13, 2022 at 6:30 PM

Manor City Hall, Council Chambers, 105 E. Eggleston St.

AGENDA

CALL TO ORDER AND ANNOUNCE A QUORUM IS PRESENT

PUBLIC COMMENTS

Comments will be taken from the audience on non-agenda related topics for a length of time, not to exceed three (3) minutes per person. Comments on specific agenda items must be made when the item comes before the Commission. To address the Planning and Zoning Commission, please complete the white card and present it to the City staff prior to the meeting. No Action May be Taken by the Planning and Zoning Commission During Public Comments.

PUBLIC HEARING

1. Conduct a public hearing on a Rezoning Application for 0.198 acres, more or less, Lot 5 and West ½ of Lot 4, Block 9, A.E. Lane Addition, and being located at 109 West Lane Avenue, Manor, TX from Single Family Suburban (SF-1) to Neighborhood Business (NB).

Applicant: Wenkai Chen Owner: Wenkai Chen

2. Conduct a public hearing on a Rezoning Application for 10.945 acres, more or less, out of the AC Caldwell Survey No. 52, Abstract No. 154, and being located at 15001 US Hwy 290 E, Manor, TX from Agricultural (A) to Medium Commercial (C-2).

Applicant: Duque States, LLC Owner: Duque States, LLC

3. Conduct a public hearing on a Rezoning Application for 6.533 acres, more or less, Town of Manor, Block 15, Lots 6-10, Block 17, Lots 1-10, Block 18, Lots 1-10, Block 19, Lots 1-10, Block 20, Lots 1-5, Block 74, Lots 1-5, and 0.397 acres out of the James Manor Survey No. 40, Abstract 546, and being located near the intersection of N. LaGrange Street and East Lane Avenue, Manor, TX from Manufactured Home (MH-1), Light Commercial (C-1), and Single Family Suburban (SF-1) to Townhome (TH). Applicant: BGE, Inc.

Owner: Lane Ave Development, LLC

4. Conduct a public hearing on a Rezoning Application for 86.05 acres, more or less, out of the AC Caldwell Survey No. 52, Abstract 154, and being located at 13301 US Hwy 290 E, Manor, TX from Single Family Suburban (SF-1) to Medium Commercial (C-2), Multi-Family 25 (MF-2), and Townhome (TH).

Applicant: SEC Planning, LLC

Owner: Manor 290 OZ Real Estate, LP

5. Conduct a public hearing on a Rezoning Application for 13.224 acres, more or less, out of the James Manor Survey No. 40, Abstract No. 546, and being located near the intersection of East Parsons Street and Bastrop Street, Manor, TX from Light Commercial (C-1) to Multi-Family 25 (MF-2).

Applicant: Metcalfe, Wolff, Stuart & Williams, LLP

Owner: Dwyer Realty Companies

6. Conduct a public hearing on a Rezoning Application for 26.30 acres, more or less, out of the Greenbury Gates Survey No. 63 and James Manor Survey No. 40, and being located near the intersection of N. FM 973 and Shadowglen Trace, Manor, TX from Medium Commercial (C-2) to Multi-Family 25 (MF-2).

Applicant: Metcalfe, Wolff, Stuart & Williams, LLP

Owner: Edward Butler

7. Conduct a public hearing on a Specific Use Permit Application for 3.40 acres, more or less, and being located at 13801 N. FM 973, Manor, TX to permit a Gas Station Use. Applicant: JAB Engineering, LLC

Owner: Platinum 973, LLC

8. Conduct a public hearing on a Concept Plan for the KB Homes Subdivision, three hundred eighty (380) lots on 136.92 acres more or less, and being located near the intersection of N. FM 973 and Johnson Road, Manor, TX.

Applicant: Carlson, Brigance & Doering, Inc.

Owner: KB Home Lone Star, Inc.

2. Conduct a public hearing ona Preliminary Plat for the Palomino Subdivision, one hundred eighteen (118) lots on 50.34 acres, more or less, out of the Greenbury Gates Survey No. 63, Abstract 315, and being located near the intersection of N. FM 973 and Johnson Road, Manor, TX.

Applicant: BGE, Inc.
Owner: DR Horton

10. Conduct a public hearing on a Preliminary Plat for the Shadowglen Subdivision, Phase 3, Sections 1 and 2, three hundred sixty-one (361) lots on 103.73 acres, more or less, and being located near the intersection of Gregg Manor Road and Rector Loop, Manor, TX.

Applicant: Kimley-Horn & Associates

Owner: SG Land Holdings, LLC

11. Conduct a public hearing on a Short Form Final Plat for the Duque Estates Subdivision, one (1) lot on 10.945 acres, more or less, and being located at 15001 US Hwy 290 E, Manor, TX.

Applicant: I.T. Gonzalez Engineers

Owner: Duque States, LLC

12. Conduct a public hearing on a Zoning Ordinance Amendment to amend the definitions, residential land use conditions, general development regulations for Multi-Family districts, non-residential uses in non-residential and mixed-use zoning districts; non-residential and mixed-use land use conditions, non-residential and mixed-use development standards, Single Family Attached and Multi-Family and mixed-use architectural standards, and nonconforming structures.

CONSENT AGENDA

All of the following items on the Consent Agenda are considered to be self-explanatory by the Planning and Zoning Commission and will be enacted with one motion. There will be no separate discussion of these items unless requested by the Chairperson or a Commission Member; in which event, the item will be removed from the consent agenda and considered separately.

13. Consideration, discussion, and possible action to approve the minutes of March 9, 2022, P&Z Commission Regular Meeting.

REGULAR AGENDA

14. Consideration, discussion, and possible action on a Rezoning Application for 0.198 acres, more or less, Lot 5 and West ½ of Lot 4, Block 9, A.E. Lane Addition, and being located at 109 West Lane Avenue, Manor, TX from Single Family Suburban (SF-1) to Neighborhood Business (NB).

Applicant: Wenkai Chen Owner: Wenkai Chen

15. Consideration, discussion, and possible action on a Rezoning Application for 10.945 acres, more or less, out of the AC Caldwell Survey No. 52, Abstract No. 154, and being located at 15001 US Hwy 290 E, Manor, TX from Agricultural (A) to Medium Commercial (C-2).

Applicant: Duque States, LLC Owner: Duque States, LLC

16. Consideration, discussion, and possible action on a Rezoning Application for 6.533 acres, more or less, Town of Manor, Block 15, Lots 6-10, Block 17, Lots 1-10, Block 18, Lots 1-10, Block 19, Lots 1-10, Block 20, Lots 1-5, Block 74, Lots 1-5, and 0.397 acres out of the James Manor Survey No. 40, Abstract 546, and being located near the intersection of N. LaGrange Street and East Lane Avenue, Manor, TX from Manufactured Home (MH-1), Light Commercial (C-1), and Single Family Suburban (SF-1) to Townhome (TH).

Applicant: BGE, Inc.

Owner: Lane Ave Development, LLC

17. Consideration, discussion, and possible action on a Rezoning Application for 86.05 acres, more or less, out of the AC Caldwell Survey No. 52, Abstract 154, and being located at 13301 US Hwy 290 E, Manor, TX from Single Family Suburban (SF-1) to Medium Commercial (C-2), Multi-Family 25 (MF-2), and Townhome (TH).

Applicant: SEC Planning, LLC

Owner: Manor 290 OZ Real Estate, LP

18. Consideration, discussion, and possible action on a Rezoning Application for 13.224 acres, more or less, out of the James Manor Survey No. 40, Abstract No. 546, and being located near the intersection of East Parsons Street and Bastrop Street, Manor, TX from Light Commercial (C-1) to Multi-Family 25 (MF-2).

Applicant: Metcalfe, Wolff, Stuart & Williams, LLP

Owner: Dwyer Realty Companies

19. Consideration, discussion, and possible action a Specific Use Permit Application for 3.40 acres, more or less, and being located at 13801 N. FM 973, Manor, TX to permit a Gas Station Use.

Applicant: JAB Engineering, LLC

Owner: Platinum 973, LLC

20. Consideration, discussion, and possible action on a Concept Plan for the KB Homes Subdivision, three hundred eighty (380) lots on 136.92 acres more or less, and being located near the intersection of N. FM 973 and Johnson Road, Manor, TX.

Applicant: Carlson, Brigance & Doering, Inc.

Owner: KB Home Lone Star, Inc.

21. Consideration, discussion, and possible action on a Preliminary Plat for the Palomino Subdivision, one hundred eighteen (118) lots on 50.34 acres, more or less, out of the Greenbury Gates Survey No. 63, Abstract 315, and being located near the intersection of N. FM 973 and Johnson Road, Manor, TX.

Applicant: BGE, Inc.

Owner: DR Horton

22. Consideration, discussion, and possible action on a Preliminary Plat for the Shadowglen Subdivision, Phase 3, Sections 1 and 2, three hundred sixty one (361) lots on 103.73 acres, more or less, and being located near the intersection of Gregg Manor Road and Rector Loop, Manor, TX.

Applicant: Kimley-Horn & Associates

Owner: SG Land Holdings, LLC

23. Consideration, discussion, and possible action on a Short Form Final Plat for the Duque Estates Subdivision, one (1) lot on 10.945 acres, more or less, and being located at 15001 US Hwy 290 E, Manor, TX.

Applicant: I.T. Gonzalez Engineers

Owner: Duque States, LLC

24. Consideration, discussion, and possible action on a Final Plat for Manor Heights Phase 3, Section 1, being one hundred fifty (150) lots and being located near the intersection of US Hwy 290 E and Old Kimbro Road, Manor, TX.

Applicant: Kimley-Horn & Associates

Owner: Forestar (USA) Real Estate Group, Inc.

25. Consideration, discussion, and possible action on a Zoning Ordinance Amendment to amend the definitions, residential land use conditions, general development regulations for Multi-Family districts, non-residential uses in non-residential and mixed-use zoning districts; non-residential and mixed-use land use conditions, non-residential and mixed-use development standards, Single Family Attached and Multi-Family and mixed-use architectural standards, and nonconforming structures.

EXECUTIVE SESSION

The Planning and Zoning Commission will now Convene into executive session pursuant to the provisions of Chapter 551 Texas Government Code, in accordance with the authority contained in:

- Section 551.087, Texas Government Code, Texas Disciplinary Rules of Professional Conduct to deliberate Economic Development Negotiations regarding real property located at the intersection of FM 973 and US Hwy 290 East.

OPEN SESSION

The Planning and Zoning Commission will now reconvene into Open Session pursuant to the provisions of Chapter 551 Texas Government Code and take action, if any, on item(s) discussed during Closed Executive Session.

REGULAR AGENDA

26. Consideration, discussion, and possible action on a Rezoning Application for 26.30 acres, more or less, out of the Greenbury Gates Survey No. 63 and James Manor Survey No. 40, and being located near the intersection of N. FM 973 and Shadowglen Trace, Manor, TX from Medium Commercial (C-2) to Multi-Family 25 (MF-2). Applicant: Metcalfe, Wolff, Stuart & Williams, LLP

Owner: Edward Butler

ADJOURNMENT

In addition to any executive session already listed above, the Planning & Zoning Commission reserves the right to adjourn into executive session at any time during the course of this meeting to discuss any of the matters listed above, as authorized by Texas Government Code Section §551.071 (Consultation with Attorney), §551.072 (Deliberations regarding Real Property), §551.073 (Deliberations regarding Gifts and Donations), §551.074 (Personnel Matters), §551.076 (Deliberations regarding Security Devices) and §551.087 (Deliberations regarding Economic Development Negotiations).

CONFLICT OF INTEREST

In accordance with Section 12.04 (Conflict of Interest) of the City Charter, "No elected or appointed officer or employee of the city shall participate in the deliberation or decision on any issue, subject or matter before the council or any board or commission, if the officer or employee has a personal financial or property interest, direct or indirect, in the issue, subject or matter that is different from that of the public at large. An interest arising from job duties, compensation or benefits payable by the city shall not constitute a personal financial interest."

Further, in accordance with Chapter 171, Texas Local Government Code (Chapter 171), no Planning & Zoning Commission member and no City officer may vote or participate in discussion of a matter involving a business entity or real property in which the Planning & Zoning Commission member or City officer has a substantial interest (as defined by Chapter 171) and action on the matter will have a special economic effect on the business entity or real property that is distinguishable from the effect on the general public. An affidavit disclosing the conflict of interest must be filled out and filed with the City Secretary before the matter is discussed.

POSTING CERTIFICATION

I, the undersigned authority do hereby certify that this Notice of Meeting was posted on the bulletin board, at the City Hall of the City of Manor, Texas, a place convenient and readily accessible to the general public at all times and said Notice was posted on the following date and time: Friday, April 8, 2022, by 5:00 PM and remained so posted continuously for at least 72 hours preceding the scheduled time of said meeting.

/s/ Lluvia T. Almaraz, TRMC City Secretary for the City of Manor, Texas

NOTICE OF ASSISTANCE AT PUBLIC MEETINGS:

The City of Manor is committed to compliance with the Americans with Disabilities Act. Manor City Hall and the Council Chambers are wheelchair accessible and accessible parking spaces are available. Requests for accommodations or interpretive services must be made 48 hours prior to this meeting. Please contact the City Secretary at 512.272.5555 or e-mail lalmaraz@cityofmanor.org.



AGENDA ITEM SUMMARY FORM

PROPOSED MEETING DATE: April 13, 2022

PREPARED BY: Scott Dunlop, Interim City Manager

DEPARTMENT: Administration

AGENDA ITEM DESCRIPTION:

Conduct a public hearing on a Rezoning Application for 0.198 acres, more or less, Lot 5 and West ½ of Lot 4, Block 9, A.E. Lane Addition, and being located at 109 West Lane Avenue, Manor, TX from Single Family Suburban (SF-1) to Neighborhood Business (NB).

Applicant: Wenkai Chen

Owner: Wenkai Chen

BACKGROUND/SUMMARY:

This property is located at the intersection of N. Caldwell St and W. Lane Ave, and it takes access from those two streets. It is located behind the Chamber of Commerce and other business on W. Murry Ave that are zoned C-1 and across W. Lane Ave from 709 N. Lexington (Bloor House) which is zoned NB. The properties to the east and west are zoned SF-1 Single Family. Typically, commercial zoning, C-1 or NB, is promoted along properties that directly access from Murray or Lexington as those are main roads and TxDOT ROW. This request would bring commercial zoning more into the residential neighborhood that directly abuts those commercial rights-of-way. Non-residential zoning requests not along Murray, Lexington, or in the downtown area have typically not been supported

LEGAL REVIEW: Not Applicable

FISCAL IMPACT: No
PRESENTATION: No
ATTACHMENTS: Yes

- Letter of Intent
- Map
- Survey
- Notice
- Labels

STAFF RECOMMENDATION:

It is the City staff's recommendation that the Planning and Zoning Commission conduct a public hearing.

PLANNING & ZONING COMMISSION: Recommend Approval Disapproval None

Letter of Intent

February 14, 2022

City of Manor **Development Services Department** Attn: Mr. Scott Dunlop, Director 105 E. Eggleston Street Manor, Texas 78653

Re: 109 W Lane, Manor TX 78653 - Rezoning

Dear Mr. Dunlop,

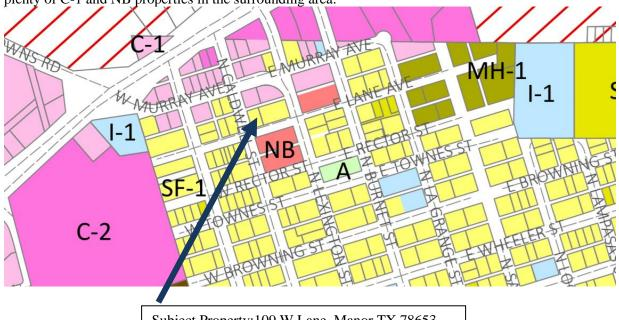
The subject property 109 W Lane, Manor TX 78653 is currently zoned as Single Family Residential (R-1). Requesting rezone the property to Neighborhood Business (NB).

Physical and Natural Features:

The subject property is currently under remodel and expected to be completed in March 2022 as R-1. The property is a one story 1525 sqft single family residential with 3 bedrooms, 1 ADA accessible bathroom and three car parking spaces facing W Lane Ave. The lot size is 8625 sqft and locates at the intersection of W Lane Ave and N Caldwell St.

Surrounding Properties:

The property is immediately adjacent with a C-1 property on north and a NB property on south. There are plenty of C-1 and NB properties in the surrounding area.



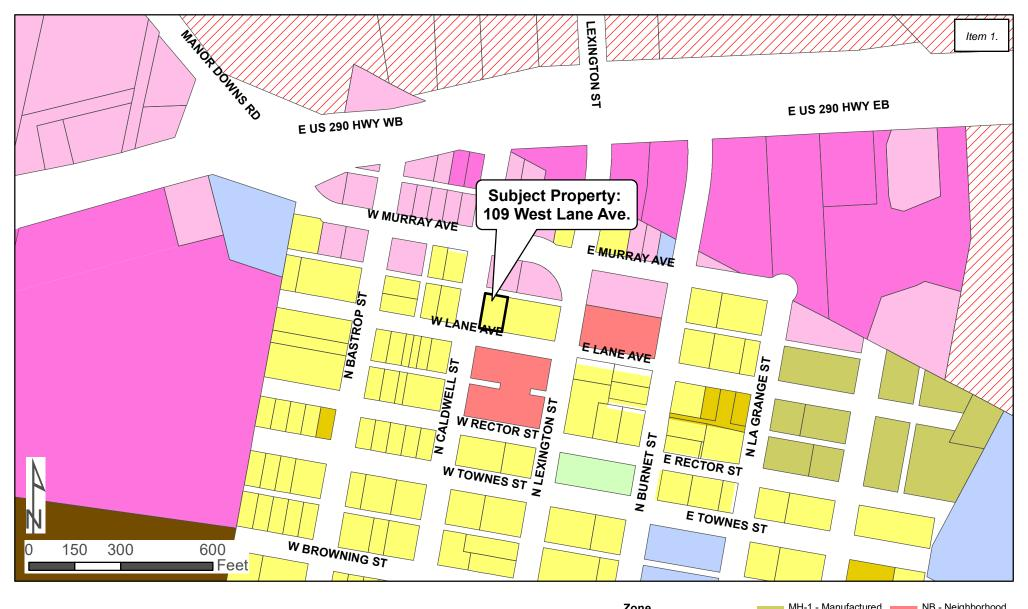
Subject Property: 109 W Lane, Manor TX 78653

Proposed zoning:

We are requesting rezone the property to NB in support the growth of Manor TX.

Respectfully,


Wenkai Chen Owner of the property





Current: Single Family Suburban (SF-1)

Proposed: Neighborhood Business (NB)



MF-2 - Multi-Family

Commercial C-3 - Heavy Commercial

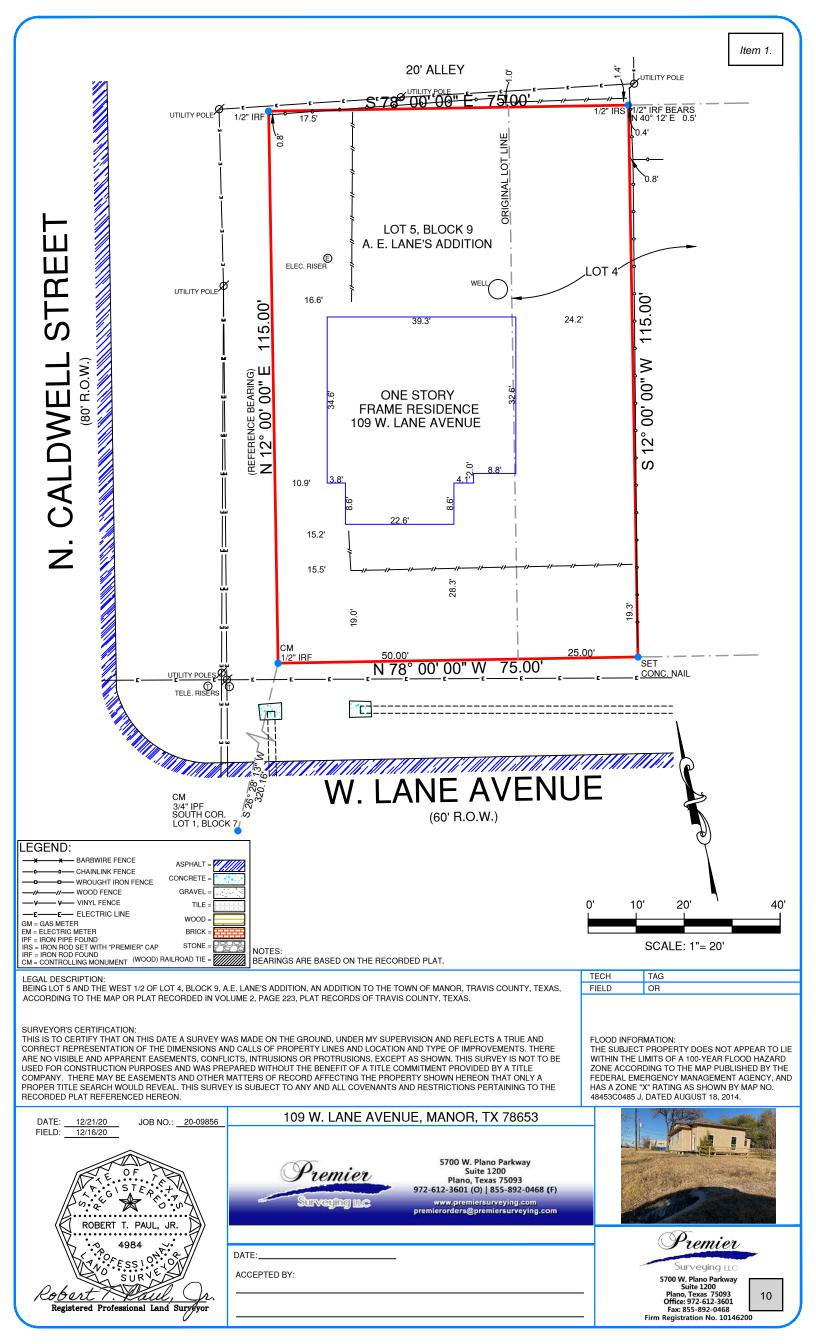
NB - Neighborhood Business DB - Downtown

IN-1 - Light Industrial IN-2 - Heavy

Industrial PUD - Planned Unit

Development ETJ

9





March 31, 2022

City of Manor Development Services

Notification for a Rezoning Application

Case Number: 2022-P-1414-ZO Case Manager: Scott Dunlop

Contact: sdunlop@cityofmanor.org - 512-215-8262

The City of Manor Planning and Zoning Commission and City Council will be conducting regularly scheduled meetings for the purpose of considering and acting upon on a Rezoning Application for 0.198 acres, more or less, and being located at 109 West Lane Avenue, Manor, TX. The request will be posted on the agenda as follows:

Public Hearing: Conduct a public hearing on a Rezoning Application for 0.198 acres, more or less, Lot 5 and West ½ of Lot 4, Block 9, A.E. Lane Addition, and being located at 109 West Lane Avenue, Manor, TX from Single Family Suburban (SF-1) to Neighborhood Business (NB).

Applicant: Wenkai Chen Owner: Wenkai Chen

The Planning and Zoning Commission will meet at 6:30PM on April 13, 2022 at 105 East Eggleston Street in the City Hall Council Chambers.

The City Council will meet at 7:00PM on April 20, 2022 at 105 East Eggleston Street in the City Hall Council Chambers.

You are being notified because you own property within 300 feet of the property for which this Rezoning Application has been filed. Comments may also be addressed to the email address or phone number above. Any communications received will be made available to the Commissioners and Council Members during the discussion of this item.

Item 1.

ELIZONDO ROLANDO 54 REGINA DR TAYLOR , TX 76574-5222

SALMELA PATRICIA 101 W MURRAY ST MANOR , TX 78653-4141

WILLIAMS EARLENE 809 CALDWELL ST MANOR , TX 78653-3318

LUNA BENITA GONZALEZ 802 N BASTROP ST MANOR , TX 78653-5430

709 LEXINGTON LLC 3571 FAR WEST BLVD #244 AUSTIN, TX 78731-3064

SHAW HUGHIE L & RUBY L 703 CALDWELL ST MANOR, TX 78653-3356 NASH HIAWATH JR & RUBY M 900 CALDWELL ST MANOR , TX 78653-3317

JUAREZ MARIO 3401 BRATTON RIDGE CROSSING AUSTIN, TX 78728-3677

> GARCIA EDWARD PO BOX 452 MANOR , TX 78653-0452

SEPECO PO BOX 170309 AUSTIN , TX 78717-0019

LANE & RECTOR STREET
PARTNERSHIP
PO BOX 170309
AUSTIN, TX 78717-0019

JONSE JOHN A & MAR DBA JONSE INSURANCE AGENCY 14311 BOIS D ARC LN MANOR, TX 78653-3811

BRYANT-WILLIAMS EVELYN MARIE &
JAMES W WILLIAMS
PO BOX 12
MANOR, TX 78653-0012

GOSEY BOBBY AND SHELDON LIVING
TRUST
7300 GILBERT RD
MANOR, TX 78653-5083

TREJO GERARDO &
JENNIFER I BARAHONA DE TREJO
801 CALDWELL ST
MANOR, TX 78653-3318

JACKSON BONNIE & VSYNTHIA %LENA MCCOY PO BOX 985 MANOR, TX 78653-0985



AGENDA ITEM SUMMARY FORM

PROPOSED MEETING DATE: April 13, 2022

PREPARED BY: Scott Dunlop, Interim City Manager

DEPARTMENT: Administration

AGENDA ITEM DESCRIPTION:

Conduct a public hearing on a Rezoning Application for 10.945 acres, more or less, out of the AC Caldwell Survey No. 52, Abstract No. 154, and being located at 15001 US Hwy 290 E, Manor, TX from Agricultural (A) to Medium Commercial (C-2).

Applicant: Duque States, LLC

Owner: Duque States, LLC BACKGROUND/SUMMARY:

This property was annexed in 2017 and received the default zoning of Agricultural (A) when the annexation was approved. The owner is requesting C-2 Medium Commercial which most of the commercial property along US 290 are zoned.

LEGAL REVIEW: Not Applicable

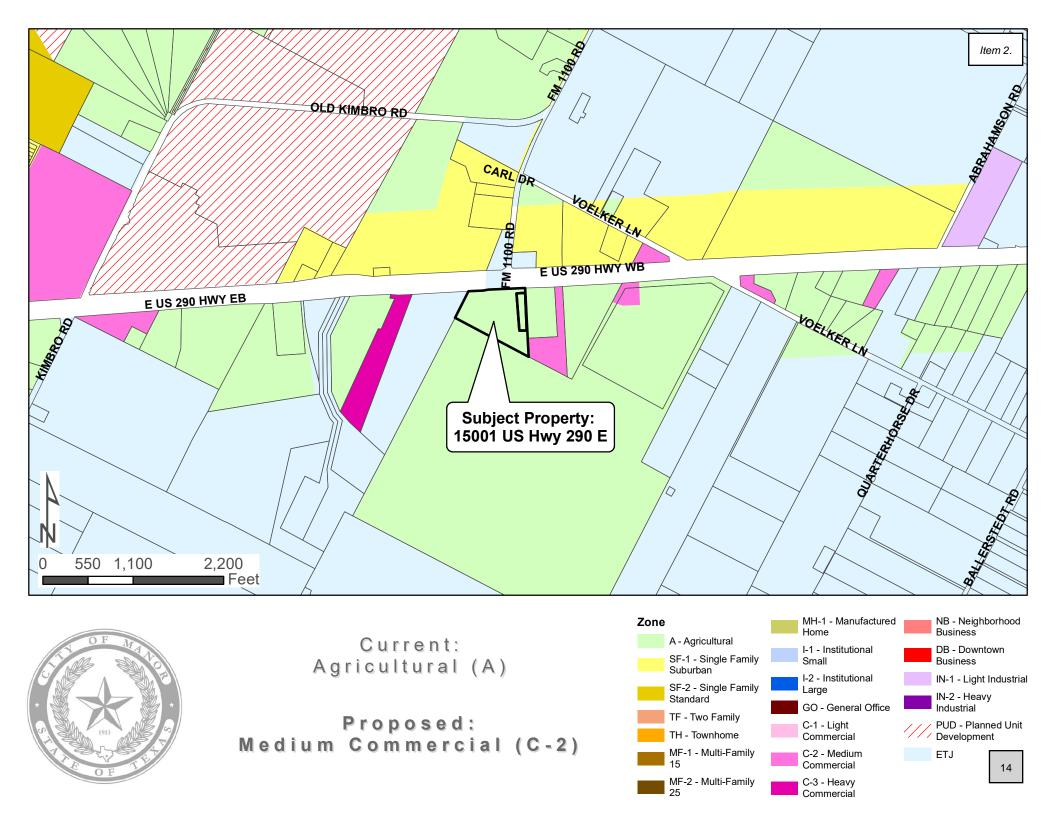
FISCAL IMPACT: No PRESENTATION: No ATTACHMENTS: Yes

- Map
- Notice
- Labels

STAFF RECOMMENDATION:

It is the City staff's recommendation that the Planning and Zoning Commission conduct a public hearing.

PLANNING & ZONING COMMISSION: Recommend Approval Disapproval None





March 31, 2022

City of Manor Development Services

Notification for a Rezoning Application

Case Number: 2022-P-1415-ZO Case Manager: Scott Dunlop

Contact: sdunlop@cityofmanor.org - 512-215-8262

The City of Manor Planning and Zoning Commission and City Council will be conducting regularly scheduled meetings for the purpose of considering and acting upon on a Rezoning Application for 10.945 acres, more or less, and being located at 15001 US Hwy 290 E, Manor, TX. The request will be posted on the agenda as follows:

<u>Public Hearing</u>: Conduct a public hearing on a Rezoning Application for 10.945 acres, more or less, out of the AC Caldwell Survey No. 52, Abstract No. 154, and being located at 15001 US Hwy 290 E, Manor, TX from Agricultural (A) to Medium Commercial (C-2).

Applicant: Duque States, LLC Owner: Duque States, LLC

The Planning and Zoning Commission will meet at 6:30PM on April 13, 2022 at 105 East Eggleston Street in the City Hall Council Chambers.

The City Council will meet at 7:00PM on April 20, 2022 at 105 East Eggleston Street in the City Hall Council Chambers.

You are being notified because you own property within 300 feet of the property for which this Rezoning Application has been filed. Comments may also be addressed to the email address or phone number above. Any communications received will be made available to the Commissioners and Council Members during the discussion of this item.

Item 2.

MB & MS Enterprises Inc PO Box 82653 Austin TX 78708-2653

JKR Realty Partners LLC 11215 S IH 35 Ste 120 Austin TX 78747-1864

Herbert Guy Purtle 13105 FM 1100 Manor TX 78653-4528 Krantz Properties LLC % Krantz Enterprises 14807 US Highway 290 E Manor TX 78653-4513

DINH Chau & ANH Kim Pham 1201 Porterfield Dr Austin TX 78753-1617

> Terry Lee Schultz 15201 Voelker Ln Manor TX 78653-4521

Centex Materials LLC 3019 Alvin Devane Blvd Ste 100 Austin TX 78741-7419

> Ynacio & Rosa Tabarez 1221 Meadgreen Dr Austin TX 78758-4712



AGENDA ITEM SUMMARY FORM

PROPOSED MEETING DATE: April 13, 2022

PREPARED BY: Scott Dunlop, Interim City Manager

DEPARTMENT: Administration

AGENDA ITEM DESCRIPTION:

Conduct a public hearing on a Rezoning Application for 6.533 acres, more or less, Town of Manor, Block 15, Lots 6-10, Block 17, Lots 1-10, Block 18, Lots 1-10, Block 19, Lots 1-10, Block 20, Lots 1-5, Block 74, Lots 1-5, and 0.397 acres out of the James Manor Survey No. 40, Abstract 546, and being located near the intersection of N. LaGrange Street and East Lane Avenue, Manor, TX from Manufactured Home (MH-1), Light Commercial (C-1), and Single Family Suburban (SF-1) to Townhome (TH).

Applicant: BGE, Inc.

Owner: Lane Ave Development, LLC

BACKGROUND/SUMMARY:

These lots total up to about 6.5 acres and are mostly zoned MH-1 Manufactured Home with 1 block of C-1 Light Commercial and 1 block of SF-1 Single Family. Half the area does not have streets constructed within the ROW areas so those lots never had developed properties. The N. San Marcos ROW extends N-S through the property but there is no roadway constructed there currently, so the access to these lots would be from East Lane Ave and East Rector Street. There is a request before the City Council to purchase the ROW within the development area to make 1 contiguous tract to develop. Presently they are proposing 70 – 80 townhome units.

LEGAL REVIEW: Not Applicable

FISCAL IMPACT: No PRESENTATION: No ATTACHMENTS: Yes

- Letter of Intent
- Map
- Survey
- Notice
- Labels

STAFF RECOMMENDATION:

It is the City staff's recommendation that the Planning and Zoning Commission conduct a public hearing.

PLANNING & ZONING COMMISSION: Recommend Approval Disapproval None



February 24, 2022

City of Manor – Development Services Rezoning 105 E. Eggleston Street Manor, Texas 78653

Re: Rezoning Letter of Intent

6.533 ac Manor Townhome Tracts

East of the intersection of North La Grange and E. Lane Avenue, Manor, Texas

This letter of intent has been prepared on behalf of Mr. David Pikoff as a part of the Rezoning efforts for the Manor Townhome Tracts in Manor, Texas. The properties are comprised of total three tracts, totaling 6.533 acres and are currently zoned:

Single Family Suburban (SF-1), Light commercial (C-1), and Manufactured Home (MH-1)

Please see attached exhibits for current zoning designations and Boundary survey.

As a part of the proposed development, the Tracts will need to be rezoned to Townhome (TH) with maximum allowed 12 units/acre. This development is located within "Old Manor" and would promote the growth of Manor and revitalization of a currently under-utilized section of an existing neighborhood. The project will provide a desirable location due to its proximity to the Manor Senior High School north of US Hwy 290, the Manor Excel High School south of the development and ease of access onto US Hwy 290. The proposed development will include the completion of roadway infrastructure within existing street right-of-way. The project will be developed in accordance with the City of Manor Code of Ordinances such that there are minimal impacts to the surrounding tracts.

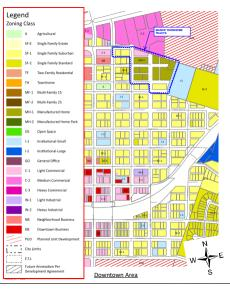
Should you have any further inquiries about the intent of the development or impacts on the surrounding community, please feel free to contact me at (210)-581-3600 and mjphillips@bgeinc.com.

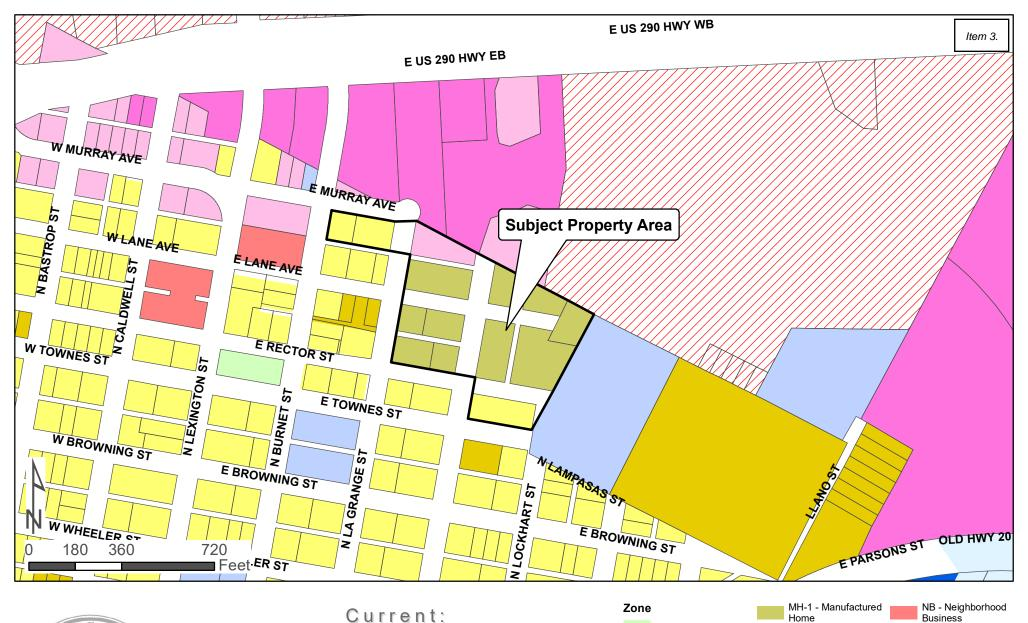
Sincerely,

Mary Jane Phillips, P.E.

BGE, Inc.

TBPE Firm #F-1046

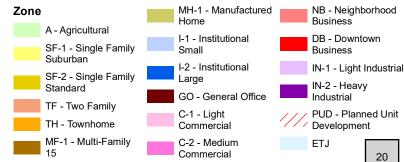






Single Family Suburban (SF-1) Light Commercial (C-1) Manufactured Home (MH-1)

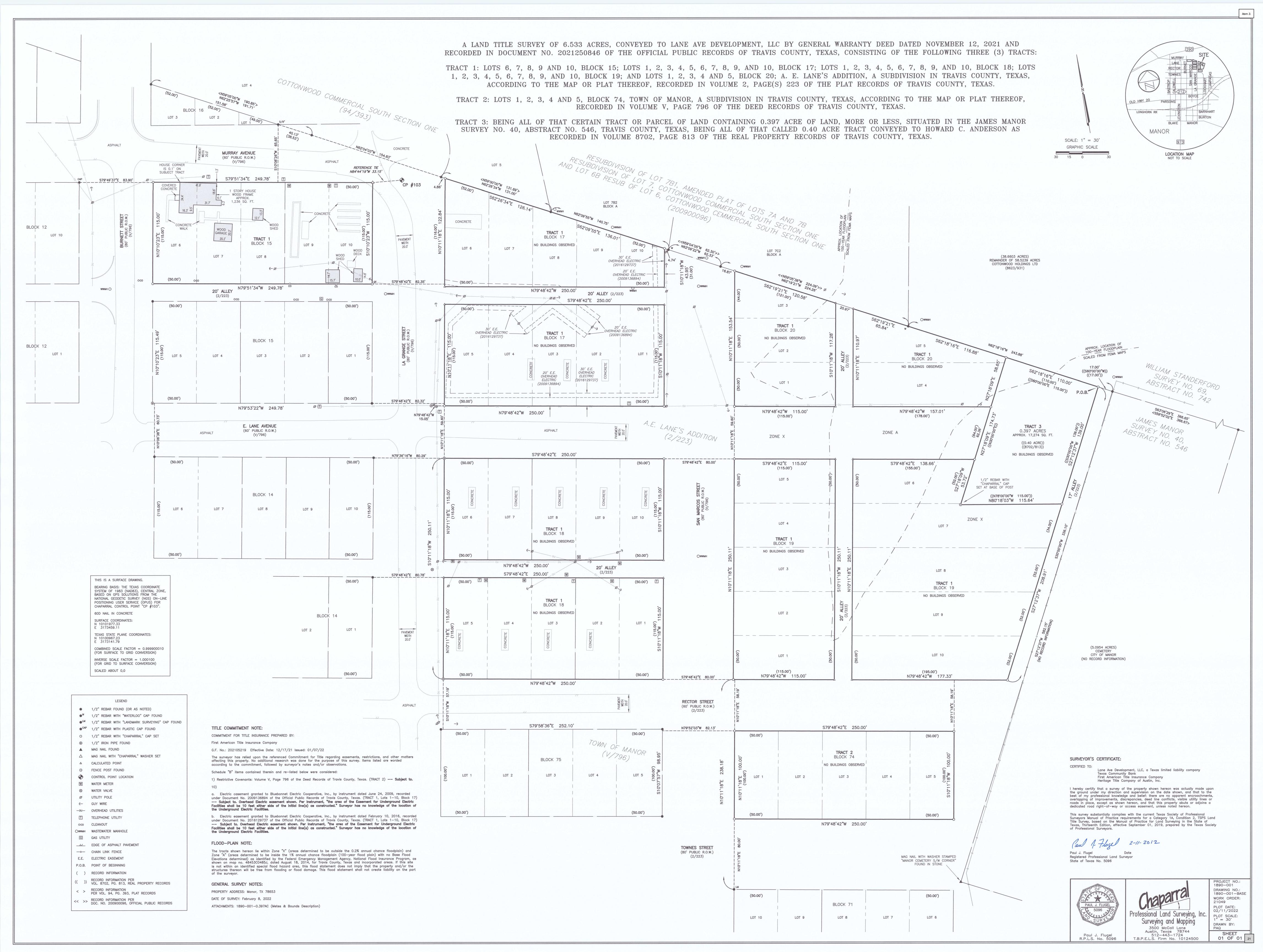
Proposed: Townhome (TH)



C-3 - Heavy

Commercial

MF-2 - Multi-Family





March 31, 2022

City of Manor Development Services

Notification for a Rezoning Application

Case Number: 2022-P-1416-ZO Case Manager: Scott Dunlop

Contact: sdunlop@cityofmanor.org - 512-215-8262

The City of Manor Planning and Zoning Commission and City Council will be conducting regularly scheduled meetings for the purpose of considering and acting upon on a Rezoning Application for 6.533 acres, more or less, and being located near the intersection of N. LaGrange Street and East Lane Avenue, Manor, TX. The request will be posted on the agenda as follows:

<u>Public Hearing</u>: Conduct a public hearing on a Rezoning Application for 6.533 acres, more or less, Town of Manor, Block 15, Lots 6-10, Block 17, Lots 1-10, Block 18, Lots 1-10, Block 19, Lots 1-10, Block 20, Lots 1-5, Block 74, Lots 1-5, and 0.397 acres out of the James Manor Survey No. 40, Abstract 546, and being located near the intersection of N. LaGrange Street and East Lane Avenue, Manor, TX from Manufactured Home (MH-1), Light Commercial (C-1), and Single Family Suburban (SF-1) to Townhome (TH).

Applicant: BGE, Inc.

Owner: Lane Ave Development, LLC

The Planning and Zoning Commission will meet at 6:30PM on April 13, 2022 at 105 East Eggleston Street in the City Hall Council Chambers.

The City Council will meet at 7:00PM on April 20, 2022 at 105 East Eggleston Street in the City Hall Council Chambers.

You are being notified because you own property within 300 feet of the property for which this Rezoning Application has been filed. Comments may also be addressed to the email address or phone number above. Any communications received will be made available to the Commissioners and Council Members during the discussion of this item.

		nem s.
PORRAS SIMON U JR & LILLIE	PORRAS MARY HELEN &	SUAREZ JOSE JR
PO BOX 406	IRENE P BELLMAN & BILL BELLMAN	501 N LOCKHART ST
MANOR, TX 78653	PO BOX 807	MANOR, TX 78653
	MANOR, TX 78653	
ARELLANO LORENZO	MONTES LUIS CARLOS PONCE &	LEAVITT LUMBER COMPANY INC
21007 VERNA ST	XOCHITL AIDHE REYES-PONCE	395 SOUTH 300 EAST
MANOR, TX 78653	305 E BROWNING ST	PO BOX 96
	MANOR, TX 78653	KAMAS, UT 84036
KREUZER CHANEL J &	BENITES MELITON LOPEZ	SUAREZ LUIS & YOLANDA M
JOEL ANDREW KREUZER	509 N LOCKHART	8604 SHOWERS DR
301 BROWNING ST	MANOR, TX 78653	ELGIN, TX 78621
MANOR, TX 78653		
BAKER RICHARD & HOLLY M	CASTILLO GEORGE A & ROSALIE	MANOR UNITED METHODIST CHURCH
PO BOX 1246	PO BOX 733	MARY NELL CARLSON
MANOR, TX 78653	MANOR, TX 78653	PO BOX J
		MANOR, TX 78653
DYE VALERIE ANN	DYE MICHAEL E	PENA ARACELI U & JUANA D JARAMILLO
PO BOX 410	1318 SHOTGUN CT	7702 MULLEN DR
MANOR, TX 78653	PFLUGERVILLE, TX 78660	AUSTIN, TX 78757
	51 0.055 50 4 NOISSO ID 0	DANIDIG WALTED D. O. LOIG V
PENA ARACELI U & SAMUEL R DIAZ &	FLORES FRANCISCO JR &	RANDIG WALTER D & LOIS K
JUANA D JARAMILLO 7702 MULLEN DR	MARILU CALDERON URESTI 9705 DALLUM DR	PO BOX 276 MANOR, TX 78653
AUSTIN, TX 78757	AUSTIN, TX 78753	IVIANOR, 1X 78033
7.0511N, 17.70757	7.031III, 17.70733	
RANDIG WALTER	DIAZ JUAN J	GONZALEZ LEOPOLDO
21154 MELBER LN #1	7017 ALBACETE LN	107 RECTOR ST
MANOR, TX 78653	ROUND ROCK, TX 78681	MANOR, TX 78653
MORENO DANIEL & RUPERTA &	DOVER OLIVER H JR & DORIS	MONDRAGON LIZETH
MIGUEL SAVALZA SOLANO 505 NORTH BURNET ST	101 E RECTOR ST	PO BOX 1185
MANOR, TX 78653	MANOR, TX 78653	MANOR, TX 78653
MANON, 1X 78033		
FONSECA JOSE LUIS	BURSE NICHOLE ELIZABETH	PORTALES MARIA E
PO BOX 1081	6431 BRIDGEWATER DR	710 BURNETT DR
MANOR, TX 78653	AUSTIN, TX 78723	MANOR, TX 78653
MALDONADO ALICIA & VALDMAR	JONES ROBERT A & BRENDA F	FORSYTHE WILLIAM & CAROLYN
707 BURNET ST	PO BOX 943	PO BOX 139
MANOR TV 70652	MANIOD TV 70652	MANOR TV 79652

MANOR, TX 78653

MANOR, TX 78653

MANOR, TX 78653

MEJIA MARTINIANO P & BLANCA E BLANCA E MEJIA PO BOX 1082 MANOR, TX 78653 TUMLINSON RANDALL C & FRANCES ANN TUMLINSON PO BOX 414 MANOR, TX 78653

WILLIAMS GARY M P O BOX 480 MANOR, TX 78653

GOSEY BOBBY AND SHELDON LIVING
TRUST
7300 GILBERT RD
MANOR, TX 78653

P O BOX 729
BASTROP, TX 78602

COTTONWOOD HOLDINGS LTD DWYER REALTY COMPANIES 9900 US HIGHWAY 290 E MANOR, TX 78653

KUSUM HOSPITALITY LLC 11301 US HWY 290 E MANOR, TX 78653 COUPLAND STATE BANK PO BOX 616 MCKINNEY, TX 75070 THOMASON ERIC & REBEKAH 109 E MURRAY AVE MANOR, TX 78653

GLASS RETHANN 17500B GLASS RD MANOR, TX 78653 SONIC DEVELOPMENT OF CENTRAL TEXAS
AUSTIN SONIC
PO BOX 17788
AUSTIN, TX 78760

MKR PROPERTIES LLC SERIES 11211 US HWY 290 5905 YORK BRIDGE CIR AUSTIN, TX 78749

MANOR VILLAGE CONDOMINIUMS LTD 7500 W SLAUGHTER LN APT 8207 AUSTIN, TX 78749



AGENDA ITEM SUMMARY FORM

PROPOSED MEETING

April 13, 2022

DATE:

PREPARED BY: Scott Dunlop, Interim City Manager

DEPARTMENT: Administration

AGENDA ITEM DESCRIPTION:

Conduct a public hearing on a Rezoning Application for 86.05 acres, more or less, out of the AC Caldwell Survey No. 52, Abstract 154, and being located at 13301 US Hwy 290 E, Manor, TX from Single Family Suburban (SF-1) to Medium Commercial (C-2), Multi-Family 25 (MF-2), and Townhome (TH).

Applicant: SEC Planning, LLC

Owner: Manor 290 OZ Real Estate, LP

BACKGROUND/SUMMARY:

The applicant is requesting to zone 32.69 acres to C-2 Medium Commercial, 20.86 acres to MF-2 Multi-family 25, and 30.74 acres to TH Townhome. The conceptual layout includes extending Carriage Hills Drive to US 290 to intersect with Bois D'Arc. 30 acres of C-2 could potentially accommodate 200,000 – 250,000 sf of commercial space, 21 acres of MF-2 could be up to 525 units, and 31 acres of TH could be up to 372 units. This plan supports the city's request for substantial commercial acreage on US 290 and higher density residential to buffer between the commercial and single family.

LEGAL REVIEW: Not Applicable

FISCAL IMPACT: No PRESENTATION: No ATTACHMENTS: Yes

- Letter of Intent
- Zoning Map
- Boundary Map
- Notice
- Labels

STAFF RECOMMENDATION:

It is the City staff's recommendation that the Planning and Zoning Commission conduct a public hearing.

PLANNING & ZONING COMMISSION: Recommend Approval Disapproval None



December 15, 2021

City of Manor Planning Department 105 E. Eggleston Street Manor, TX 78653

Re: Ginsel Tract Letter of Intent

The Ginsel tract is a 82.5 acre tract of land located within the City of Manor at the Southeast corner of the intersection of US 290 and Bois-D-Arc Rd. It is the Applicant's intent and request to rezone the entire 82.5 acres with a mix of commercial and residential offerings. Please see the included Requested Zoning Exhibit for an illustrative depiction of the requested zoning districts.

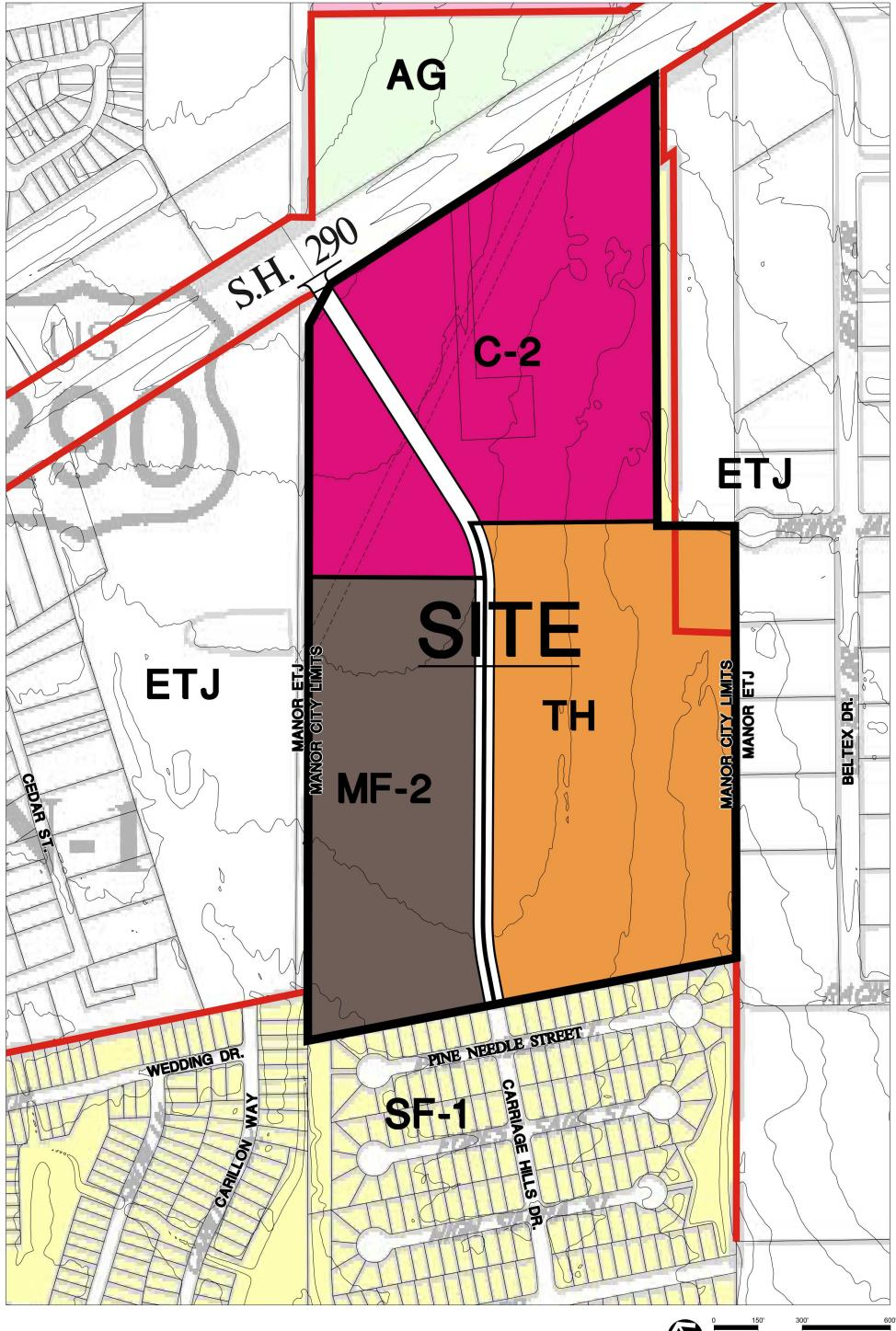
This tract is conveniently located in the eastern portion of the City with convenient access fronting U.S. Highway 290. Along with strong access from this major roadway, the property is in close proximity to planned future commercial/mixed use development to the west, while creating a transitional development to the Existing Single Family to the south. The requested rezoning request will provide employment, retail and service opportunities of a destination variety along with various housing options all with strong vehicular accessibility from U.S. 290.

Current site conditions are also favorable for the vision of a higher intensity development. The property consists of gently sloping farm lands with pockets of tree coverage and existing drainage corridors which the applicant intends to preserve to the best of their ability.

Thank you for your consideration of this zoning change request. The Applicant believes this location has the potential to help meet the housing, service, and employment goals for Manor.

Sincerely,

Gary Jueneman Sr. Project Manager



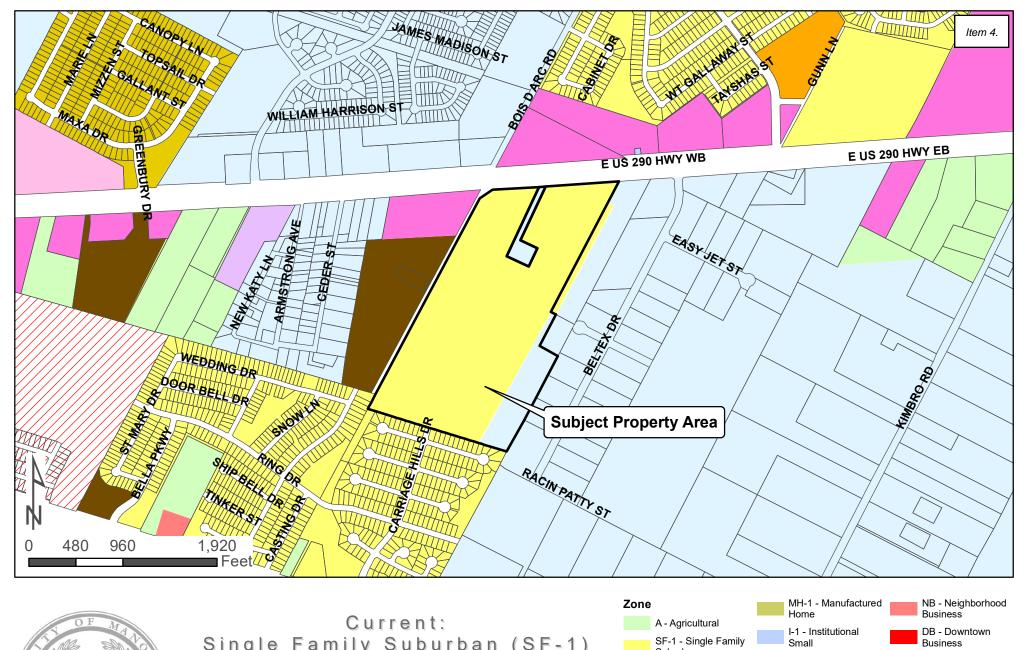


ZONING OPTION 3 GINSEL TRACT



Scale: 1" = 300'


Date: September 16, 2021 SHEET FILE: I:\210105-MAOF\Cadfiles\PLANNING\Submittals\Zoning Exhibits\Zoning Option 3.dwg





Single Family Suburban (SF-1)

Proposed: Medium Commercial (C-2) Multi-Family 25 (MF-2) Townhome (TH)





IN-1 - Light Industrial IN-2 - Heavy

Industrial PUD - Planned Unit Development

ETJ

28



March 31, 2022

City of Manor Development Services

Notification for a Rezoning Application

Case Number: 2022-P-1404-ZO Case Manager: Scott Dunlop

Contact: sdunlop@cityofmanor.org - 512-215-8262

The City of Manor Planning and Zoning Commission and City Council will be conducting regularly scheduled meetings for the purpose of considering and acting upon on a Rezoning Application for 86.05 acres, more or less, and being located at 13301 US Hwy 290 E, Manor, TX. The request will be posted on the agenda as follows:

<u>Public Hearing</u>: Conduct a public hearing on a Rezoning Application for 86.05 acres, more or less, out of the AC Caldwell Survey No. 52, Abstract 154, and being located at 13301 US Hwy 290 E, Manor, TX from Single Family Suburban (SF-1) to Medium Commercial (C-2), Multi-Family 25 (MF-2), and Townhome (TH).

Applicant: SEC Planning, LLC

Owner: Manor 290 OZ Real Estate, LP

The Planning and Zoning Commission will meet at 6:30PM on April 13, 2022 at 105 East Eggleston Street in the City Hall Council Chambers.

The City Council will meet at 7:00PM on April 20, 2022 at 105 East Eggleston Street in the City Hall Council Chambers.

You are being notified because you own property within 300 feet of the property for which this Rezoning Application has been filed. Comments may also be addressed to the email address or phone number above. Any communications received will be made available to the Commissioners and Council Members during the discussion of this item.

MONTES PABLO & ANDREA MONTES 12921 CARILLON WAY MANOR, TX 78653-5194 CASTRO JOHNNY C JR &
MARIBEL CASTRO
12925 CARILLON WAY
MANOR, TX 78653-5194

PARRY BRANDON 12929 CARILLON WAY MANOR, TX 78653-5194

AROS JOE & SUSIE 12933 CARILLON WAY MANOR , TX 78653-5194 POWELL JUSTIN LEE 12937 CARILLON WAY MANOR , TX 78653-5194 BAKER KELLY ANNE PO BOX 10933 AUSTIN , TX 78766-1933

GONZALES-VALENCIA DAVID 13005 CARILLON WAY MANOR, TX 78653-5195 VU IVY & PHINGA TA 7906 ISAAC PRYOR DR AUSTIN, TX 78749-1753 ALBARRACIN STEVEN M & ZHANNA A 13016 WEDDING DR MANOR, TX 78653-5189

UPSHUR DIONNE I & RALEIGH C 13020 WEDDING MANOR , TX 78653-5189 MANOR RV PARK LLC 460 N MAIN ST STE 304 GLEN ELLYN, IL 60137-5176



AGENDA ITEM SUMMARY FORM

PROPOSED MEETING DATE: April 13, 2022

PREPARED BY: Scott Dunlop, Interim City Manager

DEPARTMENT: Administration

AGENDA ITEM DESCRIPTION:

Conduct a public hearing on a Rezoning Application for 13.224 acres, more or less, out of the James Manor Survey No. 40, Abstract No. 546, and being located near the intersection of East Parsons Street and Bastrop Street, Manor, TX from Light Commercial (C-1) to Multi-Family 25 (MF-2).

Applicant: Metcalfe, Wolff, Stuart & Williams, LLP

Owner: Dwyer Realty Companies BACKGROUND/SUMMARY:

This property is along the currently under construction Gregg Manor and will be across that road from the Lion's Club. They are leaving a 1.6-acre tract as C-1 light commercial as well as extending Eggleston Street to connect to the new Gregg Manor Road. The property directly north is zoned MF-2, the properties west are zoned C-1 Light Commercial, and the properties along Parsons are zoned C-1 Light Commercial, Institutional, or SF-1 Single Family. Parson is considered a commercial corridor. West of the property is zoned SF-1 Single Family. The building setback for MF-2 to SF-1 is 80' and of that 25' is a bufferyard that only permits a solid wall and landscaping to provide a physical and visual buffer between the MF and SF. 9.8 acres of MF-2 can be up to 245 units.

LEGAL REVIEW: Not Applicable

FISCAL IMPACT: No PRESENTATION: No ATTACHMENTS: Yes

Letter of IntentBoundary MapNoticeLabels

Map

STAFF RECOMMENDATION:

It is the City staff's recommendation that the Planning and Zoning Commission conduct a public hearing.

PLANNING & ZONING COMMISSION: Recommend Approval Disapproval None



TALLEY WILLIAMS
Partner

twilliams@mwswtexas.com 512-404-2234

March 11, 2022

Mr. Scott Dunlop Interim City Manager 105 E Eggleston St., Manor, Texas 78653 <u>Via Online Submittal</u>

Re:

Application for Rezoning; Approximately 13.95 acres within the Las Entradas South Project located along the future Gregg Manor Extension and North of Old Highway 20 in Manor, Texas (the "Property").

Dear Mr. Dunlop:

As representatives of the owner of the above stated Property we respectfully submit the attached Zoning Application to request a change from Light Commercial (C-1) to Multi-family 25 (MF-2). The Property is located within the Las Entradas South Project located along the future Gregg Manor Extension and North of Old Highway 20 in Manor, Texas (see attached Location Map).

The Property is part of the Las Entradas South Project which is a mixed-use development that also includes commercial and residential uses as well as publicly accessible open space. The Property will provide a unique multifamily development in this high quality, pedestrian oriented development of horizontal mixed use, which is desired by the City of Manor.

Attached to this application is a Microsoft Word document with the names and addresses of property owners within 300 feet of the Property, tax certificates and metes and bounds for the Property.

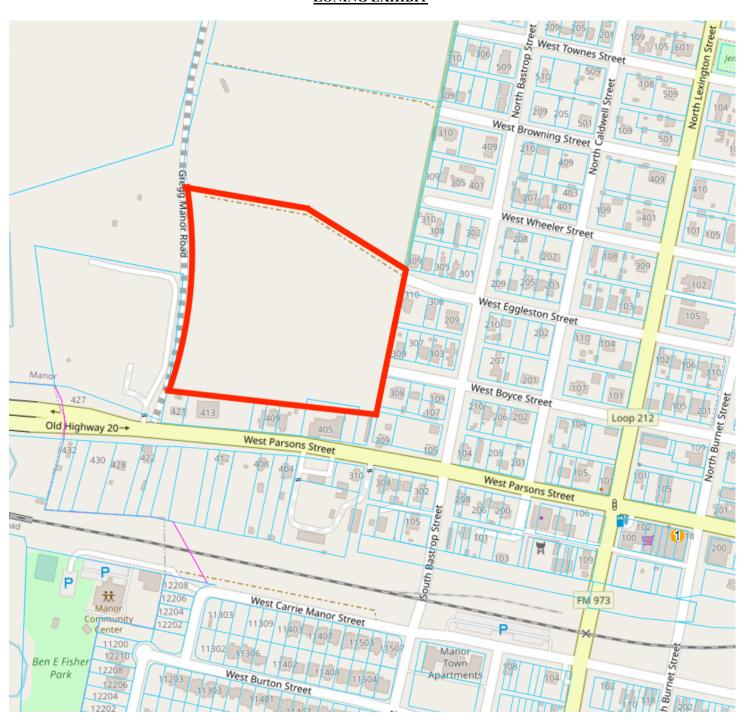
If you have any questions about the proposed Zoning Application or need additional information, please do not hesitate to contact me at your convenience. Thank you for your time and attention to this project.

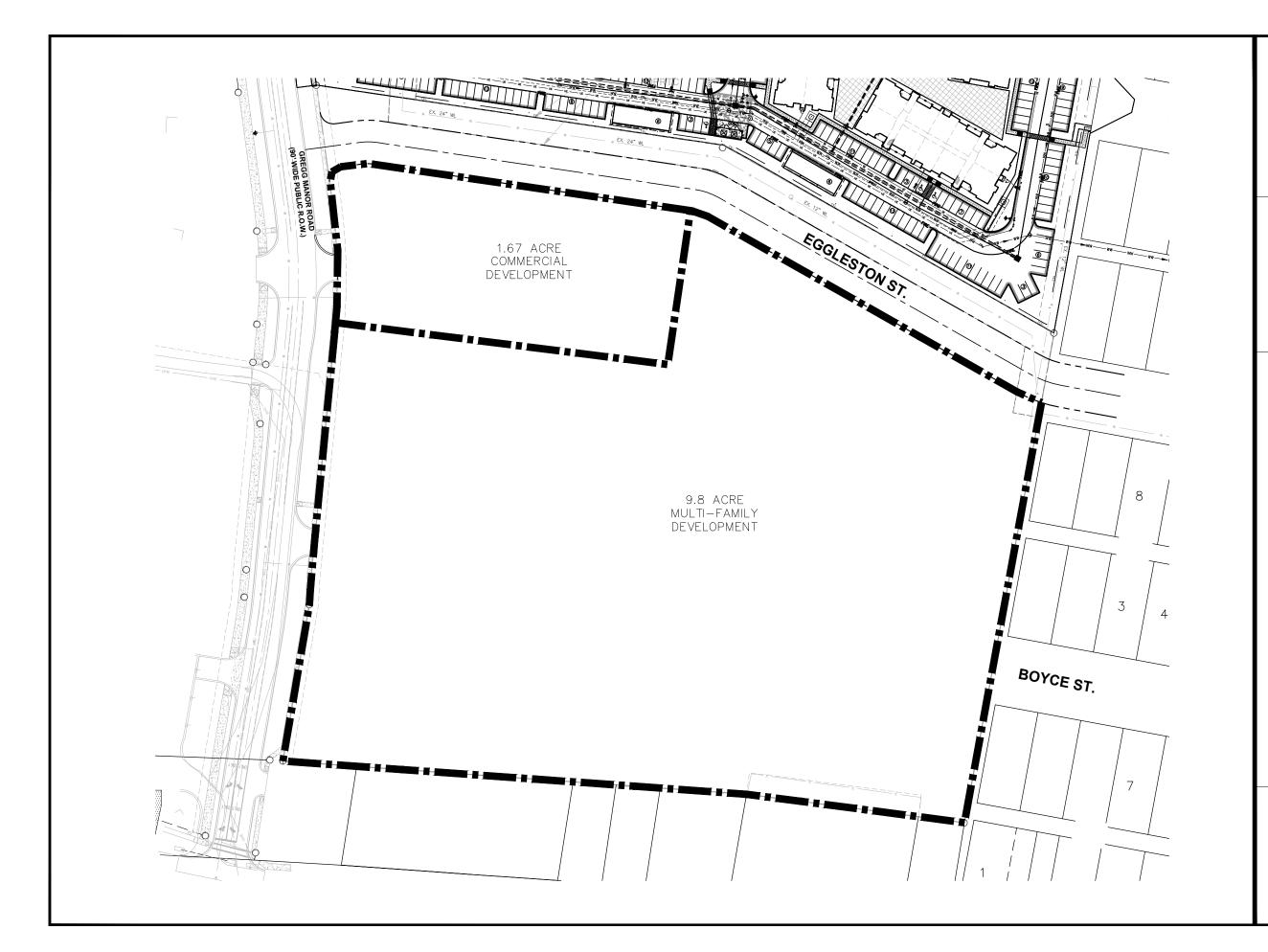
Sincerely,

Talley Williams

falley Williams

ZONING EXHIBIT



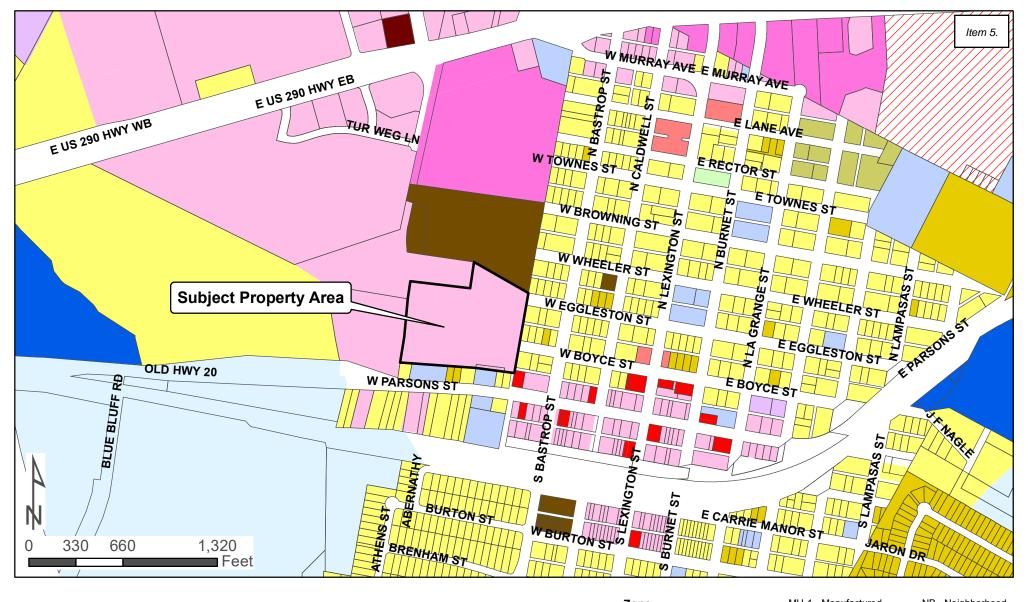


"EXHIBIT A"

MULTI-FAMILY DEVELOPEMENT MANOR, TX

DEVELOPER:
DD&B
CONSTRUCTION
17B FIRSTFIELD RD.
GAITHERSBURG,
MD 20878

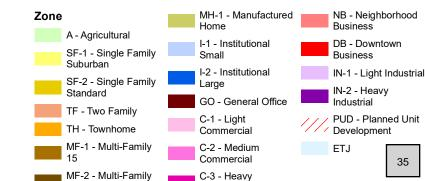
SITE PLAN





Current: Light Commercial (C-1)

Proposed: Multi-Family 25 (MF-2)



Commercial



March 31, 2022

City of Manor Development Services

Notification for a Rezoning Application

Case Number: 2022-P-1425-ZO Case Manager: Scott Dunlop

Contact: sdunlop@cityofmanor.org - 512-215-8262

The City of Manor Planning and Zoning Commission and City Council will be conducting regularly scheduled meetings for the purpose of considering and acting upon on a Rezoning Application for 13.224 acres, more or less, and being located near the intersection of East Parsons Street and Bastrop Street, Manor, TX. The request will be posted on the agenda as follows:

<u>Public Hearing</u>: Conduct a public hearing on a Rezoning Application for 13.224 acres, more or less, out of the James Manor Survey No. 40, Abstract No. 546, and being located near the intersection of East Parsons Street and Bastrop Street, Manor, TX from Light Commercial (C-1) to Multi-Family 25 (MF-2).

Applicant: Metcalfe, Wolff, Stuart & Williams, LLP

Owner: Dwyer Realty Companies

The Planning and Zoning Commission will meet at 6:30PM on April 13, 2022 at 105 East Eggleston Street in the City Hall Council Chambers.

The City Council will meet at 7:00PM on April 20, 2022 at 105 East Eggleston Street in the City Hall Council Chambers.

You are being notified because you own property within 300 feet of the property for which this Rezoning Application has been filed. Comments may also be addressed to the email address or phone number above. Any communications received will be made available to the Commissioners and Council Members during the discussion of this item.

Newsome Florence Et Al. P.O. BOX 133 Manor, TX 78653 Field Mary R Et. Al. P.O. BOX 184 Manor, TX 78653 Duvall Novella P P.O. BOX 654 Manor, TX 78653

Newsome Florence Et Al. P.O. BOX 133 Manor, TX 78653 Taylor Floyd Roy Et. Al. 7010 Blessing Austin, TX 78752 Herrera Juan Carlos & Maria D 107 N Bastrop St. Manor, TX 78653

Garcia Epifanio Delgado 5503 Hibiscus Austin, TX 78724 Cabello Pedro & Erica Cabello 209 N Bastrop St. Manor, TX 78653

Desh Jr. LLC 4419 Ramsey Ave. Austin, TX 78756

Wheeler Street Partnership P.O. BOX 170309 Austin, TX 78717 Easley Lenora P.O. BOX 734 Manor, TX 78653 Riojas Santiago & Irasema P.O. BOX 885 Manor, TX 78653

Loggins Raydell P.O. BOX 47 Manor, TX 78653 Easley Lenora 307 W Boyce St. Manor, TX 78653 Crumbley Gilbert & Essie P.O. BOX 170309 Austin, TX 78717

Bowen Bradley & Paula 18109 Whitewater Cv. Round Rock, TX 78681 Bush Kaitanya L P.O. BOX 218 Manor, TX 78653 P.O. BOX 846 Manor, TX 78653

Bowen Bradley & Paula 18109 Whitewater Cv. Round Rock, TX 78681 Guerrero Julio & Cynthia P.O. BOX 142265 Austin, TX 78714 P.O. BOX 846 Manor, TX 78653

Sepco P.O. BOX 170309 Austin, TX 78717 Bowen Bradley & Paula 18109 Whitewater Cv. Round Rock, TX 78681 Milligan Finish 3811 Liberty Square Trail Fresno, TX 77545

Sepco P.O. BOX 170309 Austin, TX 78717 Mims Michael L & Beverly R P.O. BOX 447 Manor, TX 78653 Chavez Marcos A 12555 Kimbro Rd Manor, TX 78653

AAA Fire & Safety Equipment Co. Inc. P.O. BOX 16401 Austin, TX 78761 Davis Hattie Mae P.O. BOX 229 Manor, TX 78653 Wilson Joetta 411 W Parsons St. Manor, TX 78653 Burns Memorial Temple P.O. BOX 1061 Manor, TX 78653

City of Manor 105 E. Eggleston St. Manor, TX 78653 Al Noor Muslim Community Center of Manor 900 Low Brim Cv Pflugerville, TX 78660

Li Julie P.O. BOX 203731 Austin, TX 78720 City of Manor 105 E. Eggleston St. Manor, TX 78653 Carbajol Felipe H & Isabel Ortuno P.O. BOX 214 Manor, TX 78653

Lions Club of Manor Inc. P.O. BOX 68 Manor, TX 78653 Burns Elbert R Et. Al. P.O. BOX 413 Manor, TX 78653 Jones Samuel Dell Jr & Rachel P.O. BOX 416 Manor, TX 78653

Manor Apartments LLC 4600 Triangle Ave. #6102 Austin, TX 78751 Smith Audrey B 10304 Ivy Jade Schertz, TX 78154 Miramontes Manuel Torres & J 19337 W T Gallaway St. Manor, TX 78653

Samudio Faustino P.O. BOX 28 Manor, TX 78653 Okoro Chiamo 3101 E. 12th St. Unit D-4 Austin, TX 78702 Esparza Antonio 16709 Hamilton Point Cir Manor, TX 78653

Salazar Jose Cipriano & Uganda P.O. BOX 164 Manor, TX 78653 Okoro Chiamo 3101 E. 12th St. Unit C4 Austin, TX 78702 Habbit Ambus & Purinea 432 W Parsons St. Manor, TX 78653

De Leon Carmen P P.O. BOX 81 Manor, TX 78653 Casimiro Mildred 412 W. Parsons St. Manor, TX 78653 Manor ISD P.O. BOX 359 Manor, TX 78653

Reyes Mary A & Robert H P.O. BOX 344 Manor, TX 78653 Montero Roberto 709 Busleigh Cattle Way Pflugerville, TX 78660 P.O. BOX 89 Manor, TX 78653

City of Manor 105 E. Eggleston St. Manor, TX 78653 Al Noor Muslim Community Center of Manor 900 Low Brim Cv Pflugerville, TX 78660



PROPOSED MEETING DATE: April 13, 2022

PREPARED BY: Scott Dunlop, Interim City Manager

DEPARTMENT: Administration

AGENDA ITEM DESCRIPTION:

Conduct a public hearing on a Rezoning Application for 26.30 acres, more or less, out of the Greenbury Gates Survey No. 63 and James Manor Survey No. 40, and being located near the intersection of N. FM 973 and Shadowglen Trace, Manor, TX from Medium Commercial (C-2) to Multi-Family 25 (MF-2).

Applicant: Metcalfe, Wolff, Stuart & Williams, LLP

Owner: Edward Butler BACKGROUND/SUMMARY:

This 26 acres is directly south of the 40 acres that MISD is constructing their K-8 School. South of this property remains C-2 Medium Commercial. There is a planned roadway through the commercial tract that would provide this MF-2 tract with access to US 290 as well as FM 973. 26 acres of MF-2 could be up to 650 units, but they have proposed 600 units.

LEGAL REVIEW: Not Applicable

FISCAL IMPACT: No PRESENTATION: No ATTACHMENTS: Yes

Letter of IntentLabels

MapSurvey

STAFF RECOMMENDATION:

It is the City staff's recommendation that the Planning and Zoning Commission conduct a public hearing.



TALLEY WILLIAMS
Partner

twilliams@mwswtexas.com 512-404-2234

March 11, 2022

Mr. Scott Dunlop Interim City Manager 105 E Eggleston St., Manor, Texas 78653 Via Online Submittal

Re:

Application for Rezoning; Approximately 26.30 acres (designated as Lot 1, Block A) within the Butler-Manor Project located at E. US 290 and 13100 N. FM 973 (the "Property").

Dear Mr. Dunlop:

As representatives of the owner of the above stated Property we respectfully submit the attached Zoning Application to request a change from Medium Commercial (C-2) to Multi-family 25 (MF-2). The Property is located within the Butler-Manor Project located at E. US 290 and 13100 N. FM 973 and is currently undeveloped (see attached Location Map).

The Property is part of the Butler-Manor Project which is a mixed-use development that also includes commercial and residential uses as well as publicly accessible open space. The Property will provide a unique and highly amenitized multifamily development in this high quality, pedestrian oriented development of horizontal mixed use, which is desired by the City of Manor.

Attached to this application is a Microsoft Word document with the names and addresses of property owners within 300 feet of the Property, tax certificates and metes and bounds for the Property.

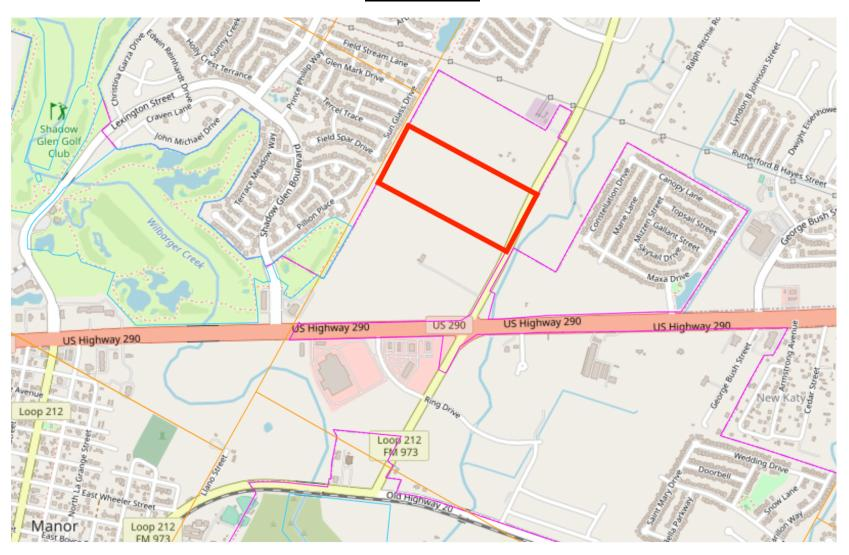
If you have any questions about the proposed Zoning Application or need additional information, please do not hesitate to contact me at your convenience. Thank you for your time and attention to this project.

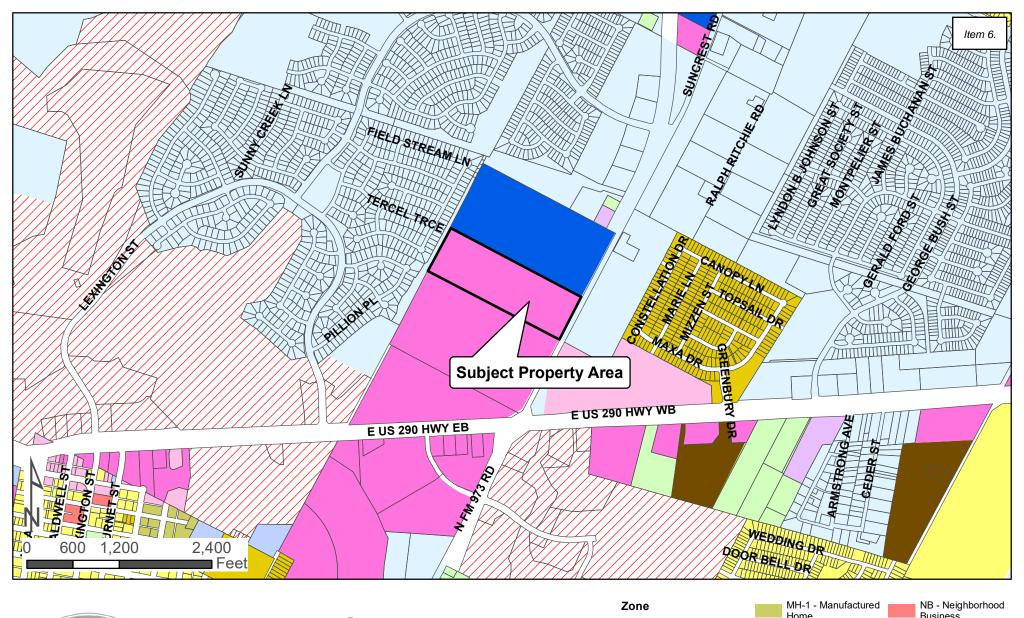
Very truly yours,

felly Williams

Talley Williams

ZONING EXHIBIT






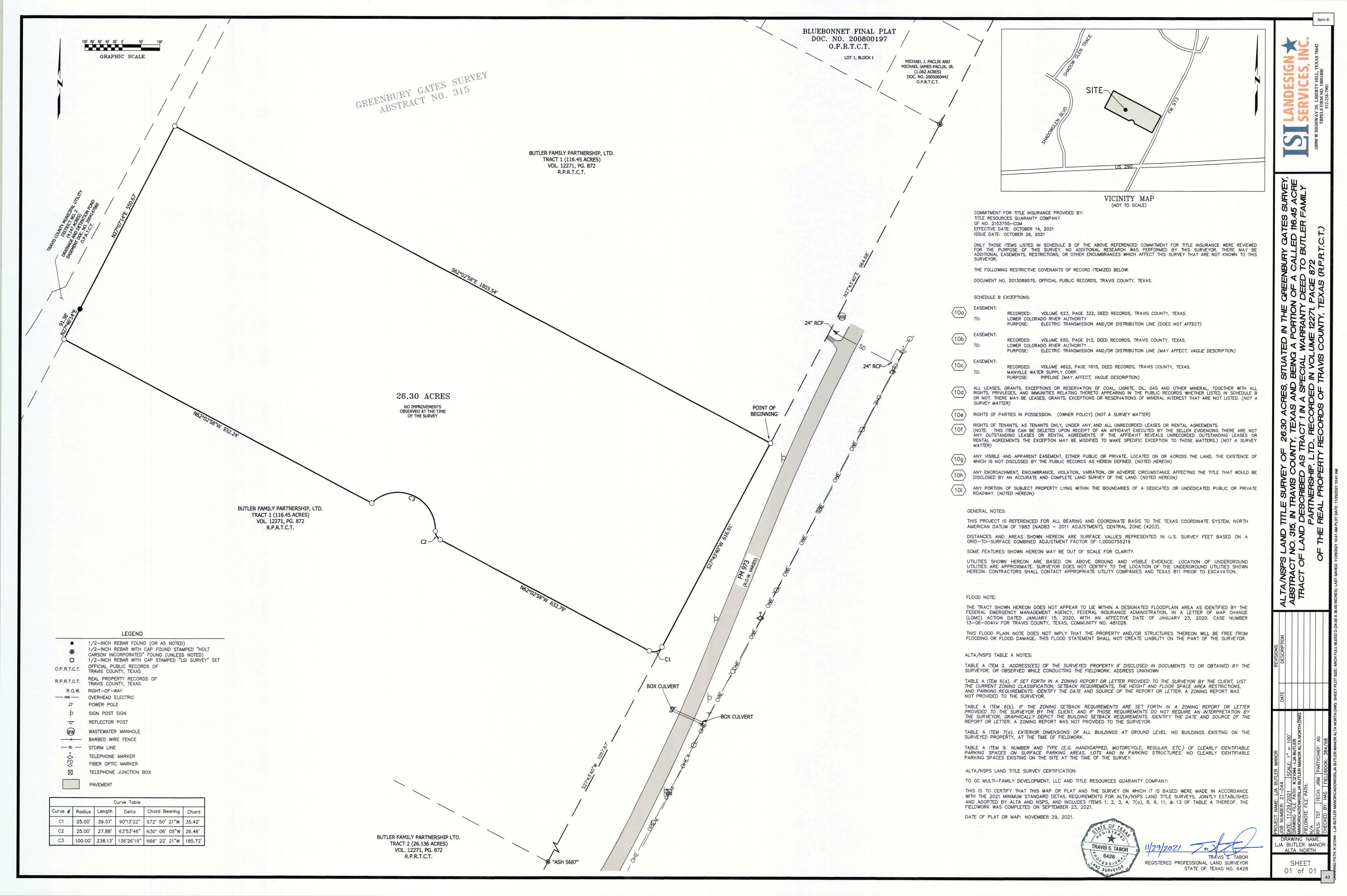


Current: Medium Commercial (C-2)

Proposed: Multi-Family 25 (MF-2)



Commercial





March 31, 2022

City of Manor Development Services

Notification for a Rezoning Application

Case Number: 2022-P-1426-ZO Case Manager: Scott Dunlop

Contact: sdunlop@cityofmanor.org - 512-215-8262

The City of Manor Planning and Zoning Commission and City Council will be conducting regularly scheduled meetings for the purpose of considering and acting upon on a Rezoning Application for 26.30 acres, more or less, and being located near the intersection of N. FM 973 and Shadowglen Trace, Manor, TX. The request will be posted on the agenda as follows:

<u>Public Hearing</u>: Conduct a public hearing on a Rezoning Application for 26.30 acres, more or less, out of the Greenbury Gates Survey No. 63 and James Manor Survey No. 40, and being located near the intersection of N. FM 973 and Shadowglen Trace, Manor, TX from Medium Commercial (C-2) to Multi-Family 25 (MF-2).

Applicant: Metcalfe, Wolff, Stuart & Williams, LLP

Owner: Edward Butler

The Planning and Zoning Commission will meet at 6:30PM on April 13, 2022 at 105 East Eggleston Street in the City Hall Council Chambers.

The City Council will meet at 7:00PM on April 20, 2022 at 105 East Eggleston Street in the City Hall Council Chambers.

You are being notified because you own property within 300 feet of the property for which this Rezoning Application has been filed. Comments may also be addressed to the email address or phone number above. Any communications received will be made available to the Commissioners and Council Members during the discussion of this item.

Wilken Walter William 11625 Sun Glass Dr. Manor, TX 78653-3885

Waldon Charles L & Aursha R 11621 Sun Glass Dr.

Manor, TX 78653-3885

Itnyre Stephen C & Sandra L 11617 Sun Glass Dr. Manor, TX 78653-3885

Spead Brent William & Shyla Anahita 11613 Sun Glass Dr. Manor, TX 78653-3885

> Holmes Charlie P.O. Box 27626 Macon, GA 31221-7626

Vandenberg Kristin L & Scott P 11605 Sun Glass Dr. Manor, TX 78653-3883

> Bell-Sexton Coretta 11601 Sun Glass Dr. Manor, TX 78653-3883

> Lewis Gladys & Jeffrey 11517 Sun Glass Dr. Manor, TX 78653-3883

Hernandez Mayra 11513 Sun Glass Dr. Manor, TX 78653

White Jennifer & Michael 11509 Sun Glass Dr. Manor, TX 78653 Ajai Akinyemi P 11505 Sun Glass Dr. Manor, TX 78653

Phillips Todd Curtis 11501 Sun Glass Dr. Manor, TX 78653

Bita Aspazia 13832 Field Spar Dr. Manor, TX 78653

Prieto Daisy & Salvador U Flores 13828 Field Spar Dr. Manor, TX 78653

> Benedetti Brett R 13824 Field Spar Dr. Manor, TX 78653

Acosta Carmen & Rodolfo 13820 Field Spar Dr. Manor, TX 78653

Curtis Sean & Summer 913 N. Inyo St. Ridgecrest, CA 93555-3000

Emamian Seyed-Amir & Priscilla 13812 Field Spar Dr. Manor, TX 78653

Wood Terrence 25551 SE 41st Ct Sammamish, WA 98029-7769

Hernandez Alejandra & Carlos 13825 Long Shadow Dr. Manor, TX 78653 Gruza Agata & Eric Michael Daley 13824 Long Shadow Dr. Manor, TX 78653

Gigl Michael William 20417 Crooked Stick Dr. Pflugerville, TX 78660-8196

Haney David L & Josie U 13825 Tercel Trce. Manor, TX 78653

Kendrick Willie & Carmen Maria 13824 Tercel Trce. Manor, TX 78653

> Forsythe Stacia Kaye 13816 Tercel Trce. Manor, TX 78653

Jones Michael & Lindsay 13821 Field Spar Dr. Manor, TX 78653

Kim Chae Kyung 13817 Field Spar Dr. Manor, TX 78653

Taylor Williams Wesley Jr. 11733 Pillion Pl. Manor, TX 78653 Hayes Maura & Terrence III Suarez Humberto Del La Garza Benjamin & Marisa 11737 Pillion Pl. 11717 Pillion Pl. 11708 Pillion Pl. Manor, TX 78653 Manor, TX 78653 Manor, TX 78653 Henry Daffney A Mullen Thomas & Amanda Timmerman Commercial Investments LP 13745 Shady Ridge Ln. 11713 Pillion Pl. 501 Vale St. Manor, TX 78653 Manor, TX 78653 Austin, TX 78746-5732 **Hunt Anthony & Victoria** Stiggers Gary L Monroe Ozie SR Family Trust 11729 Pillion Pl. P.O. BOX 254 11720 Pillion Pl. Manor, TX 78653 Manor, TX 78653-0254 Manor, TX 78653 Board of Trustees of the Manor Mcarthur Marilyn D Independent Brown George Jr 11725 Pillion Pl. P.O. BOX 9190 P.O. Box 1158 Manor, TX 78653 % Butler Family Partnership Manor, TX 78653 Austin, TX 78766-9190 Manker Michael & Lauren Ambuhl Allen C & Debra K Young 11721 Pillion Pl. 11712 Pillion Pl. Manor, TX 78653 Manor, TX 78653



PROPOSED MEETING DATE: April 13, 2022

PREPARED BY: Scott Dunlop, Interim City Manager

DEPARTMENT: Administration

AGENDA ITEM DESCRIPTION:

Conduct a public hearing on a Specific Use Permit Application for 3.40 acres, more or less, and being located at 13801 N. FM 973, Manor, TX to permit a Gas Station Use.

Applicant: JAB Engineering, LLC

Owner: Platinum 973, LLC BACKGROUND/SUMMARY:

This property was zoned C-2 Medium Commercial with the additional uses of Office, Showroom; Office, Warehouse; Product Development Services (general); and Research Services (general) on Feb. 2, 2022. In C-2 Medium Commercial Gas Stations require a Specific Use Permit. The property is directly south of the underconstruction Compass Rose Charter School. The nearest existing gas station is the Chevron at N. FM 973 and Shadowglen Trace – approximately 750' south of the subject property. There are no other Gas Stations on N. FM 973 from US 290 north to the city limits (Arnhamn Lane).

LEGAL REVIEW: Not Applicable

FISCAL IMPACT: No
PRESENTATION: No
ATTACHMENTS: Yes

Letter of intent

Map

Location Map

Plan

- Images
- Gas Station Conditions
- Notice
- Labels

STAFF RECOMMENDATION:

It is the City staff's recommendation that the Planning and Zoning Commission conduct a public hearing.

josh.baran@jabeng.com

February 14, 2021

City of Manor Planning Department 105 E. Eggleston St. Manor, Tx 78653

RE: 13801 N FM 973 RD

Special Use Permit - Letter of Intent

Letter of intent (letter stating why you want to rezone the property in question or why you are requesting a variance to the requirements of the Zoning Ordinance)

This Letter of Intent and application information are prepared by JAB Engineering, LLC. (the "applicant") under the authorization of Platinum 973, LLC (the "owner"). The following detailed information is provided accordingly:

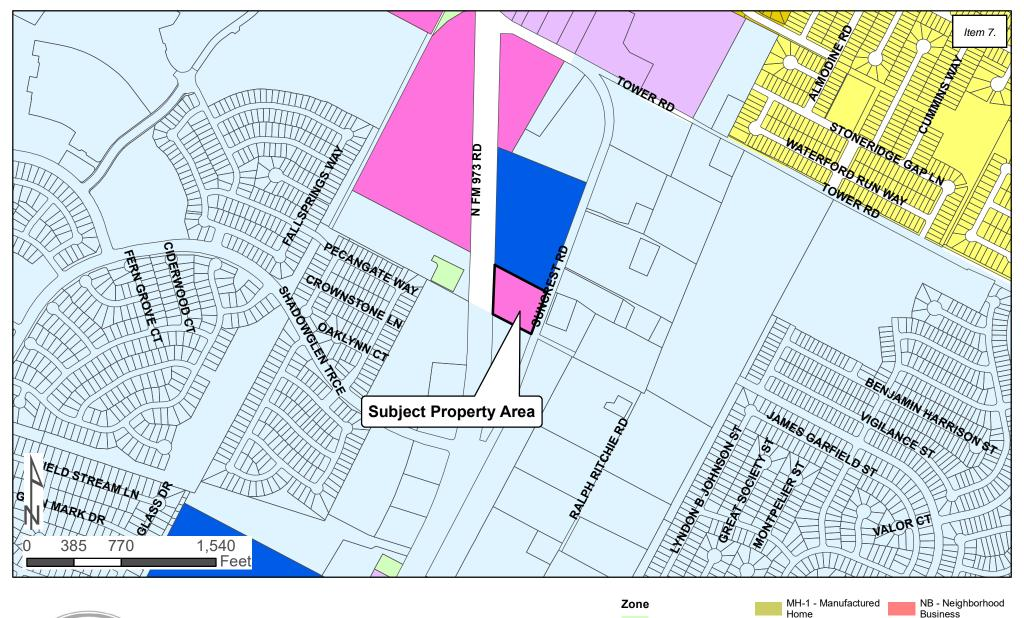
- The existing site is located in the full purpose jurisdiction with a base zoning of C-1.
- The proposed use is a mix of flex warehouse / retail uses previously approved as an exception by the city, as well as retail / fueling station.
- This property is ideally situated along FM 973 for mix of large-format commercial uses and light industrial uses and will serve as employment centers for the community and region.
- The property will have access directly to FM 973 and may take emergency or secondary access to Suncrest Road if necessary. Water and Sewer services are currently planned to be extended along the FM 973 right-of-way.
- The subject property is vacant.

Please accept this letter of intent and accompanying documents for the Rezone.

Sincerely

√oshua⁄ A. Baran, P.E.

JAB ⊈ngineering, LLC (F-14076)





Proposed Specific Use Permit: Gas Station



15

PUD - Planned Unit Development C-2 - Medium ETJ Commercial MF-2 - Multi-Family C-3 - Heavy Commercial

DB - Downtown

IN-1 - Light Industrial

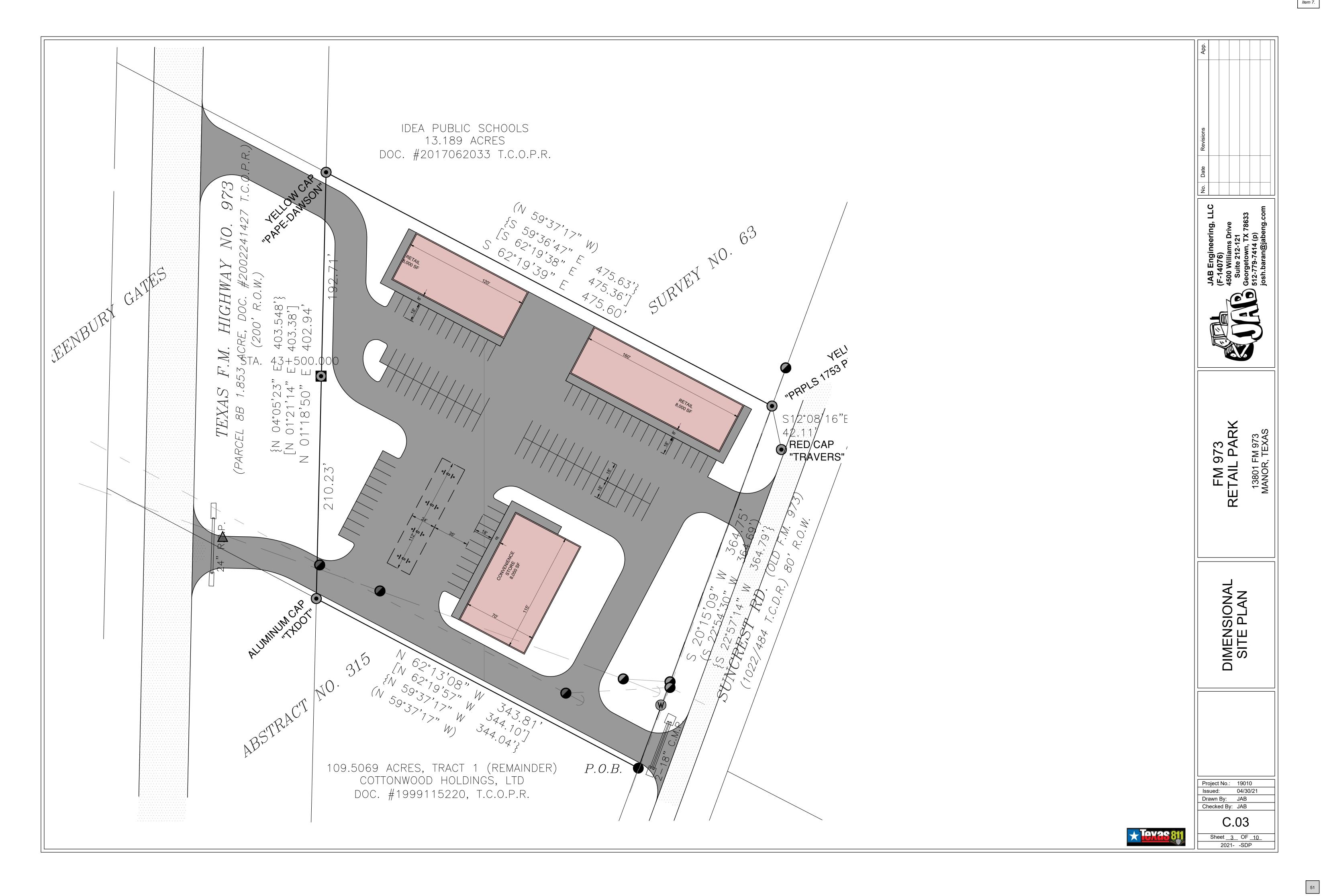
49

Business

Industrial

IN-2 - Heavy











Gas Station, Limited

- Permitted only within 200 feet of the right-of-way lines of intersecting streets, unless the use is an accessory use to a commercial development such as a grocery store or retail center with a gross floor area of 50,000 square feet or more.
- Permitted at a maximum of two corners at an intersection of two arterial streets; and a maximum of one corner of an intersection with a collector or local street.
- Automotive repair and automobile washing facilities are prohibited.
- No more than four multi-fuel dispensers (eight fuel positions) shall be permitted except where one of the following conditions is met:
 - ⁹ The property is located along and has direct access from US Highway 290 East.
- ^o The proposed gas station is an accessory use to a commercial development such as a grocery store or retail center with a gross floor area of 50,000 square feet or more.
- In no case shall a gas station be permitted more than ten multi-fuel dispensers (20 fuel positions).
- In the neighborhood business (NB) and light Commercial (C-1) districts the canopy and arrangement of multi-fuel dispensers shall be designed in a relatively square pattern as opposed to a linear distribution of the multi-fuel dispensers, as depicted below (where X = one multi-fuel dispenser = two fuel positions):

Acceptable Pump Arrangement

X X

X X

Unacceptable Pump Arrangement

 $X \quad X \quad X \quad X$

- Multi-fuel dispensers, air, vacuum, and water stations must be 100 feet from a residential district.
- Fuel positions, air, vacuum, water stations and other similar equipment is prohibited between the principal structure and the property line of a residential district and shall comply with the building setbacks in all other circumstances.
- Freestanding light fixtures shall be reduced in height to 15 feet if the use is adjacent to a residential district.



March 31, 2022

City of Manor Development Services

Notification for a Specific Use Permit Application

Case Number: 2022-P-1421-CU Case Manager: Scott Dunlop

Contact: sdunlop@cityofmanor.org - 512-215-8262

The City of Manor Planning and Zoning Commission and City Council will be conducting regularly scheduled meetings for the purpose of considering and acting upon on a Specific Use Permit Application on 3.40 acres, more or less, to permit a Gas Station Use and being located at 13801 N. FM 973, Manor, TX. The request will be posted on the agenda as follows:

<u>Public Hearing</u>: Conduct a public hearing on a Specific Use Permit Application for 3.40 acres, more or less, and being located at 13801 N. FM 973, Manor, TX to permit a Gas Station Use.

Applicant: JAB Engineering, LLC

Owner: Platinum 973, LLC

The Planning and Zoning Commission will meet at 6:30PM on April 13, 2022 at 105 East Eggleston Street in the City Hall Council Chambers.

The City Council will meet at 7:00PM on April 20, 2022 at 105 East Eggleston Street in the City Hall Council Chambers.

You are being notified because you own property within 300 feet of the property for which this Rezoning Application has been filed. Comments may also be addressed to the email address or phone number above. Any communications received will be made available to the Commissioners and Council Members during the discussion of this item.

FM 973 BUILDING HOPE LLC 211 E 7TH ST STE 620 AUSTIN, TX 78701-3218 STEPHANIE L WARD 13915 SUNCREST RD MANOR , TX 78653-3897 JEFFREY T & PAM MONTAGUE 13909 SUNCREST RD MANOR, TX 78653-3897

CESAR CASIANO-JARAMILLO 13901 SUNCREST RD MANOR , TX 78653-4156 RUPERTO NUNEZ & JULIA MARTINEZ 13809 FM 973 N MANOR , TX 78653-3896 COTTONWOOD HOLDINGS LTD DWYER REALTY COMPANIES 9900 US HIGHWAY 290 E MANOR, TX 78653-9720

FLATS AT SHADOWGLEN CHL I LLC 9900 HIGHWAY 290 EAST MANOR, TX 78653-9720 CLIDE R NICHOLS 415 HONEYCOMB CIR DRIFTWOOD, TX 78619-5706 TIMMERMAN COMMERCIAL INVESTMENTS LP 501 VALE ST AUSTIN, TX 78746-5732



PROPOSED MEETING DATE: April 13, 2022

PREPARED BY: Scott Dunlop, Interim City Manager

DEPARTMENT: Administration

AGENDA ITEM DESCRIPTION:

Conduct a public hearing on a Concept Plan for the KB Homes Subdivision, three hundred eighty (380) lots on 136.92 acres more or less, and being located near the intersection of N. FM 973 and Johnson Road, Manor, TX.

Applicant: Carlson, Brigance & Doering, Inc.

Owner: KB Home Lone Star, Inc. BACKGROUND/SUMMARY:

This concept plan has been approved by our engineer. It consists of 380 residential lots, 26.59 acres of open space, 6.56 acres of parkland and 2.89 acres of landscape/drainage area. This subdivision is directly north of the Senior High School on N. FM 973. The property was zoned to SF-2 (60' wide lots) on 10/27/21.

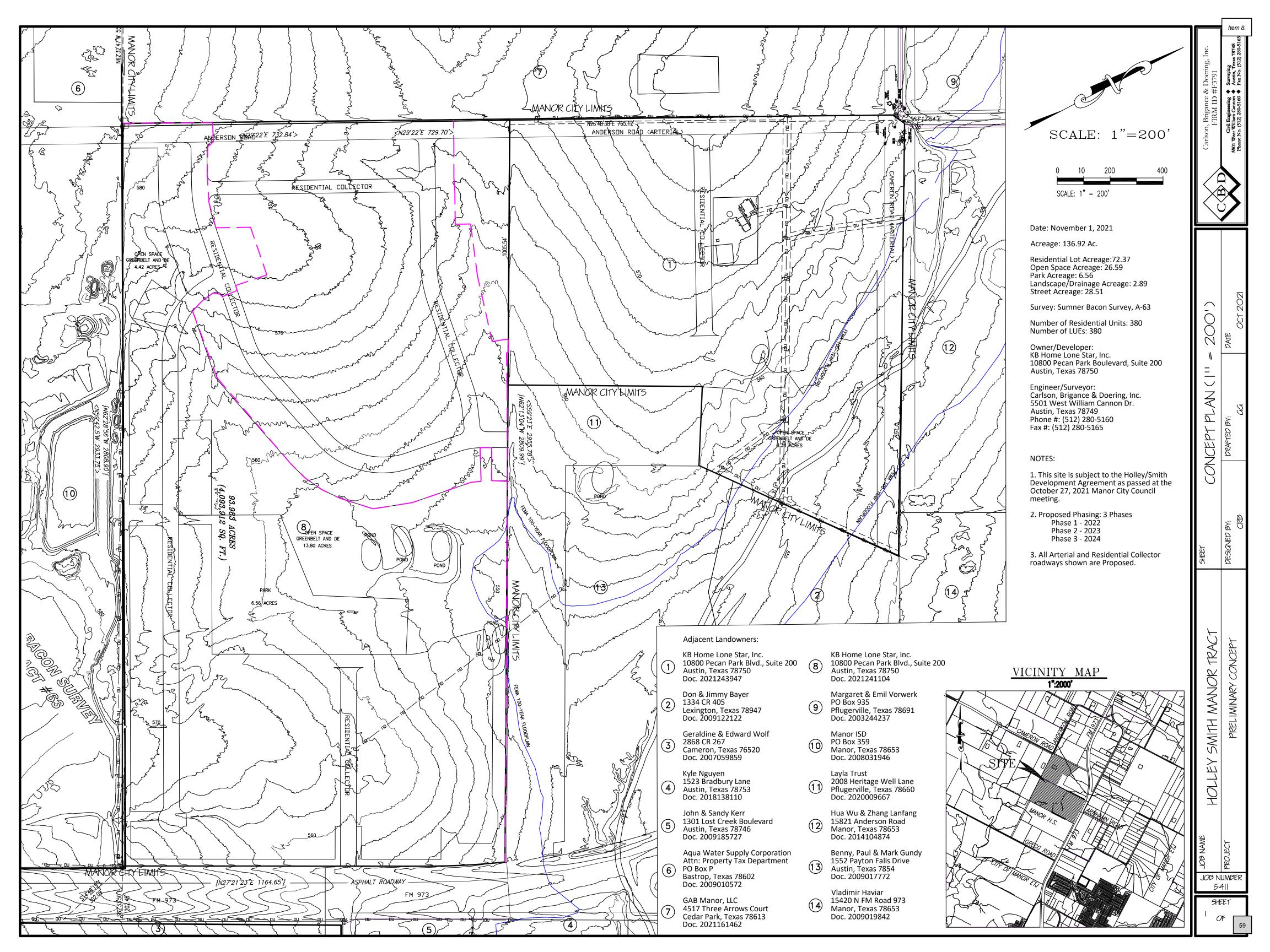
LEGAL REVIEW: Not Applicable

FISCAL IMPACT: No
PRESENTATION: No
ATTACHMENTS: Yes

- Map
- Notice
- Labels

STAFF RECOMMENDATION:

It is the City staff's recommendation that the Planning and Zoning Commission conduct a public hearing.





March 31, 2022

City of Manor Development Services

Notification for a Subdivision Concept Plan

Project Name: KB Homes Subdivision

Case Number: 2021-P-1379-CP Case Manager: Scott Dunlop

Contact: sdunlop@cityofmanor.org - 512-215-8262

The City of Manor Planning and Zoning Commission and City Council will be conducting regularly scheduled meetings for the purpose of considering and acting upon on a Subdivision Concept Plan for the KB Homes Subdivision located near the intersection of N. FM 973 and Johnson Road, Manor, TX. The request will be posted on the agenda as follows:

<u>Public Hearing</u>: Conduct a public hearing on a Concept Plan for the KB Homes Subdivision, three hundred eighty (380) lots on 136.92 acres more or less, and being located near the intersection of N. FM 973 and Johnson Road, Manor, TX.

Applicant: Carlson, Brigance & Doering, Inc.

Owner: KB Home Lone Star, Inc.

The Planning and Zoning Commission will meet at 6:30PM on April 13, 2022 at 105 East Eggleston Street in the City Hall Council Chambers.

The City Council will meet at 7:00PM on April 20, 2022 at 105 East Eggleston Street in the City Hall Council Chambers.

You are being notified because you own property within 300 feet of the property for which this Concept Plan has been filed. Comments may be addressed to the email address or phone number above. Any communications received will be made available to the Commissioners and Council Members during the discussion of this item.

KB Home Lone Star, Inc. 10800 Pecan Park Blvd., Suite 200 Austin, Texas 78750

> Don & Jimmy Bayer 1334 County Road 405 Lexington, Texas 78947

Geraldine & Edward Wolf 2868 County Road 267 Cameron, Texas 76520

Kyle Nguyen 1523 Bradbury Lane Austin, Texas 78753

John & Sandy Kerr 1301 Lost Creek Boulevard Austin, Texas 78746 Aqua Water Supply Corporation Attn: Property Tax Department PO Box P Bastrop, Texas 78602

Kenneth & Joyce Sprinkles 15777 Anderson Road Manor, Texas 78653

Vladimir Haviar 15420 N FM Road 973 Manor, Texas 78653

Margaret & Emil Vorwerk PO Box 935 Pflugerville, Texas 78691

Manor Independent School District PO Box 359 Manor, Texas 78653 Layla Trust 2008 Heritage Well Lane Pflugerville, Texas 78660

Hua Wu & Zhang Lanfang 15821 Anderson Road Manor, Texas 78653

Benny, Paul & Mark Gundy 1552 Payton Falls Drive Austin, Texas 78754



PROPOSED MEETING DATE: April 13, 2022

PREPARED BY: Scott Dunlop, Interim City Manager

DEPARTMENT: Administration

AGENDA ITEM DESCRIPTION:

Conduct a public hearing ona Preliminary Plat for the Palomino Subdivision, one hundred eighteen (118) lots on 50.34 acres, more or less, out of the Greenbury Gates Survey No. 63, Abstract 315, and being located near the intersection of N. FM 973 and Johnson Road, Manor, TX.

Applicant: BGE, Inc.
Owner: DR Horton

BACKGROUND/SUMMARY:

This plat has been approved by our engineers. It was originally approved by the Planning and Zoning Commission on 11/10/21 but subsequent changes to federal law resulted in changes to the lot layout on this tract. The concept plan was revised and reapproved by P&Z on the 3/9/22 meeting. The plat consists of 112 two-family lots (224 units), 2 commercial lots, and 6.2 acres of parkland.

LEGAL REVIEW: Not Applicable

FISCAL IMPACT: No PRESENTATION: No ATTACHMENTS: Yes

- Letter of Intent
- Plat
- Notice
- Labels

STAFF RECOMMENDATION:

It is the City staff's recommendation that the Planning and Zoning Commission conduct a public hearing.



January 3, 2022

City of Manor Development Services 105 E Eggleston Street Manor, Texas 78653

Re:

Engineers Summary Letter Palomino Subdivision Preliminary Plat Resubmittal

The preliminary plat for the Palomino subdivision was previously approved by the City of Manor Planning and Zoning Commission on November 10, 2021, under City of Manor project 2021-P-1324-PP. The Environmental Protection Agency and the Department of Army recently released a ruling to re-establish the pre-2015 definition of "Waters of the United States" (WOTUS). Due to this change, the lot layout has been revised to accommodate the water features established by the implementation of this ruling and by the Jurisdictional Determination Report completed by BGE. This preliminary plat application is being resubmitted for the Palomino subdivision to reflect the updated layout.

The project includes the development of a 50.34-acre property within the limits of the City of Manor and Travis County. The proposed development now consists of one hundred twelve (112) two-family residential lots with a total of two hundred twenty-four (224) residential units, two (2) commercial lots, and four (4) park lots. The previously approved preliminary plat consisted of one hundred twenty-one (121) two-family residential lots with a total of two hundred forty-two (242) residential units, two (2) commercial lots, and two (2) park lots.

The location of the tract is outside of the FEMA floodplain. No portion of this site is located over the Edwards Aquifer Recharge Zone as defined by TCEQ. To provide stormwater detention, runoff will be captured in curb inlets and either transferred via storm sewer lines or proposed culverts into three detention ponds. Offsite drainage from the adjacent Arnham subdivision pond to the north and multiple culverts along the southern boundary will be conveyed through the site. Ponds will be designed to ensure compliance with the City of Manor standards.

Water service will be provided by Manville Water Supply Corporation and wastewater service will be provided by the City of Manor. Wastewater will gravity flow to the existing 12-inch line, which flows to a lift station in the adjacent Stonewater North subdivision. Water service will be from a 16" line in FM 973 and looped to existing 8" and 6" lines along Johnson Road. All improvements will be constructed to City of Manor and Manville Water Supply Corporation standards.

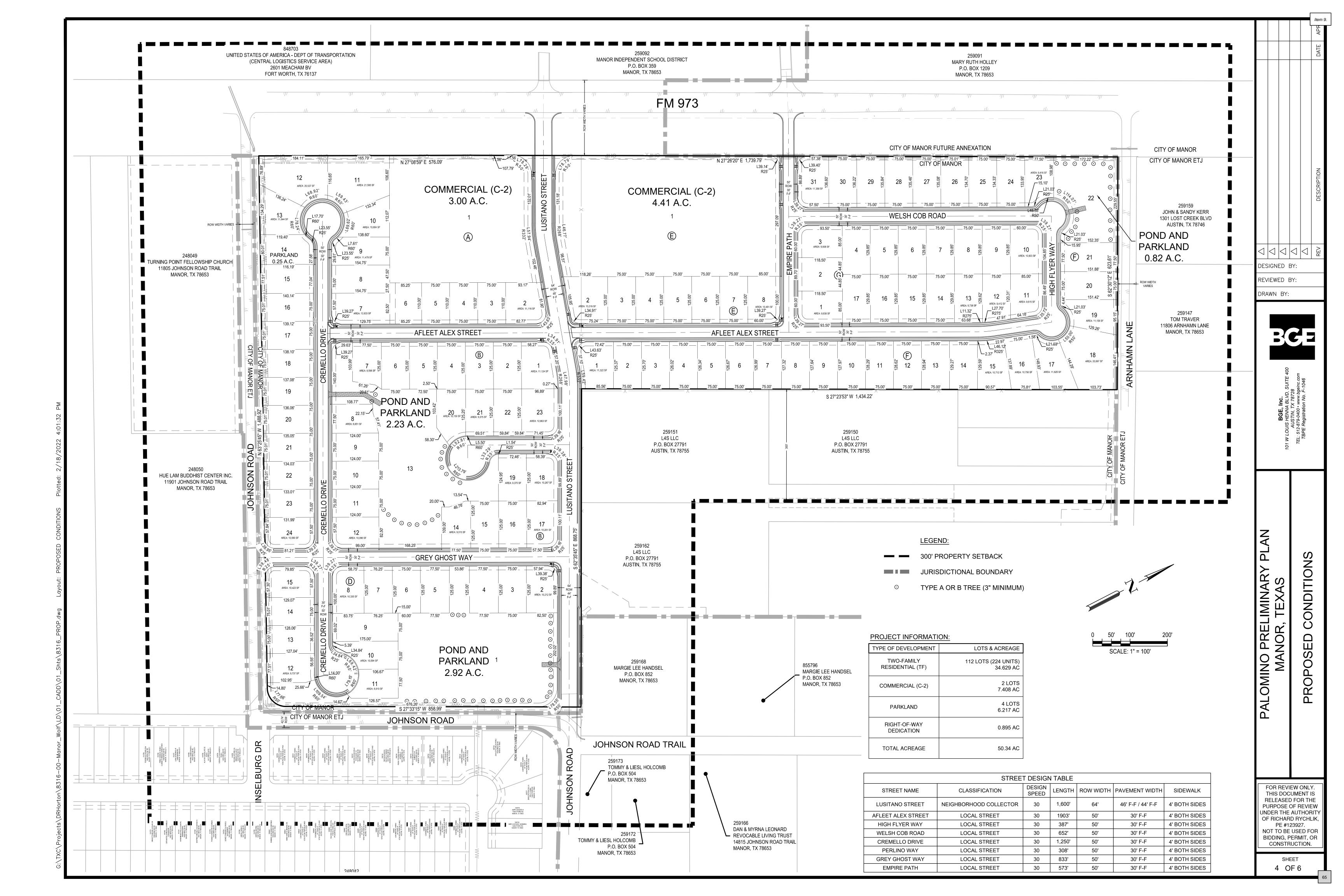
Parkland dedication requirements will be met through two park lots totaling 6.397-acres. The park lots will be dedicated as a neighborhood park and facilities will be constructed to meet public park and recreational needs. Detention facilities will be constructed on three (3) of the park lots, however, the detention areas will be suitable for a public park and recreational activities.

You may contact me at (512) 879-0477 or at jkim@bgeinc.com if you have any questions regarding this submittal.

Sincerely,

John Kim, P.E. BGE, Inc.

TBPE Firm #F-1046





March 31, 2022

City of Manor Development Services

Notification for a Subdivision Preliminary Plat

Project Name: Palomino Development

Case Number: 2022-P-1403-PP Case Manager: Scott Dunlop

Contact: sdunlop@cityofmanor.org - 512-215-8262

The City of Manor Planning and Zoning Commission will be conducting a Regularly Scheduled meeting for the purpose of considering and acting upon on a Subdivision Preliminary Plat for Palomino Development near the intersection of N. FM 973 and Johnson Road, Manor, TX. The request will be posted on the agenda as follows:

<u>Public Hearing</u>: Conduct a public hearing on a Preliminary Plat for the Palomino Subdivision, one hundred eighteen (118) lots on 50.34 acres, more or less, out of the Greenbury Gates Survey No. 63, Abstract 315, and being located near the intersection of N. FM 973 and Johnson Road, Manor, TX. *Applicant*: BGE, Inc.

Owner: DR Horton

The Planning and Zoning Commission will meet at 6:30PM on April 13, 2022 at 105 East Eggleston Street in the City Hall Council Chambers.

You are being notified because you own property within 300 feet of the property for which this Subdivision Preliminary Plat has been filed. Comments may also be addressed to the email address or phone number above. Any communications received will be made available to the Commissioners during the discussion of this item.

Item 9.

USA - DEPT OF TRANSPORTATION CENTRAL LOGISTICS SERVICE AREA 2601 MEACHAM BV FORT WORTH, TX 76137 TOMMY & LIESL HOLCOMB P.O. BOX 504 MANOR, TX 78653 P.O. BOX 1209 MANOR, TX 78653

TURNING POINT FELLOWSHIP CHURCH 11805 JOHNSON ROAD TRAIL MANOR, TX 78653 DAN & MYRNA LEONARD 14815 JOHNSON ROAD TRAIL MANOR, TX 78653 JOHN & SANDY KERR 1301 LOST CREEK BLVD AUSTIN, TX 78746

HUE LAM BUDDHIST CENTER INC. 11901 JOHNSON ROAD TRAIL MANOR, TX 78653 P.O. BOX 852 MANOR, TX 78653

MANOR ISD P.O. BOX 359 MANOR, TX 78653

CONTINENTAL HOMES OF TEXAS LP 10700 PECAN PARK BLVD #400 AUSTIN, TX 78750 L4S LLC P.O. BOX 27791 AUSTIN, TX 78755 TOM TRAVER 11806 ARNHAMN LANE MANOR, TX 78653



PROPOSED MEETING DATE: April 13, 2022

PREPARED BY: Scott Dunlop, Interim City Manager

DEPARTMENT: Administration

AGENDA ITEM DESCRIPTION:

Conduct a public hearing on a Preliminary Plat for the Shadowglen Subdivision, Phase 3, Sections 1 and 2, three hundred sixty-one (361) lots on 103.73 acres, more or less, and being located near the intersection of Gregg Manor Road and Rector Loop, Manor, TX.

Applicant: Kimley-Horn & Associates

Owner: SG Land Holdings, LLC BACKGROUND/SUMMARY:

This plat has been approved by our engineers. It is along Rector Loop, just north of the intersection with Gregg Manor Road. This is sections 1 and 2 of Phase 3 of Shadowglen. There are 4 more sections in Phase 3, then Shadowglen is complete. It consists of 354 single family lots and 30.32 acres of open space and parkland.

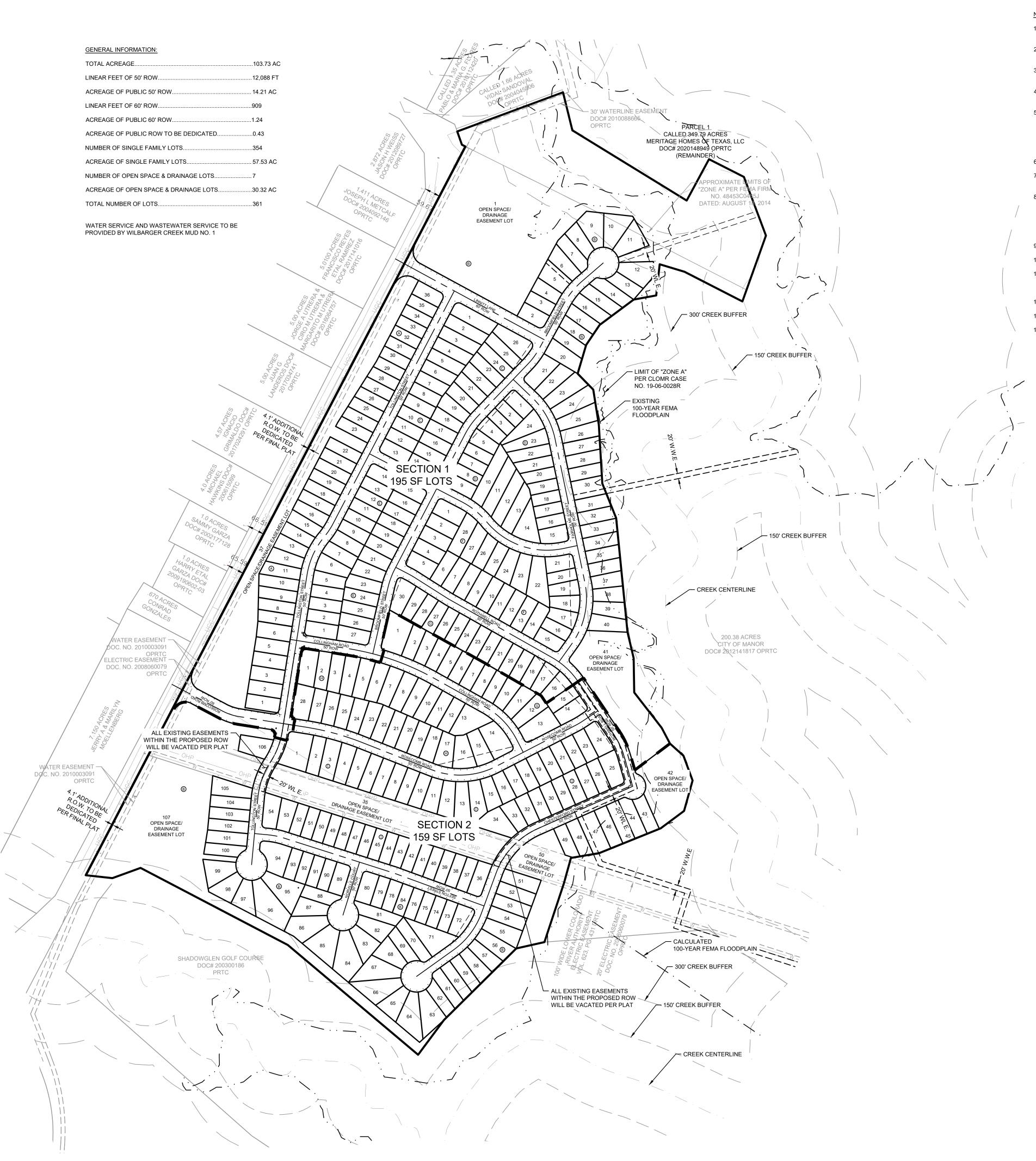
LEGAL REVIEW: Not Applicable

FISCAL IMPACT: No PRESENTATION: No ATTACHMENTS: Yes

- Map
- Notice
- Labels

STAFF RECOMMENDATION:

It is the City staff's recommendation that the Planning and Zoning Commission conduct a public hearing.



- 1. A 15' ELECTRICAL EASEMENT IS HEREBY DEDICATED ALONG AND ADJACENT TO ALL STREET RIGHT OF WAYS.
- 2. BUILDING SETBACKS SHALL BE IN ACCORDANCE WITH THE DESIGN GUIDELINES OF 2010 SHADOWGLEN LLC AND HIS/HER ASSIGNS.
- 3. NO LOT IN THIS SUBDIVISION SHALL BE OCCUPIED UNTIL WATER AND WASTEWATER CONNECTION IS MADE TO THE WILBARGER CREEK M.U.D. #1.
- 4. A TRAVIS COUNTY DEVELOPMENT PERMIT IS REQUIRED PRIOR TO SITE DEVELOPMENT OF ANY LOTS IN THIS SUBDIVISION.
- 5. LOT SETBACK REQUIREMENTS: FRONT YARD SETBACK

SIDE YARD SETBACK

REAR YARD SETBACK

- 20' FOR IRREGULARLY SHAPED LOTS 25' FOR ALL OTHER LOTS STREET SIDE YARD SETBACK
- 6. SEE SHEET 5 FOR CURVE, NOTE, AND LOT AREA TABLES.
- 7. ALL OPEN SPACE AND DRAINAGE EASEMENT LOTS ARE RESTRICTED TO NON-RESIDENTIAL USES AND SHALL BE MAINTAINED BY THE HOMEOWNERS ASSOCIATION.
- 8. THE FOLLOWING COMPANIES WILL PROVIDE DRY UTILITY SERVICE FOR THIS PRELIMINARY

ELECTRIC: BLUEBONNET ELECTRIC GAS: ATMOS

TELEPHONE: AT&T 9. ALL STREETS WITHIN THE PRELIMINARY PLAN ARE TO BE PUBLIC.

- 10. THIS PRELIMINARY PLAN IS LOCATED WITHIN THE CITY OF MANOR ETJ.
- 11. A PORTION OF THIS TRACT IS ENCROACHED BY A SPECIAL FLOOD HAZARD AREAS INUNDATED BY THE 100 YEAR FLOOD AS IDENTIFIED BY THE U.S. FEDERAL EMERGENCY MANAGEMENT
- AGENCY BOUNDARY MAP NUMBER 45453C0485J, EFFECTIVE DATE AUGUST 18, 2014. 12. THE GRADE FOR THE FIRE DEPARTMENT ACCESS DOES NOT EXCEED 10 PERCENT.
- 13. PARKLAND FEES WILL BE SATISFIED PRIOR TO FINAL PLAT RECORDING.
- 14. AN ACTIVITY THAT MAY ADVERSELY AFFECT A TREE OF EIGHT INCHES OR MORE IN TRUNK DIAMETER (MEASURED AT FOUR FEET HEIGHT ABOVE THE GROUND) IN A RIGHT-OF-WAY ACCEPTED FOR MAINTENANCE BY TRAVIS COUNTY MUST COMPLY WITH ALL STANDARDS AND REQUIREMENTS IN THE TRAVIS COUNTY CODE.

APPLICABLE P.U.D. VARIANCES FROM CITY OF MANOR DEVELOPMENT STANDARDS:


- . SINGLE-FAMILY RESIDENTIAL LOTS IN THE PROPERTY SHALL HAVE A MINIMUM OF 6,000 SQ. FT., AND TEN PERCENT (10%) OF THE LOTS IN THE PROPERTY TO HAVE A MINIMUM OF 5,000
- 2. SINGLE-FAMILY RESIDENTIAL LOTS IN THE PROPERTY TO HAVE A MINIMUM OF 50 FEET OF WIDTH ALONG THE FRONT PROPERTY LINE, EXCEPT AS OTHERWISE APPROVED BY THE CITY
- 3. SINGLE-FAMILY RESIDENTIAL LOTS IN THE PROPERTY SHALL HAVE A MINIMUM SETBACK FROM THE FRONT SIDE OF EACH LOT OF TWENTY (25) FEET.
- 4. SINGLE-FAMILY RESIDENTIAL LOTS IN THE PROPERTY SHALL HAVE A MINIMUM SETBACK FROM THE SIDES OF EACH LOT OF FIVE (5) FEET.
- 5. SINGLE-FAMILY RESIDENTIAL LOTS IN THE PROPERTY SHALL HAVE A MINIMUM SETBACK FROM THE REAR OF EACH LOT OF TEN (10) FEET.
- 6. THE CLUBHOUSE AND RELATED PERMITTED STRUCTURES IN THE SPACE SHALL HAVE A MAXIMUM HEIGHT OF THREE (3) STORIES OR FIFTY (50) FEET.
- 7. A DEVELOPMENT PLAN AND REPORT SHALL BE SUBMITTED WITH THE FILING OF EACH FINAL
- 8. A WALKWAY/BICYCLE PATH SYSTEM SHALL BE SUBMITTED WITH THE FILING OF FINAL PLAT.
- 9. A L.O.M.R. SHALL BE SUBMITTED PRIOR TO FINAL PLATTING OF ANY LOT LOCATED WITHIN THE PRESENT 100-YEAR FLOODPLAIN.
- 10. SINGLE-FAMILY RESIDENTIAL LOTS HAVE BEEN GRANTED A VARIANCE FROM THE MINIMUM LOT WIDTHS AS SHOWN ON THE PRELIMINARY PLAN.

CITY OF MANOR SUBDIVISION VARIANCES:

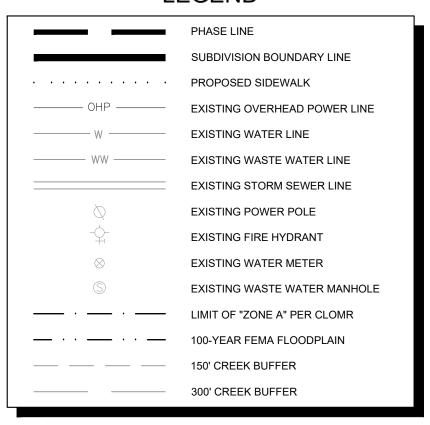
- 1. AN AERIAL PHOTOGRAPH MAY BE SUBMITTED AT THE PRELIMINARY PLAT STAGE RATHER
- 2. AN INVENTORY OF SIGNIFICANT TREES THAT IDENTIFIES THE NUMBER OF SIGNIFICANT TREES BY CATEGORY (TREES 18 INCHES IN CALIPER AND LARGER AND TREES BETWEEN 8 AND 18 INCHES IN CALIPER) TO REMAIN DURING CONSTRUCTION AND THE NUMBER OF SIGNIFICANT TREES IN EACH CATEGORY DESIGNATED TO BE REMOVED DURING CONSTRUCTION SHALL BE SUBMITTED WITH CONSTRUCTION PLANS.
- 3. THE NUMBER OF REPLACEMENT TREES THAT WILL BE INSTALLED, WITHOUT THE IDENTIFICATION OF THE PARTICULAR LOCATION AT WHICH THE REPLACEMENT TREES SHALL BE INSTALLED, SHALL BE SUBMITTED WITH CONSTRUCTION PLANS.
- 4. SIGNIFICANT COTTONWOOD, HACKBERRY OR MESQUITE TREES REMOVED SHALL BE REPLACED AT A RATE OF 50% PER CALIPER INCH WITH AN APPROVED HARDWOOD TREE. ALL OTHER SIGNIFICANT TREES MUST BE REPLACED AT THE RATIOS DEFINED IN THE CITY'S SUBDIVISION ORDINANCE.
- 5. ALL DRAINAGE IMPROVEMENTS SHALL BE DESIGNED IN ACCORDANCE WITH THE CITY OF AUSTIN'S DRAINAGE CRITERIA MANUAL ("DCM")., AS CURRENTLY AMENDED, SAVE AND EXCEPT: (i) THOSE PROVISIONS OF THE DCM SET OUT IN SECTION 41(b)(i) OF THE CITY OF MANOR ORDINANCE NO. 159; (ii) PARAGRAPH 1.2.6 OF THE DCM; (iii) PARAGRAPH 2.2.1.E OF THE DCM; AND (iv) ANY OTHER PROVISIONS OF THE DCM THAT WOULD CAUSE THE FLOOD PLAIN DELINEATION TO BE DIFFERNET FROM THE 100-YEAR FLOODPLAIN ESTABLISHED BY FEMA. THE LOCATION OF THE 100-YEAR FLOODPLAIN SHALL BE THE LOCATION ESTABLISHED BY
- 6. THE LOT SIZE, HEIGHT AND PLACEMENT, LOT COVERAGES, PARKING, AND LANDSCAPING FOR EACH LOT SHALL BE AS SET FORTH IN THE MINIMUM DEVELOPMENT STANDARDS FOR LOTS WITHIN THE MASTER LAND PLAN AND OUTSIDE THE CORPORATE BOUNDARIES OF THE CITY OF MANOR AS SET FORTH IN THE PUD VARIANCES FOR LOTS WITHIN THE PUD AND THE CORPORATE BOUNDARIES OF THE CITY.
- 7. LOTS SHALL NOT BE REQUIRED TO FACE A SIMILAR LOT ACROSS THE STREET.
- 8. SIDE LOT LINES SHALL NOT BE REQUIRED TO PROJECT AWAY FROM THE FRONT LOT LINE AT APPROXIMATELY RIGHT ANGLES TO STREET LINES AND RADIAL TO CURVED STREET LINES.
- 9. THE AREA WITHIN THE CITY'S TERRITORIAL JURISDICTION ZONED DISTRICT "O-S" SHALL SATISFY THE CITY'S PARKLAND DEDICATION REQUIREMENTS FOR ALL LAND SHOWN WITHIN THE PUD OR THE MASTER LAND PLAN. ALL PROPERTY IDENTIFIED AS OPEN SPACE ON THE PUD PLAN OR THE MASTER LAND PLAN SHALL BE DEDICATED TO THE CITY OR TO A MUNICIPAL
- 10. THE AREA OF NON-RECTANGULAR LOTS SHALL BE PROVIDED WITH THE FILING OF A FINAL

TRAVIS COUNTY DRAINAGE EASEMENTS

- 1. PROPERTY OWNER AND/OR THEIR ASSIGNS SHALL PROVIDE FOR ACCESS TO THE DRAINAGE EASEMENT AS MAY BE NECESSARY AND SHALL NOT PROHIBIT ACCESS BY TRAVIS COUNTY FOR INSPECTION OR MAINTENANCE OF SAID EASEMENT.
- 2. ALL DRAINAGE EASEMENTS ON PRIVATE PROPERTY SHALL BE MAINTAINED BY THE OWNER AND/OR THEIR ASSIGNS.
- 3. NO OBJECTS, INCLUDING BUT NOT LIMITED TO, BUILDINGS, FENCES, OR LANDSCAPING SHALL BE ALLOWED IN THESE LOTS EXPECT AS APPROVED BY TRAVIS COUNTY AND THE CITY OF
- 4. DRAINAGE PLANS SHALL BE SUBMITTED TO THE CITY OF MANOR AND TRAVIS COUNTY FOR REVIEW PRIOR TO SITE DEVELOPMENT. RAINFALL RUNOFF SHALL BE HELD TO THE AMOUNT EXISTING AT UNDEVELOPED STATUS BY PONDING OR OTHER APPROVED METHODS.



LEGEND



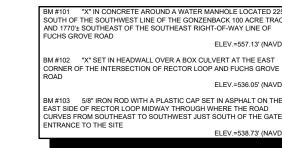
TRAVIS COUNTY NOTES:

- 1. NO CUT OR FILL ON ANY LOT MAY EXCEED EIGHT FEET, EXCLUDING DRIVEWAYS, A BUILDING STRUCTURE'S FOOTPRINT, OR A PARKING AREA FOOTPRINT, IN ACCORDANCE WITH THE TRAVIS COUNTY CODE.
- 2. AS DEPICTED ON THE PLAT, EACH PROTECTIVE EASEMENT FROM A CRITICAL ENVIRONMENTAL FEATURE, INCLUDING A CAVE, SINKHOLE, POINT RECHARGE FEATURE, BLUFF, CANYON RIMROCK FEATURE, WETLAND, AND SPRING MUST REMAIN IN ITS EXISTING, UNDEVELOPED, NATURAL STATE. NATURAL VEGETATIVE COVER MUST BE RETAINED. CONSTRUCTION ACTIVITIES. WASTEWATER DISPOSAL, AND WASTEWATER IRRIGATION ARE PROHIBITED WITHIN A PROTECTIVE EASEMENT. A RESIDENTIAL LAWN OR HIKING TRAIL IS ALLOWED IF IT'S LOCATED AT LEAST 50 FEET FROM THE EDGE OF A CRITICAL ENVIRONMENTAL FEATURE IN ACCORDANCE WITH THE TRAVIS COUNTY CODE.
- 3. AS DEPICTED ON THE PLAT, THE SETBACK AREA IDENTIFIED FOR EACH WATERWAY IS A PROTECTIVE EASEMENT THAT MUST REMAIN UNDEVELOPED AND ACTIVITIES MUST BE LIMITED WITHIN THE EASEMENT. THE PROTECTIVE EASEMENT MUST REMAIN FREE OF CONSTRUCTION, DEVELOPMENT, AND OTHER ALTERATIONS EXCEPT WHEN SPECIFICALLY APPROVED IN A TRAVIS COUNTY DEVELOPMENT PERMIT.
- 4. BEFORE BEGINNING CONSTRUCTION ACTIVITIES ON A SUBDIVISION LOT, THE OWNER MUST OBTAIN A TRAVIS COUNTY DEVELOPMENT PERMIT AND, WHEN APPLICABLE, IMPLEMENT A STORM WATER POLLUTION PREVENTION PLAN (SWP3). THE SWP3 REQUIRES IMPLEMENTATION OF TEMPORARY AND PERMANENT BEST MANAGEMENT PRACTICES, INCLUDING EROSION AND SEDIMENT CONTROLS, FOR PROTECTION OF STORM WATER RUNOFF QUALITY, IN ACCORDANCE WITH THE TRAVIS COUNTY CODE.
- QUALITY CONTROLS IN COMPLIANCE WITH ALL APPLICABLE STANDARDS AND REQUIREMENTS OF THE TRAVIS COUNTY CODE.

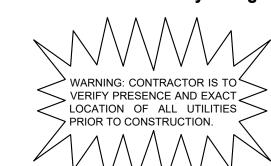
5. THE OWNER IS RESPONSIBLE FOR MAINTAINING AND OPERATING ALL PERMANENT WATER

- 6. ALL DRIVEWAYS SHALL BE CONSTRUCTED IN ACCORDANCE WITH THE REQUIREMENTS OF TRAVIS COUNTY.
- 7. SLOPE EASEMENT DEDICATION WILL BE REQUIRED FOR FILL/CUT SLOPES SUPPORTING ROADWAYS WHICH EXTEND BEYOND THE RIGHT-OF-WAY
- 8. WITHIN A SIGHT LINE EASEMENT ANY OBSTRUCTION OF SIGHT LINE BY VEGETATION, FENCING, EARTHWORK, BUILDINGS, SIGNS OR ANY OTHER OBJECT WHICH IS DETERMINED TO CAUSE A TRAFFIC HAZARD IS PROHIBITED AND MAY BE REMOVED BY ORDER OF THE TRAVIS COUNTY COMMISSIONERS COURT AT THE OWNERS EXPENSE. THE PROPERTY OWNER IS TO MAINTAIN AN UNOBSTRUCTED VIEW CORRIDOR WITHIN THE BOUNDS OF SUCH EASEMENT AT
- 9. A SETBACK SHALL BE PROVIDED FOR ALL DETENTION, RETENTION, AND WATER QUALITY FACILITIES FOR SINGLE-FAMILY OR DUPLEX RESIDENTIAL DEVELOPMENT. NO SUCH FACILITY SHALL BE LOCATED WITHIN 50 FT OF A RESIDENTIAL STRUCTURE.
- 10. PUBLIC SIDEWALKS BUILT TO CITY OF MANOR AND TRAVIS COUNTY STANDARDS ARE REQUIRED. FAILURE TO CONSTRUCT THE REQUIRED SIDEWALK(S) MAY RESULT IN THE WITHHOLDING OF CERTIFICATES OF OCCUPANCY, BUILDING PERMITS, OR UTILITY CONNECTIONS BY THE GOVERNING BODY OR UTILITY COMPANY. VERIFICATION LETTER THAT SIDEWALKS MEET ADA REQUIREMENTS WILL BE REQUIRED.

BENCHMARKS







SHEET NUMBER





March 31, 2022

City of Manor Development Services

Notification for a Subdivision Preliminary Plat

Project Name: Shadowglen Subdivision Phase 3, Sections 1 and 2

Case Number: 2018-P-1154-PP Case Manager: Scott Dunlop

Contact: sdunlop@cityofmanor.org - 512-215-8262

The City of Manor Planning and Zoning Commission will be conducting a Regularly Scheduled meeting for the purpose of considering and acting upon on a Subdivision Preliminary Plat for the Shadowglen Subdivision near the intersection of Gregg Manor Road and Rector Loop, Manor, TX. The request will be posted on the agenda as follows:

<u>Public Hearing</u>: Conduct a public hearing on a Preliminary Plat for the Shadowglen Subdivision, Phase 3, Sections 1 and 2, three hundred sixty one (361) lots on 103.73 acres, more or less, and being located near the intersection of Gregg Manor Road and Rector Loop, Manor, TX.

Applicant: Kimley-Horn & Associates Owner: SG Land Holdings, LLC

The Planning and Zoning Commission will meet at 6:30PM on April 13, 2022 at 105 East Eggleston Street in the City Hall Council Chambers.

You are being notified because you own property within 300 feet of the property for which this Subdivision Preliminary Plat has been filed. Comments may also be addressed to the email address or phone number above. Any communications received will be made available to the Commissioners during the discussion of this item.

Juan Landeros

13700 Rector Loop Manor, TX 78653

Francisco Reyes Ramirez Et Al

11109 Liberty Farms Austin, TX 78754

Joseph & Carol Me

13550 Carpenter Lane Manchaca, TX 78652

Conrad Gonzales

PO Box 35 Manor, TX 78653

Vidal Sandoval

13905 RECTOR LOOP Manor, TX 78653

Aus-Tex Parts Service Ltd

Javier Aguillon & Monges Blanc 13417 RECTOR LOOP Manor, TX 78653

Michael Hawkins

13606 RECTOR LOOP Manor, TX 78653

Jorge, Ciro, & Margarito Utrera

13718 RECTOR LOOP

Manor, TX 78653

Ignacio Grimaldo

11800 Bastrop St

Manor, TX 78653

Antonio Angel &

Maria Hernandez 13913 RECTOR LOOP

Manor, TX 78653

Harry & Sammy Garza

13514 RECTOR LOOP Manor, TX 78653

Jerry & Marilyn Moellenberg

PO Box 156 Manor, TX 78653

Pablo & Maria Flores Jason Weiss

13909 RECTOR LOOP Manor, TX 78653

13918 Rector Loop Manor, TX 78653

City of Manor PO Box J

Manor, TX 78653

Cottonwood Holdings, Ltd c/o **Dwyer Realty Co** 9900 US Hwy 290 E

Manor, TX 78653

Theresa Zezulka

13245 Gregg Manor Rd

Shadowglen Golf LP

12801 Lexington St Manor, TX 78653

Manor, TX 78653











PROPOSED MEETING DATE: April 13, 2022

PREPARED BY: Scott Dunlop, Interim City Manager

DEPARTMENT: Administration

AGENDA ITEM DESCRIPTION:

Conduct a public hearing on a Short Form Final Plat for the Duque Estates Subdivision, one (1) lot on 10.945 acres, more or less, and being located at 15001 US Hwy 290 E, Manor, TX.

Applicant: I.T. Gonzalez Engineers

Owner: Duque States, LLC BACKGROUND/SUMMARY:

This plat is under our Standard Review process. At the time of posting comments have not been provided by our engineer. They will be provided at the meeting. This property also has a C-2 Medium Commercial zoning request before the Commission.

LEGAL REVIEW: Not Applicable

FISCAL IMPACT: No PRESENTATION: No ATTACHMENTS: Yes

- Map
- Notice
- Labels

STAFF RECOMMENDATION:

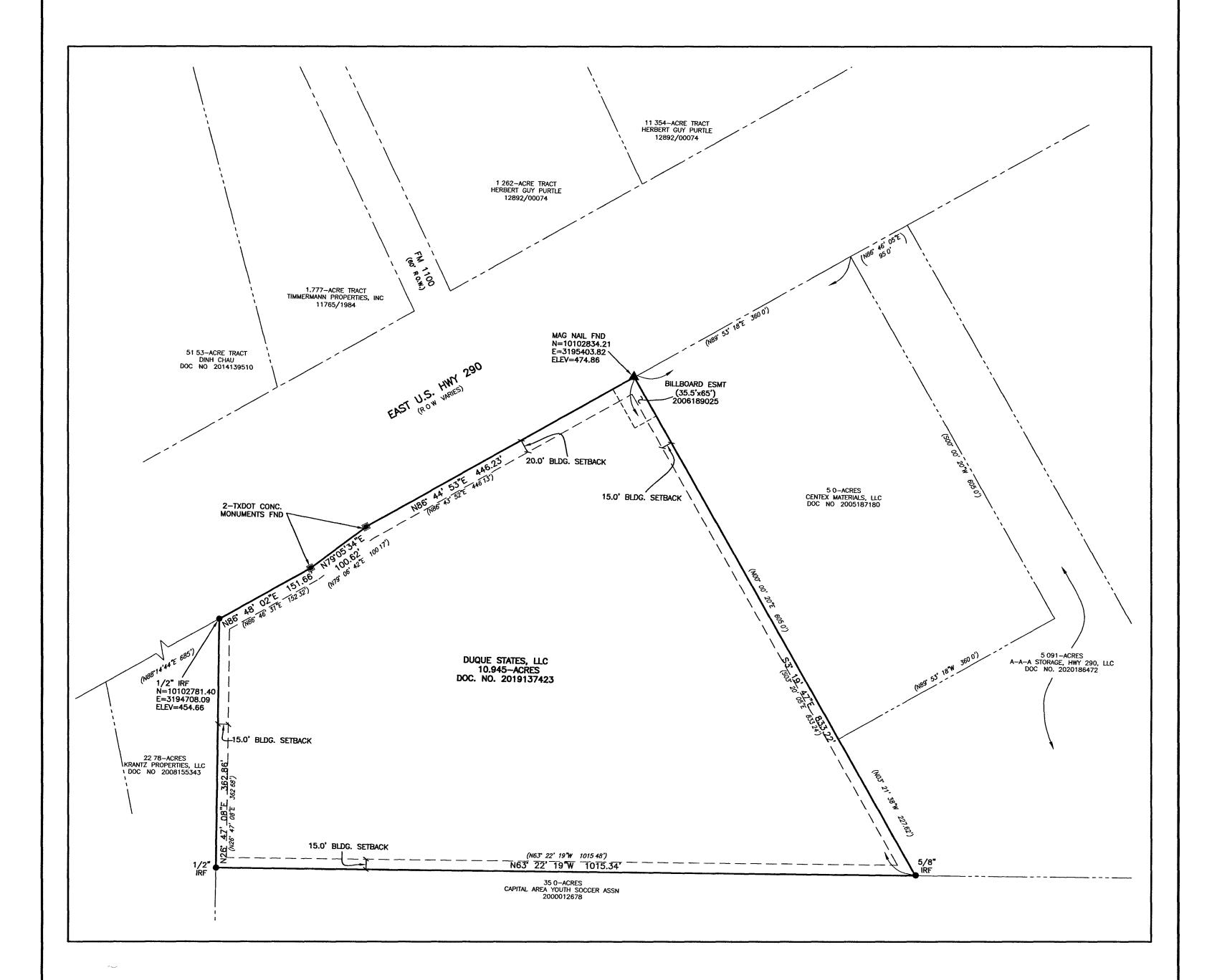
It is the City staff's recommendation that the Planning and Zoning Commission conduct a public hearing.

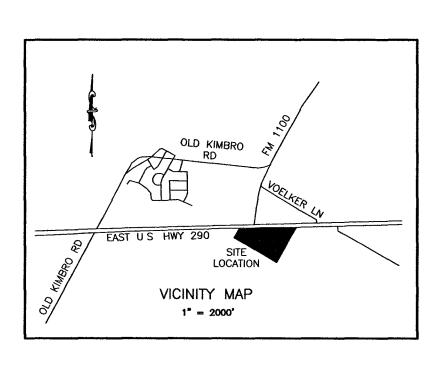
BOUNDARY LINE
PROPERTY LINE
RIGHT OF WAY LINE
PER RECORD
(IRF) IRON ROD FOUND
(IRS) IRON ROD SET

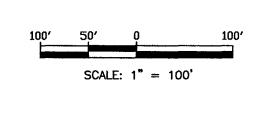
P.U.E.


PUBLIC UTILITY EASEMENT

NOTE:
THE COORDINATES SHOWN ARE BASED ON
THE TEXAS STATE PLANE COORDINATE SYSTEM,
CENTRAL ZONE, NAD83 (CORS) DATUM. THE
BEARINGS SHOWN ARE GRID BEARINGS.









SHEET 2 OF 2 PLAT PREPARATION DATE: 03-02-2022



SURVEYING FIRM REGISTRATION NO. 100573-0 ENGINEERING FIRM REGISTRATION NO. F-3216 3501 MANOR ROAD AUSTIN, TEXAS 78723 TEL:(512)447-7400 FAX:(512)447-6389

T GONZALEZ ENGINEERS



March 31, 2022

City of Manor Development Services

Notification for a Subdivision Short Form Final Plat

Project Name: Duque Estates Subdivision

Case Number: 2022-P-1420-SF Case Manager: Scott Dunlop

Contact: sdunlop@cityofmanor.org - 512-215-8262

The City of Manor Planning and Zoning Commission will be conducting a Regularly Scheduled meeting for the purpose of considering and acting upon on a Subdivision Short Form Final Plat for the Duque Estates Subdivision located at 15001 US Hwy 290 E, Manor, TX. The request will be posted on the agenda as follows:

<u>Public Hearing</u>: Conduct a public hearing on a Short Form Final Plat for the Duque Estates Subdivision, one (1) lot on 10.945 acres, more or less, and being located at 15001 US Hwy 290 E, Manor, TX.

Applicant: I.T. Gonzalez Engineers

Owner: Duque States, LLC

The Planning and Zoning Commission will meet at 6:30PM on April 13, 2022 at 105 East Eggleston Street in the City Hall Council Chambers.

You are being notified because you own property within 300 feet of the property for which this Subdivision Short Form Final Plat has been filed. Comments may be addressed to the email address or phone number above. Any communications received will be made available to the Commissioners during the discussion of this item.

Item 11.

MB & MS Enterprises Inc PO Box 82653 Austin TX 78708-2653

JKR Realty Partners LLC 11215 S IH 35 Ste 120 Austin TX 78747-1864

Herbert Guy Purtle 13105 FM 1100 Manor TX 78653-4528 Krantz Properties LLC % Krantz Enterprises 14807 US Highway 290 E Manor TX 78653-4513

DINH Chau & ANH Kim Pham 1201 Porterfield Dr Austin TX 78753-1617

> Terry Lee Schultz 15201 Voelker Ln Manor TX 78653-4521

Centex Materials LLC 3019 Alvin Devane Blvd Ste 100 Austin TX 78741-7419

> Ynacio & Rosa Tabarez 1221 Meadgreen Dr Austin TX 78758-4712



AGENDA ITEM SUMMARY FORM

PROPOSED MEETING DATE: April 13, 2022

PREPARED BY: Scott Dunlop, Interim City Manager

DEPARTMENT: Administration

AGENDA ITEM DESCRIPTION:

Conduct a public hearing on a Zoning Ordinance Amendment to amend the definitions, residential land use conditions, general development regulations for Multi-Family districts, non-residential uses in non-residential and mixed-use zoning districts; non-residential and mixed-use land use conditions, non-residential and mixed-use development standards, Single Family Attached and Multi-Family and mixed-use architectural standards, and nonconforming structures.

BACKGROUND/SUMMARY:

See attached explanations page.

LEGAL REVIEW: Not Applicable

FISCAL IMPACT: No
PRESENTATION: No
ATTACHMENTS: Yes

Zoning OrdinanceExplanations page

STAFF RECOMMENDATION:

It is City Staff's recommendation that the Planning and Zoning Commission conduct a public hearing.

PLANNING & ZONING COMMISSION: Recommend Approval Disapproval None

ORDINANCE _____

AN ORDINANCE OF THE CITY OF MANOR, AMENDING CHAPTER 14, ZONING, OF THE CODE OF ORDINANCES OF THE CITY OF MANOR. TEXAS, BY PROVIDING FOR THE AMENDMENT OF DEFINITIONS AND RESIDENTIAL LAND USE CONDITIONS; MODIFYING GENERAL DEVELOPMENT REGULATIONS FOR MULTI-FAMILY DISTRICTS; AMENDING NON-RESIDENTIAL USES IN NON-RESIDENTIAL AND MIXED-USE ZONING DISTRICTS; AMENDING NON-RESIDENTIAL AND MIXED-USE LAND USE CONDITIONS; AMENDING NON-RESIDENTIAL AND MIXED-USE DEVELOPMENT STANDARDS; AMENDING SINGLE FAMILY ATTACHED AND MULTI-FAMILY AND MIXED-USE ARCHITECTURAL STANDARDS; AND AMENDING NONCONFORMING **STRUCTURES**; **PROVIDING** FOR SEVERABILITY CLAUSE, PROVIDING SAVINGS, OPEN MEETINGS AND EFFECTIVE DATE CLAUSES; AND PROVIDING FOR RELATED MATTERS.

WHEREAS, the City of Manor, Texas (the "City") is a home-rule City authorized to regulate zoning within its city limits; and

WHEREAS, the City Council of the City of Manor, Texas (the "City Council") reviews the City's zoning regulations from time to time to consider amendments to Chapter 14, Zoning of the City's Code of Ordinances (the "Zoning Ordinance"); and

WHEREAS, the City finds it necessary to amend the Zoning Ordinance and adopt the amendments set forth in this ordinance; and

WHEREAS, the City finds that the Zoning Ordinance should be amended to better provide an attractive living environment and to protect health, safety, morals and welfare of the present and future residents of the City; and

WHEREAS, the City Council has determined that the proposed amendments are reasonable and necessary to more effectively guide and manage the development and use of land.

NOW, THEREFORE, BE IT ORDAINED BY THE CITY COUNCIL OF THE CITY OF MANOR, TEXAS, THAT:

SECTION 1. <u>Findings.</u> The foregoing recitals are hereby found to be true and correct and are hereby adopted by the City Council and made a part hereof for all purposes as findings of fact.

SECTION 2. <u>Amendment of Code of Ordinances</u>. The City Council hereby amends Chapter 14, Zoning of the Manor Code of Ordinances (the "Zoning Ordinance") to amend the definitions, residential land use conditions, general development regulations for Multi-Family districts, non-residential uses in non-residential and mixed-use zoning districts; non-residential and mixed-use land use conditions, non-residential and mixed-use development standards, Single

Family Attached and Multi-Family and mixed-use architectural standards, and nonconforming structures; as provided for in Sections 3 through 12 of this Ordinance.

SECTION 3. <u>Amendment of Section 14.01.008 Definitions</u>. Section 14.01.008 of the Zoning Ordinance is hereby amended as follows:

- (a) The definition for "Church or rectory" is hereby amended in its entirety to read as follows:
 - "Church or rectory See: Religious assembly."
- (b) The definition for "Construction and equipment sales, minor" is hereby amended in its entirety to read as follows:
 - "Construction and equipment sales, minor means a building of structure used for the inside display, sale, rental, or storage of light machinery, including, but not limited to lawn mowers, tools, and other small machinery. This use also includes the sale of electrical, plumbing, and mechanical (HVAC) supplies and equipment."
- (c) The definition for "Drive Aisle" is hereby added in alphabetical order to read as follows:
 - "Drive aisle means a circulation route for vehicular traffic through a parking lot, site or property, and may connect to a driveway."
- (d) The definition for "Drive Aisle, Major" is hereby added in alphabetical order to read as follow:
 - "Drive aisle, major means a primary circulation route for vehicular traffic through a development which provides access to two (2) or more lots. Major drive aisles typically intersect with a public right-of-way or other major drive aisles."
- (e) The definition for "Dwelling (single-family attached)" is hereby amended in its entirety to read as follows:
 - "Dwelling (single-family attached) See: Townhouse."
- (f) The definition for "Religious Assembly" is hereby amended in its entirety to read as follows:
 - "Religious assembly means regular organized religious worship or religious education in a permanent or temporary building, as permitted in this Chapter. The use excludes private primary and secondary educational facilities, community recreational facilities, day care facilities, and park facilities as principle uses. A property tax exemption is prima facie evidence of religious assembly use."

SECTION 4. <u>Amendment of Section 14.02.006 Residential Land Use Conditions</u> Table. Section 14.02.006 of the Zoning Ordinance is hereby amended as follows:

(a) The Residential Land Use and Conditions for "Single Family Attached (3 or more units) is hereby amended in its entirety to read as follows:

Single Family Attached (3 or more units)	 When located in a MF-1 or MF-2 district, the following development standards of the Townhome district apply to each Single Family Attached structure: Maximum height, Minimum dwelling unit size, and Maximum units per structure. When constructed in a common development (same property) with Multi-Family structures, all setback types for the entire property follow the more restrictive standard. Architectural, parking and landscaping standards for the Single Family Attached (Townhome) district apply to Single Family Attached structures and areas.
--	--

SECTION 5. <u>Amendment of Section 14.02.007(b) General Development Regulations</u> <u>for MF-2</u> Section 14.02.007(b) of the Zoning Ordinance is hereby amended to revise the following:

(a) Multi-Family 25 (MF-2) District "Exterior Side Setback to Residential" is revised to read as follows:

Exterior Side Setback to Residential (4)	1-story: 25'
	2-story: 50'
	3-story: 80'
	4-story: 80'

(b) Multi-Family 25 (MF-2) District "Rear Setback to Residential" is revised to read as follows:

Rear Setback to Residential (4)	1-story: 25'
	2-story: 50'
	3-story: 80'
	4-story: 80'

(c) Multi-Family 25 (MF-2) District "Maximum Height" is revised to read as follows:

Maximum Height	55'
maximum neight	33

SECTION 6. <u>Amendment of Section 14.02.017(c) Non-Residential Uses in Non-Residential and Mixed-Use Zoning Districts</u>. Section 14.02.017(c) of the Zoning Ordinance is hereby amended to revise the Non-Residential and Mixed-Use District use "Offices, Showroom" to read as follows:

	OS	I-1	I-2	GO	NB	DB	C-1	C-2	C-3	IN-1	IN-2
Offices,								D	D	D	
Showroom								P	Р	P	

SECTION 7. <u>Amendment of Section 14.02.019 Non-Residential and Mixed-Use Land Use Conditions</u>. Section 14.02.019 of the Zoning Ordinance is hereby amended to revise in its entirety the Non-Residential and Mixed-Use Land Use Condition for "Offices, Warehouse" to read

as follows:

Offices, Warehouse	• It is not located within 600 feet from the lot line of a SF-E, SF-1, SF-2, TF, or TH residential district measured along a straight line between the closest district boundary lines.
	• Truck bays and loading docks are located perpendicular to the public right-of-way and on an interior side or rear elevation of the building, provided they do not abut a street or highway or a SF-E, SF-1, SF-2, TF, or TH residential district.
	 Access is taken from a collector or higher classification roadway.

SECTION 8. <u>Amendment of Section 14.02.020(a)</u> <u>General Development Regulations</u> <u>for C-1</u>. Section 14.02.020(a) of the Zoning Ordinance is hereby amended to revise the Light Commercial (C-1) District "Maximum Height" is to read as follows:

3.6 ' IT' 1.	(0)
Maximum Height	60'

SECTION 9. <u>Amendment of Section 14.02.020(c) Non-Residential and Mixed-Use</u> <u>District Development Standards Table Notes</u>. Section 14.02.020(c) of the Zoning Ordinance is hereby amended to revise and add the following subsections:

- (a) Subsection (2) is hereby amended and revised in its entirety to read as follows:
- "(2) Institutional small (I-1), institutional large (I-2), general office (GO), light commercial (C-1), medium commercial (C-2), and heavy commercial (C-3) non-residential properties located within the historic district as defined in section 14.02.031 shall have a minimum of sixty (60) percent front facade masonry and fifty (50) percent overall facade masonry. Percent calculations are based on total exterior facades excluding window and door

openings. Masonry is considered stone, brick, or cement stucco and excludes cementitious planking."

- (b) Subsections (3) and (4) are hereby added to read as follows:
- "(3) Light Industrial (IN-1) and Heavy Industrial (IN-2) non-residential properties located within the historic district as defined in <u>section 14.02.031</u> shall have a minimum of forty (40) percent front facade masonry. Percent calculations are based on total exterior facades excluding window and door openings. Masonry is considered stone, brick, or cement stucco and excludes cementitious planking.
- (4) On approval by the commission, NB and DB lots having approximately 5,750 square feet of lot area or less may request approval of reduced setbacks from one or more of the setback requirements for the zoning district. The commission shall consider the lot uses to determine whether reduction of the setback requirements is appropriate. Upon approval of building plans, the setbacks may be not less than five-foot side yard, ten-foot rear yard, fifteen-foot street side yard setback and fifteen-foot front yard setback. Lots owned by the same person may be combined into one building site."

SECTION 10. <u>Amendment of Section 14.02.062(b)(13)(B) Single Family Attached</u> <u>Garage Standards</u>. Section 14.02.062(b)(13)(B) of the Zoning Ordinance is hereby amended in its entirety to read as follows:

- "(B) Dwelling units may have a garage face a public right-of-way (front-loaded) provided the garage does not face a collector or arterial road, the garage does not extend past the front facade of the dwelling unit, and the garage door(s) maintains an architectural theme of the unit. A dwelling unit within the same development, located across a local street, and facing an aforementioned front loaded dwelling unit, may also be front loaded.
- (i) A front-loading garage, or the area including the garage door and four (4) feet around the garage door, whichever is wider, may occupy no more than sixty-five (65) percent of the unit's linear frontage. Garage door areas that occupy fifty (50) percent or less shall include one element from the following list. Garage door areas that occupy between fifty-one (51) percent and sixty-five (65) percent shall contain at least three (3) elements from the following list:
 - a. Integrated trim or banding around the garage door.
 - b. Garage door relief detailing, including windows.
 - c. Decorative hardware including hinges and handles.
 - d. Single garage doors with a minimum ten-inch separation.
 - e. Architectural roof above the garage.
 - f. Other elements as approved by the building official."

SECTION 11. <u>Amendment of Section 14.02.064(b)(16) Multi-Family Garage Standards.</u> Section 14.02.064(b)(16) of the Zoning Ordinance is hereby amended in its entirety to read as follows:

- "(16) Garage standards.
 - (A) When visible from street rights-of-way, garages shall be located on the side or behind the rear facades of the multi-family buildings.
 - (i) Alternatively, if visible from street rights-of-way, landscaping and walls shall be provided between the garages and the street right-of-way that at minimum meets the Bufferyard Standards of Section 15.03.023.
 - (B) When provided, the minimum garage dimensions are 12-foot by 20-foot (inside dimensions) per parking space.
 - (C) Garage structures shall have the same materials and mix as facades of the primary residential structure.
 - (D) Surface parking lots located within a setback adjacent to a residential use, excluding Multi-Family 15 (MF-1) and Multi-Family 25 (MF-2), shall not be permitted.
 - (i) Alternatively, single story structures containing garage spaces may be permitted between a multi-family structure and a residential use to buffer the multi-family parking area from the residential use."

SECTION 12. <u>Amendment of Section 14.04.002(a) Nonconforming Structures.</u> Section 14.04.002(a) of the Zoning Ordinance is hereby amended in its entirety to read as follows:

"(a) Normal repairs and maintenance may be made to a nonconforming building or structure; provided that no structure alterations shall be made except those required by law or ordinance or those necessary for installing or enclosing required sanitary facilities, such as toilets and bathrooms. Structure alterations include, but are not limited to, façade modifications beyond normal repairs and maintenance. Façade modifications beyond normal repairs and maintenance shall conform to all regulations of the district in which the structure is located."

SECTION 13. Construction

The terms and provisions of this Ordinance shall not be construed in a manner to conflict with Chapter 211 of the Texas Local Government Code and if any term or provision of this Ordinance shall appear to conflict with any term, provision or condition of Chapter 211, such Ordinance term or provision shall be read, interpreted and construed in a manner consistent with and not in conflict with such Chapter, and, if possible, in a manner to give effect to both. The standard and accepted rules of statutory construction shall govern in construing the terms and provisions of this Ordinance.

SECTION 14. Repealing all Conflicting Ordinances

All ordinances or parts of ordinances governing zoning in force when the provisions of this Ordinance become effective which are inconsistent with or in conflict with the terms and provisions contained herein are amended only to the extent of such conflict. In the event of a conflict or inconsistency between this ordinance and any other code or ordinance of the city, the terms and provisions of this ordinance shall govern.

SECTION 15. Savings Clause

This City Council of the City of Manor, Texas hereby declares if any section, subsection, paragraph, sentence, clause, phrase, work or portion of this Ordinance is declared invalid, or unconstitutional, by a court of competent jurisdiction, that, in such event that it would have passed and ordained any and all remaining portions of this ordinance without the inclusion of that portion or portions which may be so found to be unconstitutional or invalid, and declares that its intent is to make no portion of this Ordinance dependent upon the validity of any portion thereof, and that all said remaining portions shall continue in full force and effect.

SECTION 16. Severability

If any provision of this Ordinance or the application of any provision to any person or circumstance is held invalid, the invalidity shall not affect other provisions or applications of the ordinance which can be given effect without the invalid provision or application, and to this end the provisions of this Ordinance are declared to be severable.

SECTION 17. Open Meetings

It is hereby officially found and determined that the meeting at which this Ordinance is passed was open to the public as required and that public notice of the time, place and purpose of said meeting was given as required by the Open Meetings Act, Chapter 551 of the Texas Government Code.

SECTION 18. Effective Date

This Ordinance shall take effect immediately from and after its passage and publication in accordance with the provisions of Chapter 52 of the Texas Local Government Code.

PASSED AND APPROVED on First Reading this the	day of	2022
FINALLY PASSED AND APPROVED on this the	day of	2022

THE CITY OF MANOR, TEXAS

Dr. Christopher Harvey, Mayor

ATTEST:

Lluvia T. Almaraz, TRMC City Secretary

Zoning Code Amendments

Section 3

- Clarified that the definition for "Church or rectory" is the same as "Religious Assembly"
- Added in "Construction and Equipment Sales, minor" that electrical, plumbing, and HVAC sales are included
- Added definitions for Drive Aisle and Drive Aisle, Major
- Clarified that the definition for "Dwelling (single-family attached) is the same as Townhouse
- Added in "Religious Assembly" definition that education facilities, community recreation, daycare facilities, and park facilities are excluded as principle uses.

Section 4

- Removed from the Single Family Attached conditions the standard that Townhome areas within MF-1 or MF-2 zoned area be at the TH density of 12 units acre.
 - If a property is provided MF-1 (15 units/acre) or MF-2 (25 units/acre) then Townhomes built in those zoning districts could also be at that density rather than 12 units/acre

Section 5

- Increased MF-2 to 4-stories
- Increased maximum height to 55'
 - Was 3-stories and 45'

Section 6

- Added "Offices, Showroom" as a permitted use in C-2
 - It's primarily a retail, sales tax generating use so would appropriate in C-2. It had just been in C-3 and IN-1

Section 7

- Specified the residential districts that "Office, Warehouses" must be located 600' or further away from.
 - Had been all residential districts. Now MF-1 and MF-2 are excluded and can be within 600' of an Office, Warehouse

Section 8

- Increased C-1 Light Commercial to 60' to match C-2 and C-3
 - o Had been 45'

Section 9

- Pulled IN-1 and IN-2 out of the section with other non-residential uses that provided for
 masonry and created a separate section to provide masonry standards that are specific for IN-1
 and IN-2 uses. This was set at 40% of the front façade, when we can enforce it.
 - It had been 60% and 50% overall, which on large 100,000 sf or larger industrial buildings is not necessary

- Added a new section that allows for NB and C-1 lots that are 5,750 sf (standard lot size in the older part of the city) to reduce their setbacks via Planning Commission approval.
 - This is already allowed for in residential districts but allowing it for NB and C-1 will help make development in the older part of the city easier for commercial projects

Section 10

- Updated the garage standards for Single Family attached (Townhomes)
 - The front façade garage percentage had been capped at 40%, but it was changed to mirror what is permitted for Single Family detached homes that allows them to go up to 65% with additional architectural detailing

Section 11

- Updated garage standards for Multi-Family (MF-1 and MF-2) to not make a certain percentage of the parking mandatory garage spaces.
 - The update provides mitigations IF garages are required, like bufferyards if they face a
 public right of way, minimum dimensions, and that single story detached garage
 structures can be an additional buffer to other residential uses
 - Prior code had 50% of the number of units had to be garage spaces and 50% of those had to be incorporated into the principle structure(s). For example, a 300 unit project would need 150 garage spaces and of that 75 had to be within the multi-family buildings themselves.

Section 12

 Updated the Nonconforming Structures sections to better clarify that modifying facades beyond normal maintenance requires the façade to meet our masonry standards, when we can enforce them.



AGENDA ITEM SUMMARY FORM

PROPOSED MEETING DATE: April 13, 2022

PREPARED BY: Scott Dunlop, Interim City Manager

DEPARTMENT: Development Services

AGENDA ITEM DESCRIPTION:

Consideration, discussion, and possible action to approve the minutes of March 9, 2022, P&Z Commission Regular Meeting.

BACKGROUND/SUMMARY:

LEGAL REVIEW: Not Applicable

FISCAL IMPACT: No PRESENTATION: No ATTACHMENTS: Yes

• March 9, 2022, P&Z Commission Regular Session Minutes

STAFF RECOMMENDATION:

It is the City Staff's recommendation that the Planning and Zoning Commission approve the minutes of the March 9, 2022, P&Z Commission Regular Meeting.

PLANNING & ZONING COMMISSION: Recommend Approval Disapproval None



PLANNING AND ZONING COMMISSION REGULAR SESSION MINUTES MARCH 9, 2022

PRESENT:

COMMISSIONERS:

Julie Leonard, Chair, Place 1 (Absent) Anthony Butler, Place 2 Cresandra Hardeman, Place 3 Prince John Chavis, Place 4 Vacant, Place 5 Cecil Meyer, Place 6 Lakesha Small, Vice Chair, Place 7

CITY STAFF:

Scott Dunlop, Interim City Manager Mandy Miller, Administrative Assistant

CALL TO ORDER AND ANNOUNCE A QUORUM IS PRESENT

With a quorum of the Planning and Zoning (P&Z) Commission present, the regular session of the Manor P&Z Commission was called to order by Vice Chair Small at 6:32 p.m. on Wednesday, March 9, 2022, in the Council Chambers of the Manor City Hall, 105 E. Eggleston St., Manor, Texas.

PUBLIC COMMENTS

Audrey Tiger, 16412 Christine Garza Dr., Manor, Texas, submitted a speaker card and spoke during public comments. Ms. Garza stated that she has been researching the Wilbarger Creek Watershed and the risks of flooding in Manor, specifically areas in and around Shadowglen. Ms. Tiger found an analysis done by Texas Water Development Board, City of Pflugerville, and Bastrop County that studied the impact of development on the Wilbarger Creek area. Ms. Tiger expressed her rising concerns after reading the study and urged the P&Z Commission to explore ways to play a part in easing and preventing negative effects of development.

Robert Battaile, 502 E. Eggleston, Unite A, Manor, Texas, submitted a speaker card and spoke during public comments. Mr. Battaile thanked the P&Z Commission for the work they do for the community. Mr. Battaile expressed his desire to see the City of Manor obtain and use more land for parks. Mr. Battaile expressed his concerns for available land within the city due to development if immediate action is not taken soon to secure land.

PUBLIC HEARING

1. Conduct a public hearing on a Rezoning Application for Manor Commons East for a Planned Unit Development Amendment for 149.247 acres, more or less, out of the Greenbury Gates Survey No. 63, Abstract 315, and being located near the intersection of US Hwy 290 and N. FM 973, Manor, TX. Applicant: LIQUE Engineers Owner: Ahmed Jafferally

The City staff recommended that the P&Z Commission conduct a public hearing.

Vice Chair Small opened the public hearing.

Interim City Manager Dunlop gave background information on the Manor Commons East PUD, location, and the types of uses the applicant requested to amend.

Ahmed H. Jafferally, 9315 Spring Cypress Rd., Suite A, Spring, Texas, submitted a speaker card in support of this item: however, he did not wish to speak.

Juan Rodriguez, 816 Camaron St., Suite 110, San Antonio, Texas, submitted a speaker card in support of this item: however, he did not wish to speak.

Robert Battaile, 502 E. Eggleston, Unite A, Manor, Texas, submitted a speaker card to speak in opposition of this item. Mr. Battaile stated that he wanted the developer to consider allotting more acreage for parkland use. Mr. Battaile expressed his thoughts on more appropriate uses for the land at this location.

MOTION: Upon a motion made by Commissioner Chavis and Seconded by Commissioner Meyer to close the public hearing.

There was no further discussion.

Motion to close carried 5-0

2. Conduct a public hearing on a Short Form Final Plat for the Manor K-8 Subdivision, one (1) lot on 40.00 acres, more or less, and being located near the intersection of N. FM 973 and Shadowglen Trace, Manor, TX. Applicant: Civilitude LLC. Owner: Manor Independent School District

The City staff recommended that the P&Z Commission conduct a public hearing.

Vice Chair Small opened the public hearing.

Interim City Manager Dunlop gave background information on the Manor K-8 Subdivision, its location and the plans and permits that have been submitted to the city.

Discussion was held by the Commission regarding traffic, road changes purposed for the area, and funding sources for the needed changes.

MOTION: Upon a motion made by Commissioner Chavis and Seconded by Commissioner Butler to close the public hearing.

There was no further discussion.

Motion to close carried 5-0

3. Conduct a public hearing on a Concept Plan for the Palomino Subdivision, one hundred eighteen (118) lots on 50.34 acres more or less, and being located near the intersection of N. FM 973 and Johnson Road, Manor, TX. Applicant: BGE, Inc. Owner: DR Horton.

The City staff recommended that the P&Z Commission conduct a public hearing.

Vice Chair Small opened the public hearing.

Interim City Manager Dunlop gave background information and location of the Palomino Subdivision. This subdivision was previously approved by Manor P&Z Commission and Manor City Council. Mr. Dunlop explained the reason behind this item reappearing on the agenda was due to changes in federal statue law that effected wetlands and navigable water causing a modification need to 14 lots within the subdivision.

Robert Battaile, 502 E. Eggleston, Unite A, Manor, Texas, submitted a speaker card to speak in opposition of this item. Mr. Battaile expressed is dislike with the parklands being in small sections and only appear to be retention ponds throughout the property. He explained he would like to see the parkland areas in one combined area and located closer to the major throughfares.

MOTION: Upon a motion made by Commissioner Meyer and Seconded by Commissioner Chavis to close the public hearing.

There was no further discussion.

Motion to close carried 5-0

CONSENT AGENDA

- 4. Consideration, discussion, and possible action to approve the Planning and Zoning Commission Minutes.
 - January 12, 2022, P&Z Commission Regular Session
 - February 9, 2022, P&Z Commission Regular Session

MOTION: Upon a motion made by Commissioner Meyer and Seconded by Commissioner Butler to approve the consent agenda.

There was no further discussion.

Motion to approve carried 5-0

REGULAR AGENDA

5. Consideration, discussion, and possible action on a Rezoning Application for Manor Commons East for a Planned Unit Development Amendment for 149.247 acres, more or less, out of the Greenbury Gates Survey No. 63, Abstract 315, and being located near the intersection of US Hwy 290 and N. FM 973, Manor, TX. Applicant: LIQUE Engineers. Owner: Ahmed Jafferally.

The City staff recommended that the Planning and Zoning Commission approve the Rezoning Application for Manor Commons East for a Planned Unit Development Amendment for 149.247 acres, more or less, out of the Greenbury Gates Survey No. 63, Abstract 315, and being located near the intersection of US Hwy 290 and N. FM 973, Manor, TX.

Ahmed H. Jafferally, 9315 Spring Cypress Rd., Suite A, Spring, Texas, submitted a speaker card in support of this item: however, he did not wish to speak.

Juan Rodriguez, 816 Camaron St., Suite 110, San Antonio, Texas, submitted a speaker card in support of this item: however, he did not wish to speak.

Discussion was held by the Commission regarding the current zoning and changes proposed by the applicant and perceived development plans if zoning change approved.

Robert Battaile, 502 E. Eggleston, Unite A, Manor, Texas, addressed the Commission and requested for this item to be postponed until next meeting.

MOTION: Upon a motion made by Commissioner Meyer and Seconded by Commissioner Chavis to approve the rezoning application for Manor Commons East for a Planned Unit Development Amendment for 149.247 acres, more or less, out of the Greenbury Gates Survey No. 63, Abstract 315, and being located near the intersection of US Hwy 290 and N. FM 973, Manor, TX.

There was no further discussion.

Motion to approve carried 5-0

6. Consideration, discussion, and possible action on a Short Form Final Plat for the Manor K-8 Subdivision, one (1) lot on 40.00 acres, more or less, and being located near the intersection of N. FM 973 and Shadowglen Trace, Manor, TX. Applicant: Civilitude LLC. Owner: Manor Independent School District.

The City staff recommended that the Planning and Zoning Commission approve the Short Form Final Plat for the Manor K-8 Subdivision, one (1) lot on 40.00 acres, more or less, and being located near the intersection of N. FM 973 and Shadowglen Trace, Manor, TX.

MOTION: Upon a motion made by Commissioner Meyer and Seconded by Commissioner Chavis to approve the Short Form Final Plat for the Manor K-8 Subdivision, one (1) lot on 40.00 acres, more or less, and being located near the intersection of N. FM 973 and Shadowglen Trace, Manor, TX. Applicant: Civilitude LLC. Owner: Manor Independent School District.

There was no further discussion.

Motion to approve carried 5-0

7. Consideration, discussion, and possible action on a Concept Plan for the Palomino Subdivision, one hundred eighteen (118) lots on 50.34 acres more or less, and being located near the intersection of N. FM 973 and Johnson Road, Manor, TX. Applicant: BGE, Inc. Owner: DR Horton.

The City staff recommended that the Planning and Zoning Commission approve the Concept Plan for the Palomino Subdivision, one hundred eighteen (118) lots on 50.34 acres more or less, and being located near the intersection of N. FM 973 and Johnson Road, Manor, TX.

Discussion was held by the Commission regarding the zoning of the Palomino Subdivision.

Robert Battaile, 502 E. Eggleston, Unite A, Manor, Texas, suggested that commercial zoned lots be made to set aside land designated to park use.

Discussion was held by the Commission regarding the priorly approved items associated with the Palomino Subdivision. Interim City Manager clarified the Palomino Subdivision set aside more parkland than required.

MOTION: Upon a motion made by Commissioner Butler and Seconded by Commissioner Hardeman to approve the Concept Plan for the Palomino Subdivision, one hundred eighteen (118) lots on 50.34 acres more or less, and being located near the intersection of N. FM 973 and Johnson Road, Manor, TX.

There was no further discussion.

Motion to approve carried 5-0

8. Consideration, discussion, and possible action on a Final Plat for the Palomino Commercial Subdivision, one (1) lot on 3.001 acres more or less, and being located near the intersection of N. FM 973 and Johnson Road, Manor, TX. Applicant: Phol Partners. Owner: Ed Wolf.

The City staff recommended that the Planning and Zoning Commission approve the Final Plat for the Palomino Commercial Subdivision, one (1) lot on 3.001 acres more or less, and being located near the intersection of N. FM 973 and Johnson Road, Manor, TX.

Discussion was held by the Commission regarding current zoning of the Palomino Commercial Subdivision. It was clarified that the zoning is currently C-2 Medium Commercial.

MOTION: Upon a motion made by Commissioner Chavis and Seconded by Commissioner Butler to approve the Final Plat for the Palomino Commercial Subdivision, one (1) lot on 3.001 acres more or less, and being located near the intersection of N. FM 973 and Johnson Road, Manor, TX.

There was no further discussion.

Motion to approve carried 5-0

9. Consideration, discussion, and possible action on a Final Plat for the 9910 Hill Lane Subdivision, one (1) lot on 24.435 acres more or less, and being located at 9910 Hill Lane, Manor, TX. Applicant: Kimley-Horn. Owner: Rangewater Real Estate LLC.

The City staff recommended that the Planning and Zoning Commission approve the Final Plat for the 9910 Hill Lane Subdivision, one (1) lot on 24.435 acres more or less, and being located at 9910 Hill Lane, Manor, TX.

Interim City Manager gave background information on the 9910 Hill Lane Subdivision.

MOTION: Upon a motion made by Commissioner Meyer and Seconded by Commissioner Hardeman to approve the Final Plat for the 9910 Hill Lane Subdivision, one (1) lot on 24.435 acres more or less, and being located at 9910 Hill Lane, Manor, TX.

There was no further discussion.

Motion to approve carried 5-0

10. Consideration, discussion, and possible action on a Final Plat for the Manor Heights Subdivision, Phase 3 Section 2, one hundred and fifty lots (150) on 41.16 acres, more or less, and being located near the intersection of US Hwy 290 and Old Kimbro Road, Manor, TX. Applicant: Kimley-Horn and Associates, Inc. Owner: Forestar (USA) Real Estate Group, Inc.

The City staff recommended that the Planning and Zoning Commission approve the Final Plat for the Manor Heights Subdivision, Phase 3 Section 2, one hundred and fifty lots (150) on 41.16 acres, more or less, and being located near the intersection of US Hwy 290 and Old Kimbro Road, Manor, TX.

Interim City Manager gave background information on the plat for the Manor Heights Subdivision.

MOTION:

Upon a motion made by Commissioner Butler and Seconded by Commissioner Meyer to approve the Final Plat for the Manor Heights Subdivision, Phase 3 Section 2, one hundred and fifty lots (150) on 41.16 acres, more or less, and being located near the intersection of US Hwy 290 and Old Kimbro Road, Manor, TX.

There was no further discussion.

Motion to approve carried 5-0

ADJOURNMENT

The Regular Session of the Manor Planning and Zoning Commission adjourned at 7:22 p.m. on Wednesday, March 9, 2022.

These minutes approved by the P&Z Commission on the 13th day of April 2022. (Audio Recording Archived)

APPROVED:	
Julie Leonard	
Chairperson	
ATTEST:	
Mandy Miller	
Administrative Assistant	



AGENDA ITEM SUMMARY FORM

PROPOSED MEETING DATE: April 13, 2022

PREPARED BY: Scott Dunlop, Interim City Manager

DEPARTMENT: Administration

AGENDA ITEM DESCRIPTION:

Consideration, discussion, and possible action on a Rezoning Application for 0.198 acres, more or less, Lot 5 and West ½ of Lot 4, Block 9, A.E. Lane Addition, and being located at 109 West Lane Avenue, Manor, TX from Single Family Suburban (SF-1) to Neighborhood Business (NB).

Applicant: Wenkai Chen

Owner: Wenkai Chen

BACKGROUND/SUMMARY:

This property is located at the intersection of N. Caldwell St and W. Lane Ave, and it takes access from those two streets. It is located behind the Chamber of Commerce and other business on W. Murry Ave that are zoned C-1 and across W. Lane Ave from 709 N. Lexington (Bloor House) which is zoned NB. The properties to the east and west are zoned SF-1 Single Family. Typically, commercial zoning, C-1 or NB, is promoted along properties that directly access from Murray or Lexington as those are main roads and TxDOT ROW. This request would bring commercial zoning more into the residential neighborhood that directly abuts those commercial rights-of-way. Non-residential zoning requests not along Murray, Lexington, or in the downtown area have typically not been supported

LEGAL REVIEW: Not Applicable

FISCAL IMPACT: No PRESENTATION: No ATTACHMENTS: Yes

- Map
- Notice
- Labels

STAFF RECOMMENDATION:

It is City Staff's recommendation that the Planning and Zoning Commission deny a Rezoning Application for 0.198 acres, more or less, Lot 5 and West ½ of Lot 4, Block 9, A.E. Lane Addition, and being located at 109 West Lane Avenue, Manor, TX from Single Family Suburban (SF-1) to Neighborhood Business (NB).

PLANNING & ZONING COMMISSION: Recommend Approval Disapproval None

February 14, 2022

City of Manor Development Services Department Attn: Mr. Scott Dunlop, Director 105 E. Eggleston Street Manor, Texas 78653

Re: 109 W Lane, Manor TX 78653 - Rezoning

Dear Mr. Dunlop,


The subject property 109 W Lane, Manor TX 78653 is currently zoned as Single Family Residential (R-1). Requesting rezone the property to Neighborhood Business (NB).

Physical and Natural Features:

The subject property is currently under remodel and expected to be completed in March 2022 as R-1. The property is a one story 1525 sqft single family residential with 3 bedrooms, 1 ADA accessible bathroom and three car parking spaces facing W Lane Ave. The lot size is 8625 sqft and locates at the intersection of W Lane Ave and N Caldwell St.

Surrounding Properties:

The property is immediately adjacent with a C-1 property on north and a NB property on south. There are plenty of C-1 and NB properties in the surrounding area.



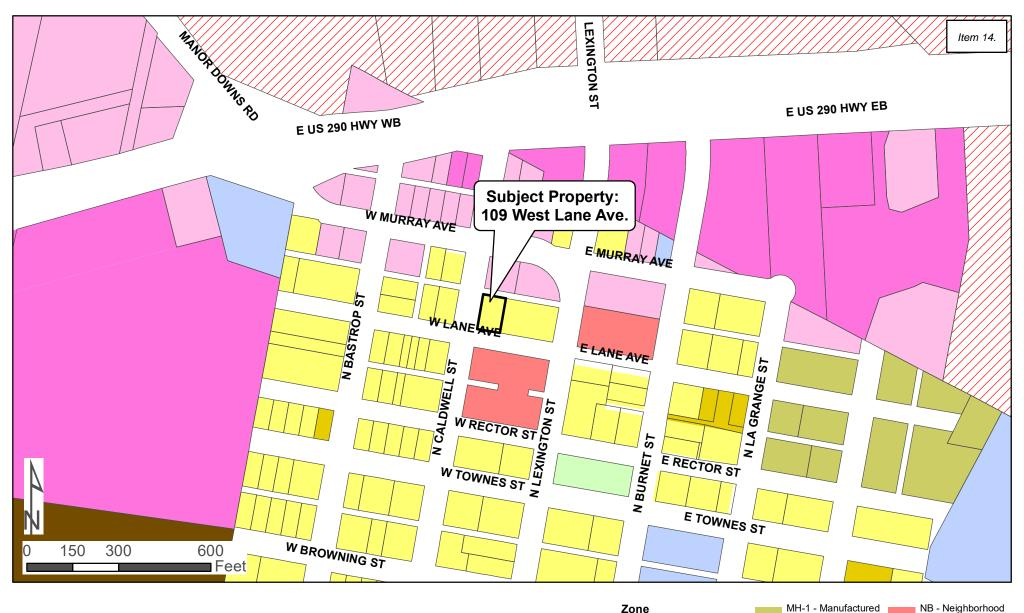
Subject Property:109 W Lane, Manor TX 78653

Proposed zoning:

We are requesting rezone the property to NB in support the growth of Manor TX.

Respectfully,

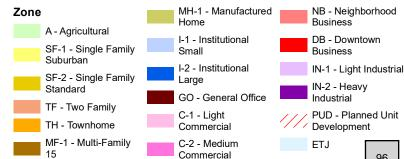
Wenkai Chen Owner of the property





Current: Single Family Suburban (SF-1)

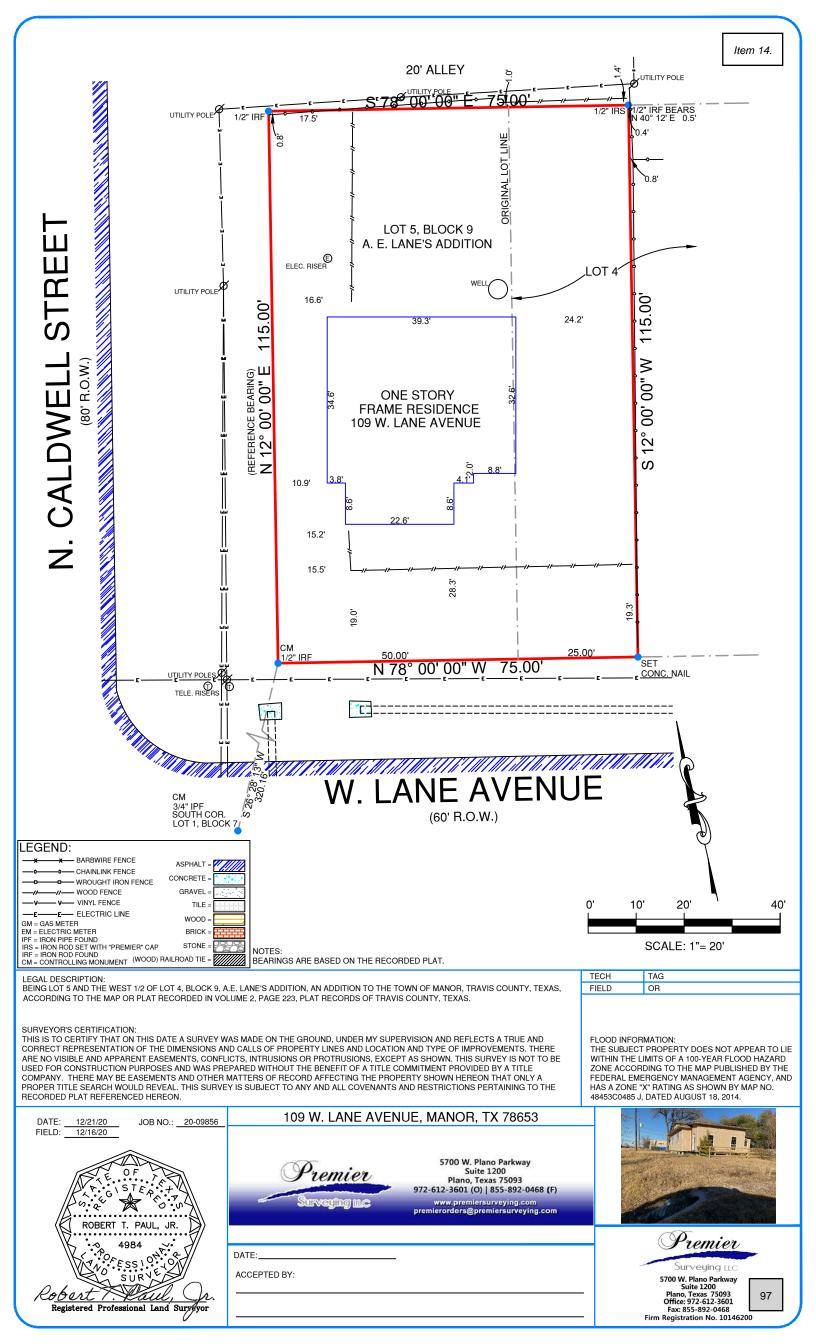
Proposed: Neighborhood Business (NB)



C-3 - Heavy Commercial

MF-2 - Multi-Family

96





March 31, 2022

City of Manor Development Services

Notification for a Rezoning Application

Case Number: 2022-P-1414-ZO Case Manager: Scott Dunlop

Contact: sdunlop@cityofmanor.org - 512-215-8262

The City of Manor Planning and Zoning Commission and City Council will be conducting regularly scheduled meetings for the purpose of considering and acting upon on a Rezoning Application for 0.198 acres, more or less, and being located at 109 West Lane Avenue, Manor, TX. The request will be posted on the agenda as follows:

<u>Public Hearing</u>: Conduct a public hearing on a Rezoning Application for 0.198 acres, more or less, Lot 5 and West ½ of Lot 4, Block 9, A.E. Lane Addition, and being located at 109 West Lane Avenue, Manor, TX from Single Family Suburban (SF-1) to Neighborhood Business (NB).

Applicant: Wenkai Chen Owner: Wenkai Chen

The Planning and Zoning Commission will meet at 6:30PM on April 13, 2022 at 105 East Eggleston Street in the City Hall Council Chambers.

The City Council will meet at 7:00PM on April 20, 2022 at 105 East Eggleston Street in the City Hall Council Chambers.

You are being notified because you own property within 300 feet of the property for which this Rezoning Application has been filed. Comments may also be addressed to the email address or phone number above. Any communications received will be made available to the Commissioners and Council Members during the discussion of this item.

Item 14.

ELIZONDO ROLANDO 54 REGINA DR TAYLOR , TX 76574-5222

SALMELA PATRICIA 101 W MURRAY ST MANOR , TX 78653-4141

WILLIAMS EARLENE 809 CALDWELL ST MANOR , TX 78653-3318

LUNA BENITA GONZALEZ 802 N BASTROP ST MANOR , TX 78653-5430

709 LEXINGTON LLC 3571 FAR WEST BLVD #244 AUSTIN, TX 78731-3064

SHAW HUGHIE L & RUBY L 703 CALDWELL ST MANOR, TX 78653-3356 NASH HIAWATH JR & RUBY M 900 CALDWELL ST MANOR, TX 78653-3317

JUAREZ MARIO 3401 BRATTON RIDGE CROSSING AUSTIN, TX 78728-3677

> GARCIA EDWARD PO BOX 452 MANOR , TX 78653-0452

SEPECO PO BOX 170309 AUSTIN , TX 78717-0019

LANE & RECTOR STREET
PARTNERSHIP
PO BOX 170309
AUSTIN , TX 78717-0019

JONSE JOHN A & MA

DBA JONSE INSURANCE AGENCY

14311 BOIS D ARC LN

MANOR , TX 78653-3811

BRYANT-WILLIAMS EVELYN MARIE &
JAMES W WILLIAMS
PO BOX 12
MANOR , TX 78653-0012

GOSEY BOBBY AND SHELDON LIVING
TRUST
7300 GILBERT RD
MANOR, TX 78653-5083

TREJO GERARDO &
JENNIFER I BARAHONA DE TREJO
801 CALDWELL ST
MANOR, TX 78653-3318

JACKSON BONNIE & VSYNTHIA %LENA MCCOY PO BOX 985 MANOR, TX 78653-0985



AGENDA ITEM SUMMARY FORM

PROPOSED MEETING DATE: April 13, 2022

PREPARED BY: Scott Dunlop, Interim City Manager

DEPARTMENT: Administration

AGENDA ITEM DESCRIPTION:

Consideration, discussion, and possible action on a Rezoning Application for 10.945 acres, more or less, out of the AC Caldwell Survey No. 52, Abstract No. 154, and being located at 15001 US Hwy 290 E, Manor, TX from Agricultural (A) to Medium Commercial (C-2).

Applicant: Duque States, LLC

Owner: Duque States, LLC BACKGROUND/SUMMARY:

This property was annexed in 2017 and received the default zoning of Agricultural (A) when the annexation was approved. The owner is requesting C-2 Medium Commercial which most of the commercial property along US 290 are zoned.

LEGAL REVIEW: Not Applicable

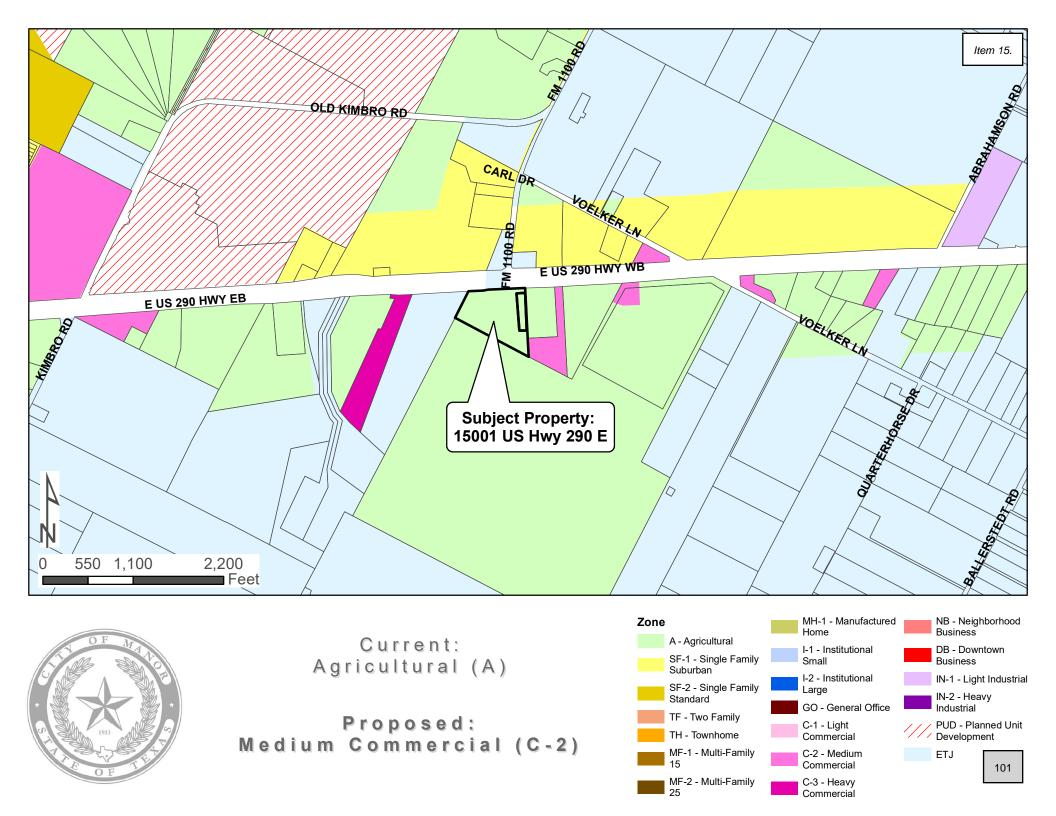
FISCAL IMPACT: No PRESENTATION: No ATTACHMENTS: Yes

- Map
- Notice
- Label

STAFF RECOMMENDATION:

It is City Staff's recommendation that the Planning and Zoning Commission approve a Rezoning Application for 10.945 acres, more or less, out of the AC Caldwell Survey No. 52, Abstract No. 154, and being located at 15001 US Hwy 290 E, Manor, TX from Agricultural (A) to Medium Commercial (C-2).

PLANNING & ZONING COMMISSION: Recommend Approval Disapproval None





March 31, 2022

City of Manor Development Services

Notification for a Rezoning Application

Case Number: 2022-P-1415-ZO Case Manager: Scott Dunlop

Contact: sdunlop@cityofmanor.org - 512-215-8262

The City of Manor Planning and Zoning Commission and City Council will be conducting regularly scheduled meetings for the purpose of considering and acting upon on a Rezoning Application for 10.945 acres, more or less, and being located at 15001 US Hwy 290 E, Manor, TX. The request will be posted on the agenda as follows:

<u>Public Hearing</u>: Conduct a public hearing on a Rezoning Application for 10.945 acres, more or less, out of the AC Caldwell Survey No. 52, Abstract No. 154, and being located at 15001 US Hwy 290 E, Manor, TX from Agricultural (A) to Medium Commercial (C-2).

Applicant: Duque States, LLC Owner: Duque States, LLC

The Planning and Zoning Commission will meet at 6:30PM on April 13, 2022 at 105 East Eggleston Street in the City Hall Council Chambers.

The City Council will meet at 7:00PM on April 20, 2022 at 105 East Eggleston Street in the City Hall Council Chambers.

You are being notified because you own property within 300 feet of the property for which this Rezoning Application has been filed. Comments may also be addressed to the email address or phone number above. Any communications received will be made available to the Commissioners and Council Members during the discussion of this item.

Item 15.

MB & MS Enterprises Inc PO Box 82653 Austin TX 78708-2653

JKR Realty Partners LLC 11215 S IH 35 Ste 120 Austin TX 78747-1864

Herbert Guy Purtle 13105 FM 1100 Manor TX 78653-4528 Krantz Properties LLC % Krantz Enterprises 14807 US Highway 290 E Manor TX 78653-4513

DINH Chau & ANH Kim Pham 1201 Porterfield Dr Austin TX 78753-1617

> Terry Lee Schultz 15201 Voelker Ln Manor TX 78653-4521

Centex Materials LLC 3019 Alvin Devane Blvd Ste 100 Austin TX 78741-7419

> Ynacio & Rosa Tabarez 1221 Meadgreen Dr Austin TX 78758-4712

16



AGENDA ITEM SUMMARY FORM

PROPOSED MEETING DATE: April 13, 2022

PREPARED BY: Scott Dunlop, Interim City Manager

DEPARTMENT: Administration

AGENDA ITEM DESCRIPTION:

Consideration, discussion, and possible action on a Rezoning Application for 6.533 acres, more or less, Town of Manor, Block 15, Lots 6-10, Block 17, Lots 1-10, Block 18, Lots 1-10, Block 19, Lots 1-10, Block 20, Lots 1-5, Block 74, Lots 1-5, and 0.397 acres out of the James Manor Survey No. 40, Abstract 546, and being located near the intersection of N. LaGrange Street and East Lane Avenue, Manor, TX from Manufactured Home (MH-1), Light Commercial (C-1), and Single Family Suburban (SF-1) to Townhome (TH).

Applicant: BGE, Inc.

Owner: Lane Ave Development, LLC

BACKGROUND/SUMMARY:

These lots total up to about 6.5 acres and are mostly zoned MH-1 Manufactured Home with 1 block of C-1 Light Commercial and 1 block of SF-1 Single Family. Half the area does not have streets constructed within the ROW areas so those lots never had developed properties. The N. San Marcos ROW extends N-S through the property but there is no roadway constructed there currently, so the access to these lots would be from East Lane Ave and East Rector Street. There is a request before the City Council to purchase the ROW within the development area to make 1 contiguous tract to develop. Presently they are proposing 70 – 80 townhome units.

LEGAL REVIEW: Not Applicable

FISCAL IMPACT: No PRESENTATION: No ATTACHMENTS: Yes

- Map
- Notice
- Labels

STAFF RECOMMENDATION:

It is City Staff's recommendation that the Planning and Zoning Commission approve a Rezoning Application for 6.533 acres, more or less, Town of Manor, Block 15, Lots 6-10, Block 17, Lots 1-10, Block 18, Lots 1-10, Block 19, Lots 1-10, Block 20, Lots 1-5, Block 74, Lots 1-5, and 0.397 acres out of the James Manor Survey No. 40, Abstract 546, and being located near the intersection of N. LaGrange Street and East Lane Avenue, Manor, TX from Manufactured Home (MH-1), Light Commercial (C-1), and Single Family Suburban (SF-1) to Townhome (TH).

PLANNING & ZONING COMMISSION: Recommend Approval Disapproval None



February 24, 2022

City of Manor – Development Services Rezoning 105 E. Eggleston Street Manor, Texas 78653

Re: Rezoning Letter of Intent

6.533 ac Manor Townhome Tracts

East of the intersection of North La Grange and E. Lane Avenue, Manor, Texas

This letter of intent has been prepared on behalf of Mr. David Pikoff as a part of the Rezoning efforts for the Manor Townhome Tracts in Manor, Texas. The properties are comprised of total three tracts, totaling 6.533 acres and are currently zoned:

Single Family Suburban (SF-1), Light commercial (C-1), and Manufactured Home (MH-1)

Please see attached exhibits for current zoning designations and Boundary survey.

As a part of the proposed development, the Tracts will need to be rezoned to Townhome (TH) with maximum allowed 12 units/acre. This development is located within "Old Manor" and would promote the growth of Manor and revitalization of a currently under-utilized section of an existing neighborhood. The project will provide a desirable location due to its proximity to the Manor Senior High School north of US Hwy 290, the Manor Excel High School south of the development and ease of access onto US Hwy 290. The proposed development will include the completion of roadway infrastructure within existing street right-of-way. The project will be developed in accordance with the City of Manor Code of Ordinances such that there are minimal impacts to the surrounding tracts.


Should you have any further inquiries about the intent of the development or impacts on the surrounding community, please feel free to contact me at (210)-581-3600 and mjphillips@bgeinc.com.

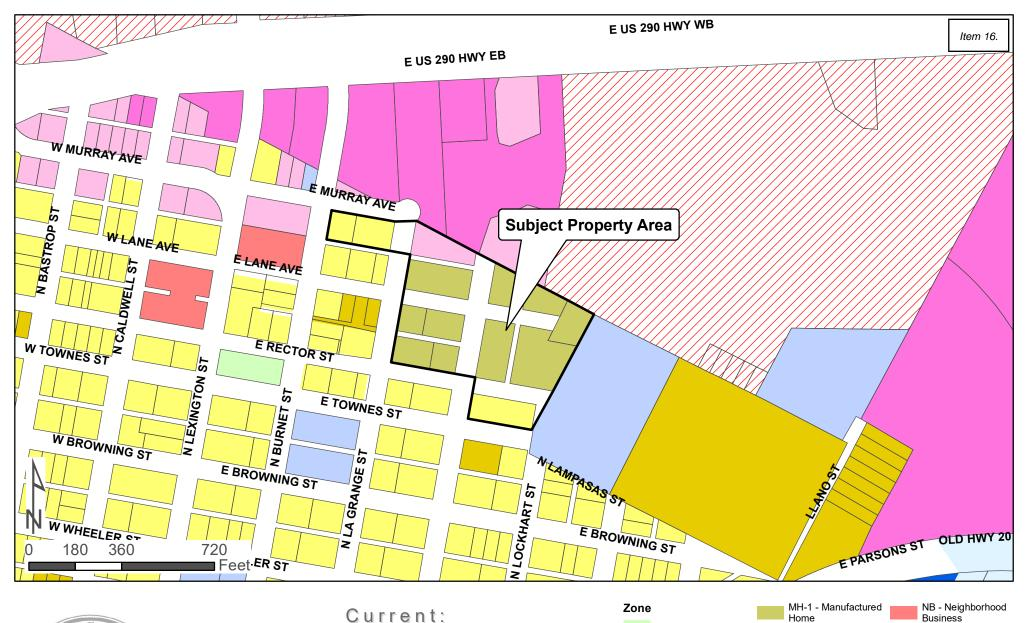
Sincerely,

Mary Jane Phillips, P.E.

BGE, Inc.

TBPE Firm #F-1046



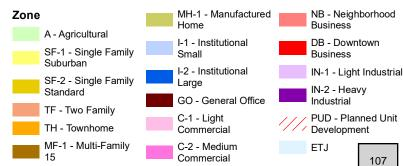




Single Family Suburban (SF-1) Light Commercial (C-1)

Manufactured Home (MH-1)

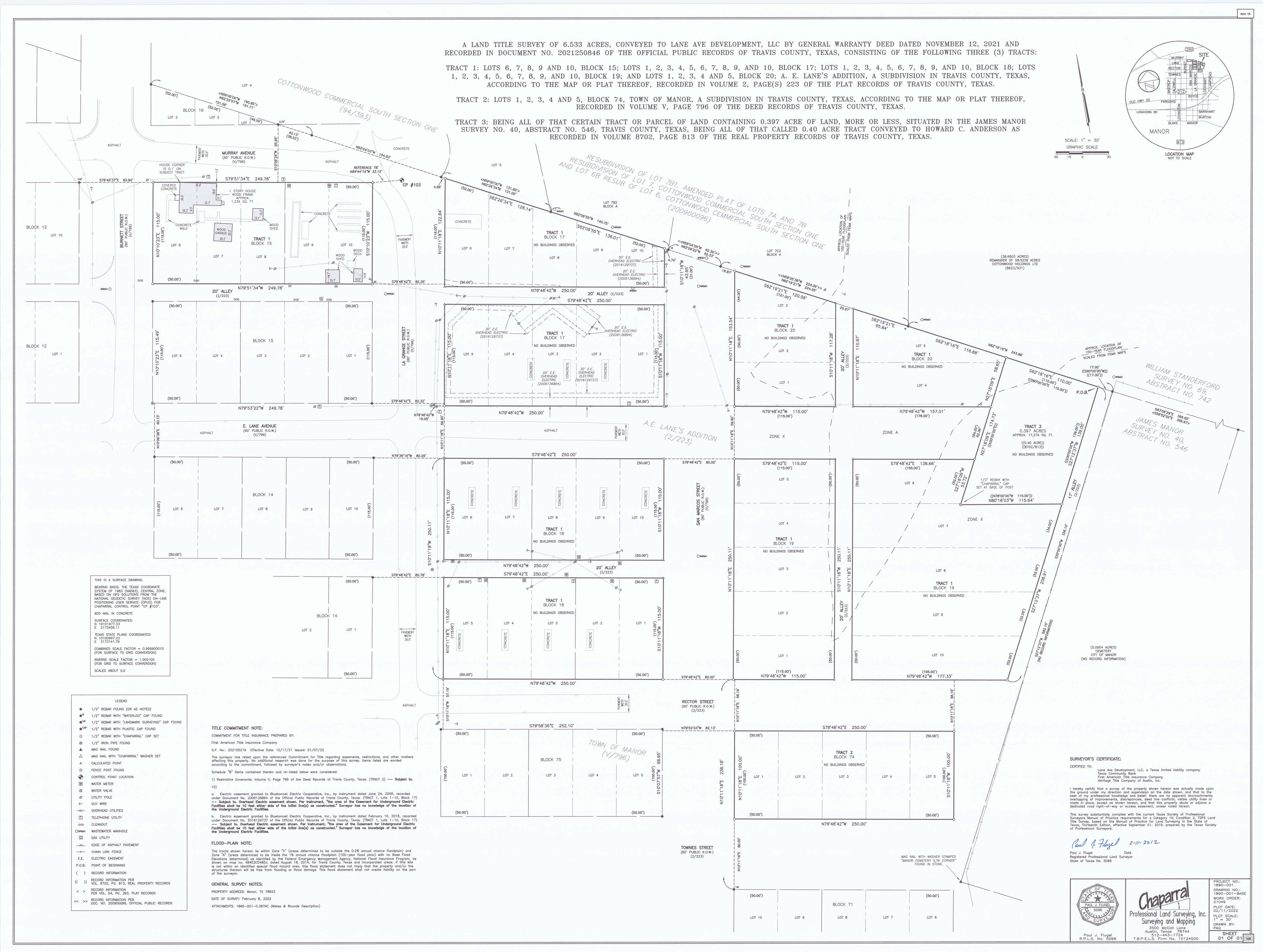
Proposed: Townhome (TH)



C-3 - Heavy

Commercial

MF-2 - Multi-Family





March 31, 2022

City of Manor Development Services

Notification for a Rezoning Application

Case Number: 2022-P-1416-ZO Case Manager: Scott Dunlop

Contact: sdunlop@cityofmanor.org - 512-215-8262

The City of Manor Planning and Zoning Commission and City Council will be conducting regularly scheduled meetings for the purpose of considering and acting upon on a Rezoning Application for 6.533 acres, more or less, and being located near the intersection of N. LaGrange Street and East Lane Avenue, Manor, TX. The request will be posted on the agenda as follows:

<u>Public Hearing</u>: Conduct a public hearing on a Rezoning Application for 6.533 acres, more or less, Town of Manor, Block 15, Lots 6-10, Block 17, Lots 1-10, Block 18, Lots 1-10, Block 19, Lots 1-10, Block 20, Lots 1-5, Block 74, Lots 1-5, and 0.397 acres out of the James Manor Survey No. 40, Abstract 546, and being located near the intersection of N. LaGrange Street and East Lane Avenue, Manor, TX from Manufactured Home (MH-1), Light Commercial (C-1), and Single Family Suburban (SF-1) to Townhome (TH).

Applicant: BGE, Inc.

Owner: Lane Ave Development, LLC

The Planning and Zoning Commission will meet at 6:30PM on April 13, 2022 at 105 East Eggleston Street in the City Hall Council Chambers.

The City Council will meet at 7:00PM on April 20, 2022 at 105 East Eggleston Street in the City Hall Council Chambers.

You are being notified because you own property within 300 feet of the property for which this Rezoning Application has been filed. Comments may also be addressed to the email address or phone number above. Any communications received will be made available to the Commissioners and Council Members during the discussion of this item.

		Item 16.
PORRAS SIMON U JR & LILLIE PO BOX 406	PORRAS MARY HELEN & IRENE P BELLMAN & BILL BELLMAN	SUAREZ JOSE JR 501 N LOCKHART ST
MANOR, TX 78653	PO BOX 807 MANOR, TX 78653	MANOR, TX 78653
ARELLANO LORENZO 21007 VERNA ST	MONTES LUIS CARLOS PONCE & XOCHITL AIDHE REYES-PONCE	LEAVITT LUMBER COMPANY INC 395 SOUTH 300 EAST
MANOR, TX 78653	305 E BROWNING ST	PO BOX 96
IVIAIVON, IX 76033	MANOR, TX 78653	KAMAS, UT 84036
KREUZER CHANEL J &	BENITES MELITON LOPEZ	SUAREZ LUIS & YOLANDA M
JOEL ANDREW KREUZER	509 N LOCKHART	8604 SHOWERS DR
301 BROWNING ST MANOR, TX 78653	MANOR, TX 78653	ELGIN, TX 78621
BAKER RICHARD & HOLLY M	CASTILLO GEORGE A & ROSALIE	MANOR UNITED METHODIST CHURCH
PO BOX 1246 MANOR, TX 78653	PO BOX 733	MARY NELL CARLSON PO BOX J
WANUK, 12 78053	MANOR, TX 78653	MANOR, TX 78653
DYE VALERIE ANN	DYE MICHAEL E	PENA ARACELI U & JUANA D JARAMILLO
PO BOX 410	1318 SHOTGUN CT	7702 MULLEN DR
MANOR, TX 78653	PFLUGERVILLE, TX 78660	AUSTIN, TX 78757
PENA ARACELI U & SAMUEL R DIAZ &	FLORES FRANCISCO JR &	RANDIG WALTER D & LOIS K
JUANA D JARAMILLO	MARILU CALDERON URESTI 9705 DALLUM DR	PO BOX 276
7702 MULLEN DR AUSTIN, TX 78757	AUSTIN, TX 78753	MANOR, TX 78653
RANDIG WALTER	DIAZ JUAN J	GONZALEZ LEOPOLDO
21154 MELBER LN #1	7017 ALBACETE LN	107 RECTOR ST
MANOR, TX 78653	ROUND ROCK, TX 78681	MANOR, TX 78653
MORENO DANIEL & RUPERTA &	DOVER OLIVER H JR & DORIS	MONDRAGON LIZETH
MIGUEL SAVALZA SOLANO	101 E RECTOR ST	PO BOX 1185
505 NORTH BURNET ST MANOR, TX 78653	MANOR, TX 78653	MANOR, TX 78653
FONSECA JOSE LUIS	BURSE NICHOLE ELIZABETH	PORTALES MARIA E
PO BOX 1081	6431 BRIDGEWATER DR	710 BURNETT DR
MANOR, TX 78653	AUSTIN, TX 78723	MANOR, TX 78653

JONES ROBERT A & BRENDA F

PO BOX 943

MANOR, TX 78653

MALDONADO ALICIA & VALDMAR

707 BURNET ST

MANOR, TX 78653

FORSYTHE WILLIAM & CAROLYN

PO BOX 139

MANOR, TX 78653

Item 16.

MEJIA MARTINIANO P & BLANCA E BLANCA E MEJIA PO BOX 1082 MANOR, TX 78653 TUMLINSON RANDALL C & FRANCES ANN TUMLINSON PO BOX 414 MANOR, TX 78653

WILLIAMS GARY M P O BOX 480 MANOR, TX 78653

GOSEY BOBBY AND SHELDON LIVING
TRUST
7300 GILBERT RD
MANOR, TX 78653

P O BOX 729 BASTROP, TX 78602 COTTONWOOD HOLDINGS LTD DWYER REALTY COMPANIES 9900 US HIGHWAY 290 E MANOR, TX 78653

KUSUM HOSPITALITY LLC 11301 US HWY 290 E MANOR, TX 78653 COUPLAND STATE BANK PO BOX 616 MCKINNEY, TX 75070 THOMASON ERIC & REBEKAH 109 E MURRAY AVE MANOR, TX 78653

GLASS RETHANN 17500B GLASS RD MANOR, TX 78653 SONIC DEVELOPMENT OF CENTRAL TEXAS
AUSTIN SONIC
PO BOX 17788
AUSTIN, TX 78760

MKR PROPERTIES LLC SERIES 11211 US HWY 290 5905 YORK BRIDGE CIR AUSTIN, TX 78749

MANOR VILLAGE CONDOMINIUMS LTD 7500 W SLAUGHTER LN APT 8207 AUSTIN, TX 78749



AGENDA ITEM SUMMARY FORM

PROPOSED MEETING DATE: April 13, 2022

PREPARED BY: Scott Dunlop, Interim City Manager

DEPARTMENT: Administration

AGENDA ITEM DESCRIPTION:

Consideration, discussion, and possible action on a Rezoning Application for 86.05 acres, more or less, out of the AC Caldwell Survey No. 52, Abstract 154, and being located at 13301 US Hwy 290 E, Manor, TX from Single Family Suburban (SF-1) to Medium Commercial (C-2), Multi-Family 25 (MF-2), and Townhome (TH).

Applicant: SEC Planning, LLC

Owner: Manor 290 OZ Real Estate, LP

BACKGROUND/SUMMARY:

The applicant is requesting to zone 32.69 acres to C-2 Medium Commercial, 20.86 acres to MF-2 Multi-Family 25, and 30.74 acres to TH Townhome. The conceptual layout includes extending Carriage Hills Drive to US 290 to intersect with Bois D'Arc. 30 acres of C-2 could potentially accommodate 200,000 – 250,000 sf of commercial space, 21 acres of MF-2 could be up to 525 units, and 31 acres of TH could be up to 372 units. This plan supports the city's request for substantial commercial acreage on US 290 and higher density residential to buffer between the commercial and single family.

LEGAL REVIEW: Not Applicable

FISCAL IMPACT: No PRESENTATION: No ATTACHMENTS: Yes

Letter of Intent

Notice

• Labels

Map

Boundary Map

STAFF RECOMMENDATION:

It is City Staff's recommendation that the Planning and Zoning Commission approve a Rezoning Application for 86.05 acres, more or less, out of the AC Caldwell Survey No. 52, Abstract 154, and being located at 13301 US Hwy 290 E, Manor, TX from Single Family Suburban (SF-1) to Medium Commercial (C-2), Multi-Family 25 (MF-2), and Townhome (TH).

PLANNING & ZONING COMMISSION: Recommend Approval Disapproval None



December 15, 2021

City of Manor Planning Department 105 E. Eggleston Street Manor, TX 78653

Re: Ginsel Tract Letter of Intent

The Ginsel tract is a 82.5 acre tract of land located within the City of Manor at the Southeast corner of the intersection of US 290 and Bois-D-Arc Rd. It is the Applicant's intent and request to rezone the entire 82.5 acres with a mix of commercial and residential offerings. Please see the included Requested Zoning Exhibit for an illustrative depiction of the requested zoning districts.


This tract is conveniently located in the eastern portion of the City with convenient access fronting U.S. Highway 290. Along with strong access from this major roadway, the property is in close proximity to planned future commercial/mixed use development to the west, while creating a transitional development to the Existing Single Family to the south. The requested rezoning request will provide employment, retail and service opportunities of a destination variety along with various housing options all with strong vehicular accessibility from U.S. 290.

Current site conditions are also favorable for the vision of a higher intensity development. The property consists of gently sloping farm lands with pockets of tree coverage and existing drainage corridors which the applicant intends to preserve to the best of their ability.

Thank you for your consideration of this zoning change request. The Applicant believes this location has the potential to help meet the housing, service, and employment goals for Manor.

Sincerely,

Gary Jueneman Sr. Project Manager



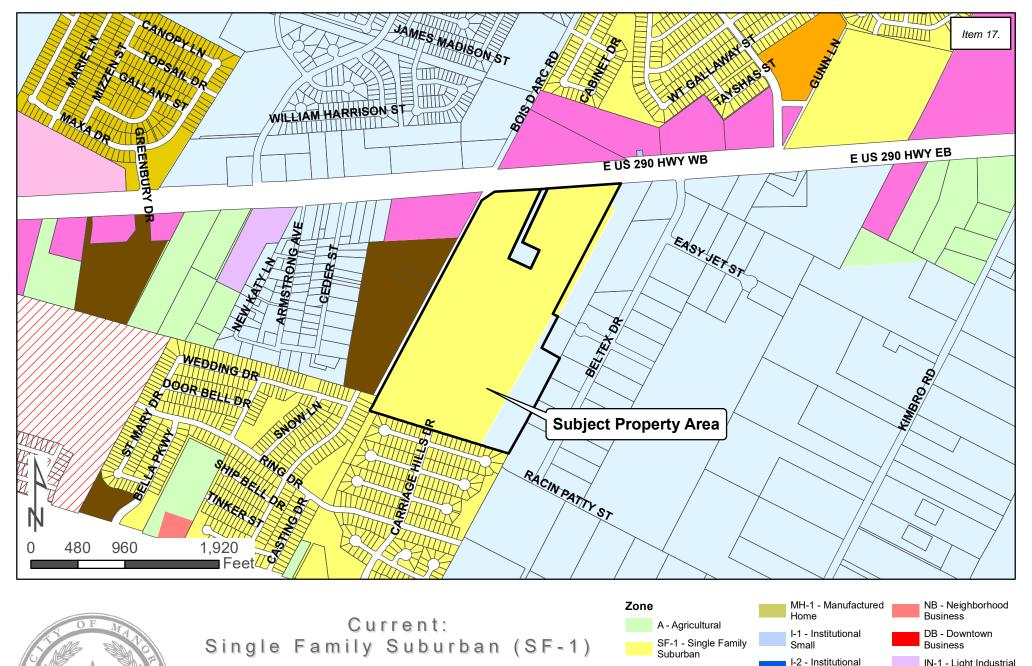


ZONING OPTION 3 GINSEL TRACT




Scale: 1" = 300'

Date: September 16, 2021 SHEET FILE: I:\210105-MAOF\Cadfiles\PLANNING\Submittals\Zoning Exhibits\Zoning Option 3.dwg





Proposed: Medium Commercial (C-2) Multi-Family 25 (MF-2) Townhome (TH)



C-2 - Medium Commercial MF-2 - Multi-Family C-3 - Heavy Commercial

IN-1 - Light Industrial IN-2 - Heavy

Industrial PUD - Planned Unit Development

ETJ 115



March 31, 2022

City of Manor Development Services

Notification for a Rezoning Application

Case Number: 2022-P-1404-ZO Case Manager: Scott Dunlop

Contact: sdunlop@cityofmanor.org - 512-215-8262

The City of Manor Planning and Zoning Commission and City Council will be conducting regularly scheduled meetings for the purpose of considering and acting upon on a Rezoning Application for 86.05 acres, more or less, and being located at 13301 US Hwy 290 E, Manor, TX. The request will be posted on the agenda as follows:

<u>Public Hearing</u>: Conduct a public hearing on a Rezoning Application for 86.05 acres, more or less, out of the AC Caldwell Survey No. 52, Abstract 154, and being located at 13301 US Hwy 290 E, Manor, TX from Single Family Suburban (SF-1) to Medium Commercial (C-2), Multi-Family 25 (MF-2), and Townhome (TH).

Applicant: SEC Planning, LLC

Owner: Manor 290 OZ Real Estate, LP

The Planning and Zoning Commission will meet at 6:30PM on April 13, 2022 at 105 East Eggleston Street in the City Hall Council Chambers.

The City Council will meet at 7:00PM on April 20, 2022 at 105 East Eggleston Street in the City Hall Council Chambers.

You are being notified because you own property within 300 feet of the property for which this Rezoning Application has been filed. Comments may also be addressed to the email address or phone number above. Any communications received will be made available to the Commissioners and Council Members during the discussion of this item.

MONTES PABLO & ANDREA MONTES 12921 CARILLON WAY MANOR, TX 78653-5194 CASTRO JOHNNY C JR &
MARIBEL CASTRO
12925 CARILLON WAY
MANOR, TX 78653-5194

PARRY BRANDON 12929 CARILLON WAY MANOR, TX 78653-5194

AROS JOE & SUSIE 12933 CARILLON WAY MANOR , TX 78653-5194 POWELL JUSTIN LEE 12937 CARILLON WAY MANOR, TX 78653-5194 BAKER KELLY ANNE PO BOX 10933 AUSTIN , TX 78766-1933

GONZALES-VALENCIA DAVID 13005 CARILLON WAY MANOR, TX 78653-5195 VU IVY & PHINGA TA 7906 ISAAC PRYOR DR AUSTIN, TX 78749-1753 ALBARRACIN STEVEN M & ZHANNA A 13016 WEDDING DR MANOR, TX 78653-5189

UPSHUR DIONNE I & RALEIGH C 13020 WEDDING MANOR , TX 78653-5189 MANOR RV PARK LLC 460 N MAIN ST STE 304 GLEN ELLYN, IL 60137-5176



AGENDA ITEM SUMMARY FORM

PROPOSED MEETING DATE: April 6, 2022

PREPARED BY: Scott Dunlop, Interim City Manager

DEPARTMENT: Administration

AGENDA ITEM DESCRIPTION:

Consideration, discussion, and possible action on a Rezoning Application for 13.224 acres, more or less, out of the James Manor Survey No. 40, Abstract No. 546, and being located near the intersection of East Parsons Street and Bastrop Street, Manor, TX from Light Commercial (C-1) to Multi-Family 25 (MF-2).

Applicant: Metcalfe, Wolff, Stuart & Williams, LLP

Owner: Dwyer Realty Companies BACKGROUND/SUMMARY:

This property is along the currently under construction Gregg Manor and will be across that road from the Lion's Club. They are leaving a 1.6-acre tract as C-1 light commercial as well as extending Eggleston Street to connect to the new Gregg Manor Road. The property directly north is zoned MF-2, the properties west are zoned C-1 Light Commercial, and the properties along Parsons are zoned C-1 Light Commercial, Institutional, or SF-1 Single Family. Parson is considered a commercial corridor. West of the property is zoned SF-1 Single Family. The building setback for MF-2 to SF-1 is 80' and of that 25' is a bufferyard that only permits a solid wall and landscaping to provide a physical and visual buffer between the MF and SF. 9.8 acres of MF-2 can be up to 245 units.

LEGAL REVIEW: Not Applicable

FISCAL IMPACT: No PRESENTATION: No ATTACHMENTS: Yes

Letter of IntentBoundary MapNoticeLabels

Map

STAFF RECOMMENDATION:

It is City Staff's recommendation that the Planning and Zoning Commission approve a Rezoning Application for 13.224 acres, more or less, out of the James Manor Survey No. 40, Abstract No. 546, and being located near the intersection of East Parsons Street and Bastrop Street, Manor, TX from Light Commercial (C-1) to Multi-Family 25 (MF-2).

PLANNING & ZONING COMMISSION: Recommend Approval Disapproval None



TALLEY WILLIAMS
Partner

twilliams@mwswtexas.com 512-404-2234

March 11, 2022

Mr. Scott Dunlop Interim City Manager 105 E Eggleston St., Manor, Texas 78653 Via Online Submittal

Re:

Application for Rezoning; Approximately 13.95 acres within the Las Entradas South Project located along the future Gregg Manor Extension and North of Old Highway 20 in Manor, Texas (the "Property").

Dear Mr. Dunlop:

As representatives of the owner of the above stated Property we respectfully submit the attached Zoning Application to request a change from Light Commercial (C-1) to Multi-family 25 (MF-2). The Property is located within the Las Entradas South Project located along the future Gregg Manor Extension and North of Old Highway 20 in Manor, Texas (see attached Location Map).

The Property is part of the Las Entradas South Project which is a mixed-use development that also includes commercial and residential uses as well as publicly accessible open space. The Property will provide a unique multifamily development in this high quality, pedestrian oriented development of horizontal mixed use, which is desired by the City of Manor.

Attached to this application is a Microsoft Word document with the names and addresses of property owners within 300 feet of the Property, tax certificates and metes and bounds for the Property.


If you have any questions about the proposed Zoning Application or need additional information, please do not hesitate to contact me at your convenience. Thank you for your time and attention to this project.

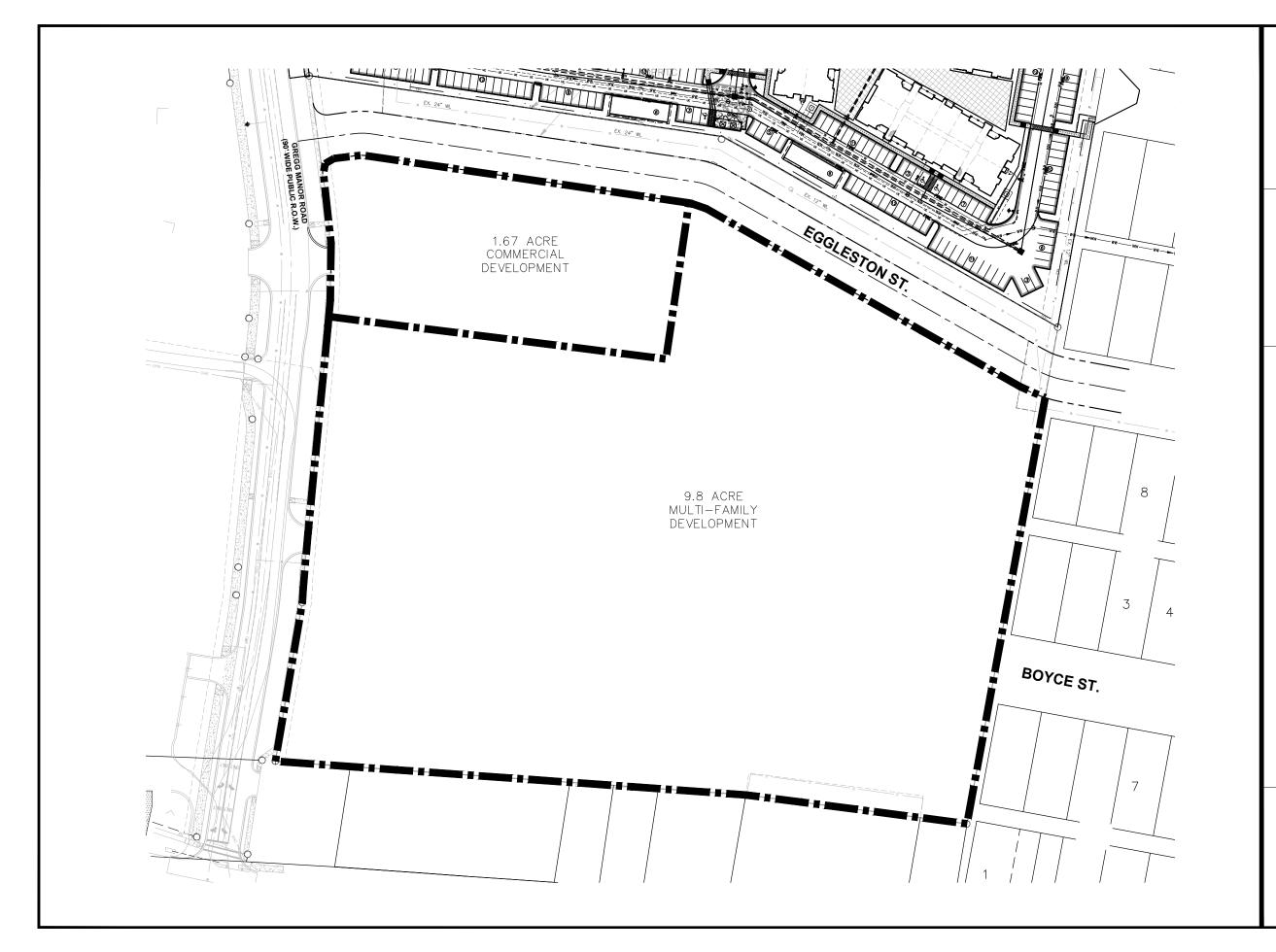
Sincerely,

Talley Williams

falley Williams

ZONING EXHIBIT



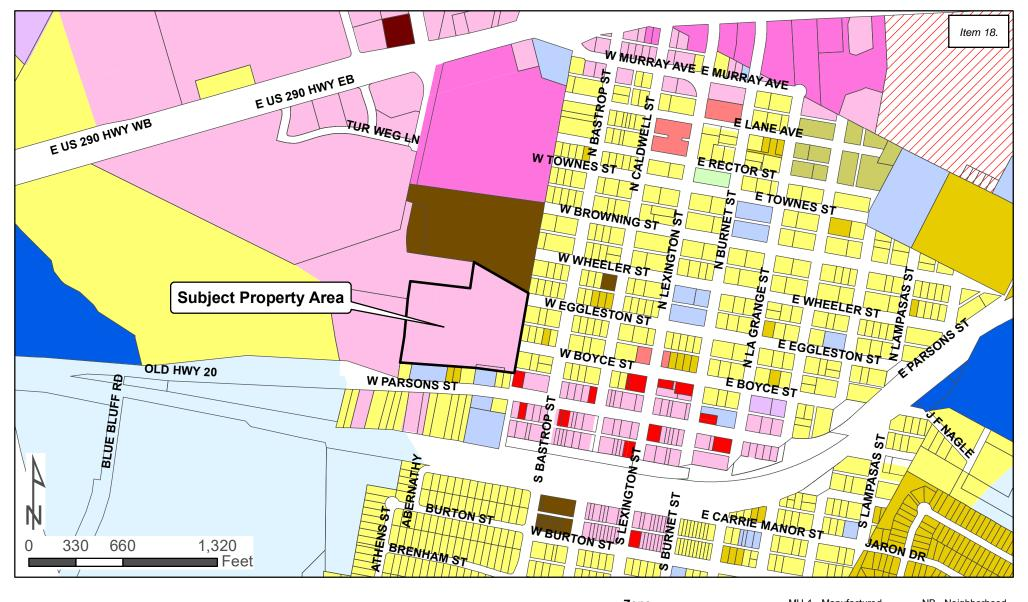


"EXHIBIT A"

MULTI-FAMILY DEVELOPEMENT MANOR, TX

DEVELOPER:
DD&B
CONSTRUCTION
17B FIRSTFIELD RD.
GAITHERSBURG,
MD 20878

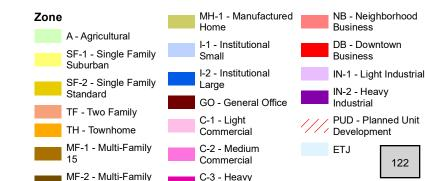
SITE PLAN





Current: Light Commercial (C-1)

Proposed: Multi-Family 25 (MF-2)



Commercial



March 31, 2022

City of Manor Development Services

Notification for a Rezoning Application

Case Number: 2022-P-1425-ZO Case Manager: Scott Dunlop

Contact: sdunlop@cityofmanor.org - 512-215-8262

The City of Manor Planning and Zoning Commission and City Council will be conducting regularly scheduled meetings for the purpose of considering and acting upon on a Rezoning Application for 13.224 acres, more or less, and being located near the intersection of East Parsons Street and Bastrop Street, Manor, TX. The request will be posted on the agenda as follows:

<u>Public Hearing</u>: Conduct a public hearing on a Rezoning Application for 13.224 acres, more or less, out of the James Manor Survey No. 40, Abstract No. 546, and being located near the intersection of East Parsons Street and Bastrop Street, Manor, TX from Light Commercial (C-1) to Multi-Family 25 (MF-2).

Applicant: Metcalfe, Wolff, Stuart & Williams, LLP

Owner: Dwyer Realty Companies

The Planning and Zoning Commission will meet at 6:30PM on April 13, 2022 at 105 East Eggleston Street in the City Hall Council Chambers.

The City Council will meet at 7:00PM on April 20, 2022 at 105 East Eggleston Street in the City Hall Council Chambers.

You are being notified because you own property within 300 feet of the property for which this Rezoning Application has been filed. Comments may also be addressed to the email address or phone number above. Any communications received will be made available to the Commissioners and Council Members during the discussion of this item.

Newsome Florence Et Al. P.O. BOX 133 Manor, TX 78653 Field Mary R Et. Al. P.O. BOX 184 Manor, TX 78653 Duvall Novella P P.O. BOX 654 Manor, TX 78653

Newsome Florence Et Al. P.O. BOX 133 Manor, TX 78653 Taylor Floyd Roy Et. Al. 7010 Blessing Austin, TX 78752 Herrera Juan Carlos & Maria D 107 N Bastrop St. Manor, TX 78653

Garcia Epifanio Delgado 5503 Hibiscus Austin, TX 78724 Cabello Pedro & Erica Cabello 209 N Bastrop St. Manor, TX 78653 Desh Jr. LLC 4419 Ramsey Ave. Austin, TX 78756

Wheeler Street Partnership P.O. BOX 170309 Austin, TX 78717 Easley Lenora P.O. BOX 734 Manor, TX 78653 Riojas Santiago & Irasema P.O. BOX 885 Manor, TX 78653

Loggins Raydell P.O. BOX 47 Manor, TX 78653 Easley Lenora 307 W Boyce St. Manor, TX 78653 Crumbley Gilbert & Essie P.O. BOX 170309 Austin, TX 78717

Bowen Bradley & Paula 18109 Whitewater Cv. Round Rock, TX 78681 Bush Kaitanya L P.O. BOX 218 Manor, TX 78653 P.O. BOX 846 Manor, TX 78653

Bowen Bradley & Paula 18109 Whitewater Cv. Round Rock, TX 78681 Guerrero Julio & Cynthia P.O. BOX 142265 Austin, TX 78714 P.O. BOX 846 Manor, TX 78653

Sepco P.O. BOX 170309 Austin, TX 78717 Bowen Bradley & Paula 18109 Whitewater Cv. Round Rock, TX 78681 Milligan Finish 3811 Liberty Square Trail Fresno, TX 77545

Sepco P.O. BOX 170309 Austin, TX 78717 Mims Michael L & Beverly R P.O. BOX 447 Manor, TX 78653 Chavez Marcos A 12555 Kimbro Rd Manor, TX 78653

AAA Fire & Safety Equipment Co. Inc. P.O. BOX 16401 Austin, TX 78761 Davis Hattie Mae P.O. BOX 229 Manor, TX 78653 Wilson Joetta 411 W Parsons St. Manor, TX 78653 Burns Memorial Temple P.O. BOX 1061 Manor, TX 78653

City of Manor 105 E. Eggleston St. Manor, TX 78653 Al Noor Muslim Community Center of Manor 900 Low Brim Cv Pflugerville, TX 78660

Li Julie P.O. BOX 203731 Austin, TX 78720 City of Manor 105 E. Eggleston St. Manor, TX 78653 Carbajol Felipe H & Isabel Ortuno P.O. BOX 214 Manor, TX 78653

Lions Club of Manor Inc. P.O. BOX 68 Manor, TX 78653 Burns Elbert R Et. Al. P.O. BOX 413 Manor, TX 78653 Jones Samuel Dell Jr & Rachel P.O. BOX 416 Manor, TX 78653

Manor Apartments LLC 4600 Triangle Ave. #6102 Austin, TX 78751 Smith Audrey B 10304 Ivy Jade Schertz, TX 78154 Miramontes Manuel Torres & J 19337 W T Gallaway St. Manor, TX 78653

Samudio Faustino P.O. BOX 28 Manor, TX 78653 Okoro Chiamo 3101 E. 12th St. Unit D-4 Austin, TX 78702 Esparza Antonio 16709 Hamilton Point Cir Manor, TX 78653

Salazar Jose Cipriano & Uganda P.O. BOX 164 Manor, TX 78653 Okoro Chiamo 3101 E. 12th St. Unit C4 Austin, TX 78702 Habbit Ambus & Purinea 432 W Parsons St. Manor, TX 78653

De Leon Carmen P P.O. BOX 81 Manor, TX 78653 Casimiro Mildred 412 W. Parsons St. Manor, TX 78653 Manor ISD P.O. BOX 359 Manor, TX 78653

Reyes Mary A & Robert H P.O. BOX 344 Manor, TX 78653

Montero Roberto 709 Busleigh Cattle Way Pflugerville, TX 78660 Riojas Oralia Garza P.O. BOX 89 Manor, TX 78653

City of Manor 105 E. Eggleston St. Manor, TX 78653 Al Noor Muslim Community Center of Manor 900 Low Brim Cv Pflugerville, TX 78660



AGENDA ITEM SUMMARY FORM

PROPOSED MEETING DATE: April 13, 2022

PREPARED BY: Scott Dunlop, Interim City Manager

DEPARTMENT: Administration

AGENDA ITEM DESCRIPTION:

Consideration, discussion, and possible action a Specific Use Permit Application for 3.40 acres, more or less, and being located at 13801 N. FM 973, Manor, TX to permit a Gas Station Use.

Applicant: JAB Engineering, LLC

Owner: Platinum 973, LLC BACKGROUND/SUMMARY:

This property was zoned C-2 Medium Commercial with the additional uses of Office, Showroom; Office, Warehouse; Product Development Services (general); and Research Services (general) on Feb. 2, 2022. In C-2 Medium Commercial Gas Stations require a Specific Use Permit. The property is directly south of the underconstruction Compass Rose Charter School. The nearest existing gas station is the Chevron at N. FM 973 and Shadowglen Trace – approximately 750' south of the subject property. There are no other Gas Stations on N. FM 973 from US 290 north to the city limits (Arnhamn Lane).

LEGAL REVIEW: Not Applicable

FISCAL IMPACT: No PRESENTATION: No ATTACHMENTS: Yes

Letter of Intent

Map

Location Map

Plan

- Images
- Gas Station conditions
- Notice
- Labels

STAFF RECOMMENDATION:

It is City Staff's recommendation that the Planning and Zoning Commission approve a Specific Use Permit Application for 3.40 acres, more or less, and being located at 13801 N. FM 973, Manor, TX to permit a Gas Station Use.

PLANNING & ZONING COMMISSION: Recommend Approval Disapproval None

JAB ENGINEERING, LL

4500 Williams Dr., Ste 212-121 Georgetown, TX 78633 512-779-7414 josh.baran@jabeng.com

February 14, 2021

City of Manor Planning Department 105 E. Eggleston St. Manor, Tx 78653

RE: 13801 N FM 973 RD

Special Use Permit - Letter of Intent

Letter of intent (letter stating why you want to rezone the property in question or why you are requesting a variance to the requirements of the Zoning Ordinance)

This Letter of Intent and application information are prepared by JAB Engineering, LLC. (the "applicant") under the authorization of Platinum 973, LLC (the "owner"). The following detailed information is provided accordingly:

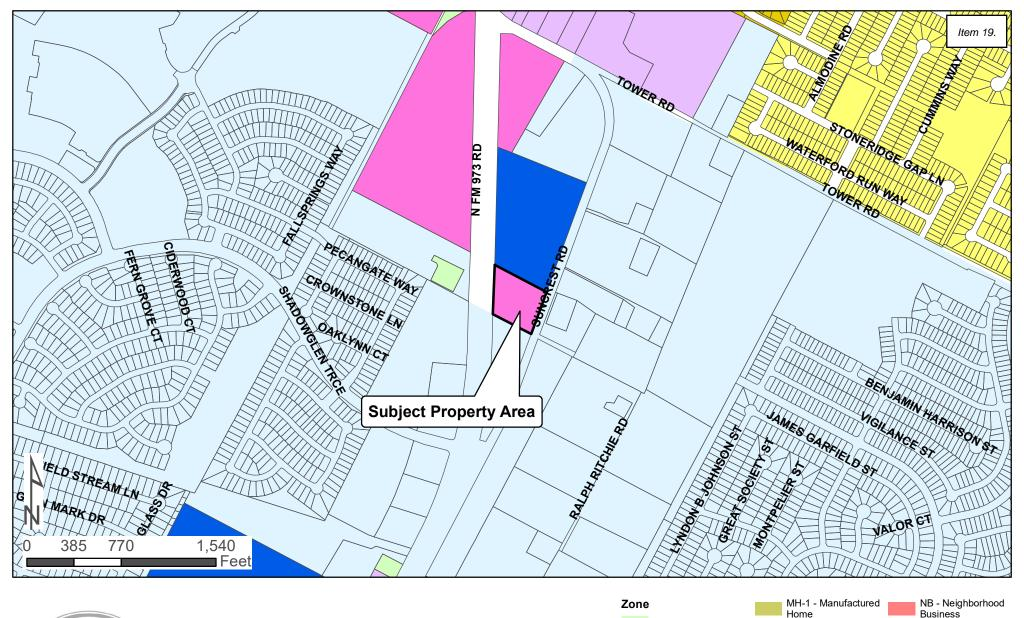
- The existing site is located in the full purpose jurisdiction with a base zoning of C-1.
- The proposed use is a mix of flex warehouse / retail uses previously approved as an exception by the city, as well as retail / fueling station.
- This property is ideally situated along FM 973 for mix of large-format commercial uses and light industrial uses and will serve as employment centers for the community and region.
- The property will have access directly to FM 973 and may take emergency or secondary access to Suncrest Road if necessary. Water and Sewer services are currently planned to be extended along the FM 973 right-of-way.
- The subject property is vacant.

Please accept this letter of intent and accompanying documents for the Rezone.

Sincerely

Joshua A. Baran, P.E.

JAB ⊈ngineering, LLC (F-14076)





Proposed Specific Use Permit: Gas Station



15

MF-2 - Multi-Family

C-1 - Light
Commercial

C-2 - Medium
Commercial

C-3 - Heavy

Commercial

DB - Downtown

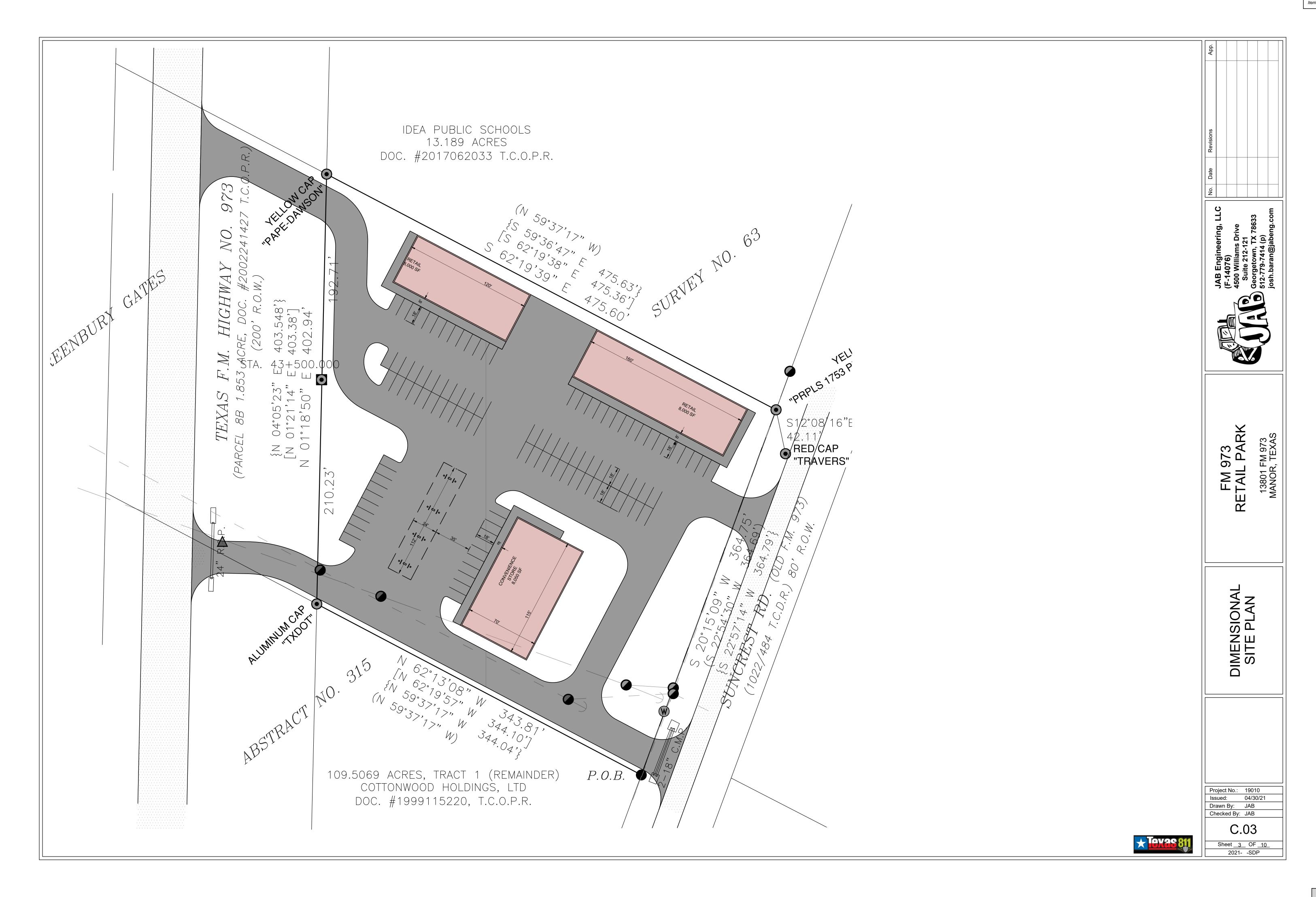
IN-1 - Light Industrial

Business

IN-2 - Heavy

Industrial











Gas Station, Limited

- Permitted only within 200 feet of the right-of-way lines of intersecting streets, unless the use is an accessory use to a commercial development such as a grocery store or retail center with a gross floor area of 50,000 square feet or more.
- Permitted at a maximum of two corners at an intersection of two arterial streets; and a maximum of one corner of an intersection with a collector or local street.
- Automotive repair and automobile washing facilities are prohibited.
- No more than four multi-fuel dispensers (eight fuel positions) shall be permitted except where one of the following conditions is met:
 - ⁹ The property is located along and has direct access from US Highway 290 East.
- ^o The proposed gas station is an accessory use to a commercial development such as a grocery store or retail center with a gross floor area of 50,000 square feet or more.
- In no case shall a gas station be permitted more than ten multi-fuel dispensers (20 fuel positions).
- In the neighborhood business (NB) and light Commercial (C-1) districts the canopy and arrangement of multi-fuel dispensers shall be designed in a relatively square pattern as opposed to a linear distribution of the multi-fuel dispensers, as depicted below (where X = one multi-fuel dispenser = two fuel positions):

Acceptable Pump Arrangement

X X

X X

Unacceptable Pump Arrangement

 $X \quad X \quad X \quad X$

- Multi-fuel dispensers, air, vacuum, and water stations must be 100 feet from a residential district.
- Fuel positions, air, vacuum, water stations and other similar equipment is prohibited between the principal structure and the property line of a residential district and shall comply with the building setbacks in all other circumstances.
- Freestanding light fixtures shall be reduced in height to 15 feet if the use is adjacent to a residential district.



March 31, 2022

City of Manor Development Services

Notification for a Specific Use Permit Application

Case Number: 2022-P-1421-CU Case Manager: Scott Dunlop

Contact: sdunlop@cityofmanor.org - 512-215-8262

The City of Manor Planning and Zoning Commission and City Council will be conducting regularly scheduled meetings for the purpose of considering and acting upon on a Specific Use Permit Application on 3.40 acres, more or less, to permit a Gas Station Use and being located at 13801 N. FM 973, Manor, TX. The request will be posted on the agenda as follows:

<u>Public Hearing</u>: Conduct a public hearing on a Specific Use Permit Application for 3.40 acres, more or less, and being located at 13801 N. FM 973, Manor, TX to permit a Gas Station Use.

Applicant: JAB Engineering, LLC

Owner: Platinum 973, LLC

The Planning and Zoning Commission will meet at 6:30PM on April 13, 2022 at 105 East Eggleston Street in the City Hall Council Chambers.

The City Council will meet at 7:00PM on April 20, 2022 at 105 East Eggleston Street in the City Hall Council Chambers.

You are being notified because you own property within 300 feet of the property for which this Rezoning Application has been filed. Comments may also be addressed to the email address or phone number above. Any communications received will be made available to the Commissioners and Council Members during the discussion of this item.

FM 973 BUILDING HOPE LLC 211 E 7TH ST STE 620 AUSTIN, TX 78701-3218 STEPHANIE L WARD 13915 SUNCREST RD MANOR , TX 78653-3897 JEFFREY T & PAM MONTAGUE 13909 SUNCREST RD MANOR, TX 78653-3897

CESAR CASIANO-JARAMILLO 13901 SUNCREST RD MANOR , TX 78653-4156 RUPERTO NUNEZ & JULIA MARTINEZ 13809 FM 973 N MANOR , TX 78653-3896 COTTONWOOD HOLDINGS LTD DWYER REALTY COMPANIES 9900 US HIGHWAY 290 E MANOR, TX 78653-9720

FLATS AT SHADOWGLEN CHL I LLC 9900 HIGHWAY 290 EAST MANOR, TX 78653-9720 CLIDE R NICHOLS 415 HONEYCOMB CIR DRIFTWOOD, TX 78619-5706 TIMMERMAN COMMERCIAL INVESTMENTS LP 501 VALE ST AUSTIN, TX 78746-5732



AGENDA ITEM SUMMARY FORM

PROPOSED MEETING DATE: April 13, 2022

PREPARED BY: Scott Dunlop, Interim City Manager

DEPARTMENT: Administration

AGENDA ITEM DESCRIPTION:

Consideration, discussion, and possible action on a Concept Plan for the KB Homes Subdivision, three hundred eighty (380) lots on 136.92 acres more or less, and being located near the intersection of N. FM 973 and Johnson Road, Manor, TX.

Applicant: Carlson, Brigance & Doering, Inc.

Owner: KB Home Lone Star, Inc. BACKGROUND/SUMMARY:

This concept plan has been approved by our engineer. It consists of 380 residential lots, 26.59 acres of open space, 6.56 acres of parkland and 2.89 acres of landscape/drainage area. This subdivision is directly north of the Senior High School on N. FM 973. The property was zoned to SF-2 (60' wide lots) on 10/27/21.

LEGAL REVIEW: Not Applicable

FISCAL IMPACT: No PRESENTATION: No ATTACHMENTS: Yes

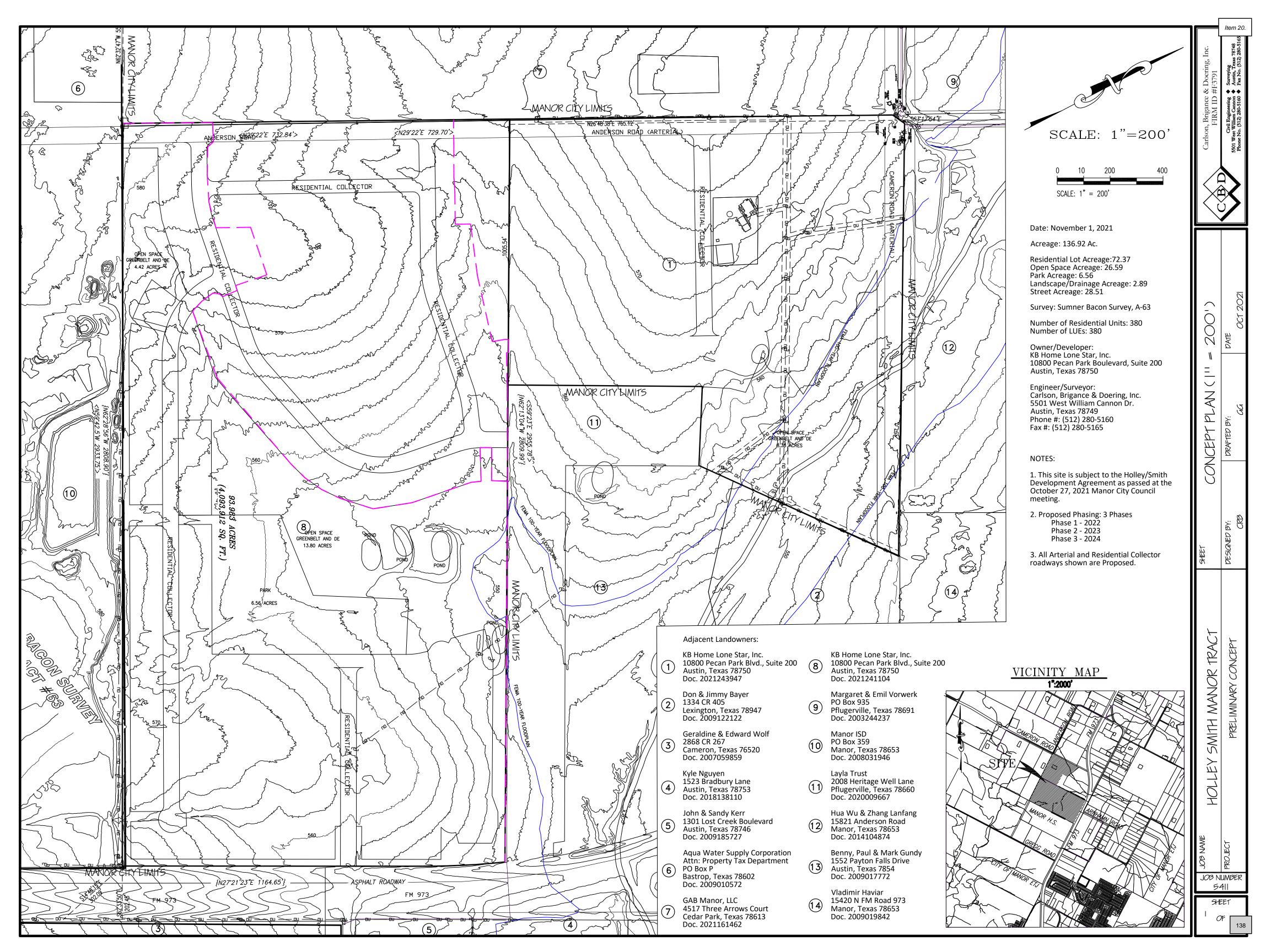
PlanLabels

Engineer CommentsConformance Letter

STAFF RECOMMENDATION:

It is City Staff's recommendation that the Planning and Zoning Commission approve a Concept Plan for the KB Homes Subdivision, three hundred eighty (380) lots on 136.92 acres more or less, and being located near the intersection of N. FM 973 and Johnson Road, Manor, TX.

PLANNING & ZONING COMMISSION: Recommend Approval Disapproval None



1500 County Road 269 Leander, TX 78641

Leander, TX 78646-2029

PO Box 2029



Texas Engineering Firm #4242

Date: Tuesday, December 7, 2021

Geoff Guerrero Carlson, Brigance & Doering, Inc. 5501 West William Cannon Austin TX 78749 geoff@cbdeng.com

Permit Number 2021-P-1379-CP

Job Address: 15200 N FM RD 973, Manor, TX. 78653

Dear Geoff Guerrero,

The first submittal of the KB Homes Subdivision Concept Plan (*Concept Plan*) submitted by Carlson, Brigance & Doering, Inc. and received on January 25, 2022, have been reviewed for compliance with the City of Manor Subdivision Ordinance 263B.

Engineer Review

The review of the submittal package has resulted in the following comments. Should you have any questions or require additional information regarding any of these comments, please contact Pauline Gray, P.E. by telephone at (512) 259-3882 or by email at pgray@gbateam.com.

- 1. Provide the location map at a scale of 1'' = 2000' showing the area within 1 mile of the development per the City of Manor Subdivision Ordinance Article 2 Section 21(c)(3).
- 2. Please provide the boundary of the proposed tract being developed in darker or thicker lines so they stand out from other elements per the City of Manor Subdivision Ordinance Article 2 Section 21(c)(4).
- 3. Provide the property lines for surrounding properties as well as the deed or plat reference for those properties on this plan per the City of Manor Subdivision Ordinance Article 2 Section 21(c)(5).
- 4. Please label the contours provided on the plan per the City of Manor Subdivision Ordinance Article 2 Section 21 (c)(6).
- 5. Provide the acreages of the residential areas of the plan per the City of Manor Subdivision Ordinance Article 2 Section 21(c)(7).
- 6. Provide the proposed number and types of residential lots and the estimated number of LUE's required for each category of lot per the City of Manor Subdivision Ordinance Article 2 Section 21(c)(8).
- 7. Provide labels for existing and proposed streets on the plan.
- 8. Provide significant drainage features and structures along with an regulatory one hundred year floodplains on the plan per the City of Manor Subdivision Ordinance Article 2 Section 21(c)(11).
- 9. Provide a significant features within 200 feet of the property such as roads, buildings and utilities per the City of Manor Subdivision Ordinance Article 2 Section 21(c)(12).

139

12/7/2021 1:38:48 PM KB Homes Subdivision Concept Plan 2021-P-1379-CP Page 2

- 10. Provide boundaries and proposed timing of any phasing on the project per the City of Manor Subdivision Ordinance Article 2 Section 21(c)(13).
- 11. Identification of known exceptional topographical, cultural, historical, archaeological, hydrological and other physical conditions of the property to be developed, or existing within 200 feet of the property which will require establishment of reasonable design standards in excess of the established minimum standards or require a variance from those minimum standards per the City of Manor Subdivision Ordinance Article 2 Section 21(c)(14).
- 12. Please revise the Manor City Limit Boundary as shown on the plan to reflect the current City ETJ and City Limit boundary. The boundary shown does not reflect the City Limit map on the City's Website.
- 13. Questions regarding these review comments should be directed to A.J. Girondo (agirondo@gbateam.com).

Please revise the project plans to address the comments noted above. Following revision, please upload one full set of the revised drawings in PDF format. Please include a comment response narrative indicating how comments have been addressed with your plan resubmittal. To access your project online, please go to www.mygovernmentonline.org and use the online portal to upload your drawings in PDF format.

Additional comments may be generated as requested information is provided. Review of this submittal does not constitute verification that all data, information and calculations supplied by the applicant are accurate, complete, or adequate for the intended purpose. The engineer of record is solely responsible for the completeness, accuracy, and adequacy of his/her submittal, whether or not City Engineers review the application for Ordinance compliance.

Thank you,

Pauline Gray, P.E. Senior Engineer

Vanline M. Gray

Jay Engineering, a Division of GBA

1500 County Road 269 Leander, TX 78641

Leander, TX 78646-2029

PO Box 2029

NOTE: COMMENT RESPONSES ARE ITALICIZED IN BLUE



Texas Engineering Firm #4242

Date: Tuesday, December 7, 2021

Geoff Guerrero Carlson, Brigance & Doering, Inc. 5501 West William Cannon Austin TX 78749 geoff@cbdeng.com

Permit Number 2021-P-1379-CP

Job Address: 15200 N FM RD 973, Manor, TX. 78653

Dear Geoff Guerrero,

The first submittal of the KB Homes Subdivision Concept Plan (*Concept Plan*) submitted by Carlson, Brigance & Doering, Inc. and received on November 18, 2021, have been reviewed for compliance with the City of Manor Subdivision Ordinance 263B.

Engineer Review

The review of the submittal package has resulted in the following comments. Should you have any questions or require additional information regarding any of these comments, please contact Pauline Gray, P.E. by telephone at (512) 259-3882 or by email at pgray@gbateam.com.

- 1. Provide the location map at a scale of 1'' = 2000' showing the area within 1 mile of the development per the City of Manor Subdivision Ordinance Article 2 Section 21(c)(3).
- CBD: the location map has been added at the desired scale.
- 2. Please provide the boundary of the proposed tract being developed in darker or thicker lines so they stand out from other elements per the City of Manor Subdivision Ordinance Article 2 Section 21(c)(4).

 CBD: the boundary has been emphasized for clarity.
- 3. Provide the property lines for surrounding properties as well as the deed or plat reference for those properties on this plan per the City of Manor Subdivision Ordinance Article 2 Section 21(c)(5).

 CBD: the property lines have been shown for the surrounding properties as well as the legal
- description references.
- 4. Please label the contours provided on the plan per the City of Manor Subdivision Ordinance Article 2 Section 21 (c)(6).
- CBD: the contours have been labeled.
- 5. Provide the acreages of the residential areas of the plan per the City of Manor Subdivision Ordinance Article 2 Section 21(c)(7).
- CBD: the acreages of the residential areas of the plan have been added.
- 6. Provide the proposed number and types of residential lots and the estimated number of LUE's required for each category of lot per the City of Manor Subdivision Ordinance Article 2 Section 21(c)(8).

CBD: the proposed number and type of residential lots plus LUE's has been added.

12/7/2021 1:38:48 PM KB Homes Subdivision Concept Plan 2021-P-1379-CP Page 2

7. Provide labels for existing and proposed streets on the plan.

CBD: Existing and Proposed have been labeled on the collector roadways.

8. Provide significant drainage features and structures along with an regulatory one hundred year floodplains on the plan per the City of Manor Subdivision Ordinance Article 2 Section 21(c)(11).

CBD: the drainage features/structures are shown on the plan.

9. Provide a significant features within 200 feet of the property such as roads, buildings and utilities per the City of Manor Subdivision Ordinance Article 2 Section 21(c)(12).

CBD: significant features have been added to the plan as needed.

10. Provide boundaries and proposed timing of any phasing on the project per the City of Manor Subdivision Ordinance Article 2 Section 21(c)(13).

CBD: the phasing boundaries have been added.

- 11. Identification of known exceptional topographical, cultural, historical, archaeological, hydrological and other physical conditions of the property to be developed, or existing within 200 feet of the property which will require establishment of reasonable design standards in excess of the established minimum standards or require a variance from those minimum standards per the City of Manor Subdivision Ordinance Article 2 Section 21(c)(14). CBD: comment noted, thank you. All known features are shown on the plan.
- 12. Please revise the Manor City Limit Boundary as shown on the plan to reflect the current City ETJ and City Limit boundary. The boundary shown does not reflect the City Limit map on the City's Website.

 CBD: the city limit boundary is current based on the recent annexation of the property under this concept application at the 10/27/2021 special called City Council meeting.
- 13. Questions regarding these review comments should be directed to A.J. Girondo (agirondo@gbateam.com). CBD: comment noted, thank you.

Please revise the project plans to address the comments noted above. Following revision, please upload one full set of the revised drawings in PDF format. Please include a comment response narrative indicating how comments have been addressed with your plan resubmittal. To access your project online, please go to www.mygovernmentonline.org and use the online portal to upload your drawings in PDF format.

Additional comments may be generated as requested information is provided. Review of this submittal does not constitute verification that all data, information and calculations supplied by the applicant are accurate, complete, or adequate for the intended purpose. The engineer of record is solely responsible for the completeness, accuracy, and adequacy of his/her submittal, whether or not City Engineers review the application for Ordinance compliance.

Thank you,

Pauline Gray, P.E. Senior Engineer

Jay Engineering, a Division of GBA



Texas Engineering Firm #4242

Date: Friday, January 14, 2022

Geoff Guerrero Carlson, Brigance & Doering, Inc. 5501 West William Cannon Austin TX 78749 geoff@cbdeng.com

Permit Number 2021-P-1379-CP

Job Address: 15200 N FM RD 973, Manor 78653

Dear Geoff Guerrero,

The subsequent submittal of the KB Homes Subdivision Concept Plan submitted by Carlson, Brigance & Doering, Inc. and received on January 25, 2022, have been reviewed for compliance with the City of Manor Subdivision Ordinance 263B. We can offer the following comments based upon our review (satisfied comments stricken, new or outstanding comments in bold):

Engineer Review

The following comments have been provided by Pauline Gray, P.E.. Should you have any questions or require additional information regarding any of these comments, please contact Pauline Gray, P.E. by telephone at (512) 259-3882 or by email at pgray@gbateam.com.

- 1. Provide the location map at a scale of 1" = 2000' showing the area within 1 mile of the development per the City of Manor Subdivision Ordinance Article 2 Section 21(c)(3).
- 2. Please provide the boundary of the proposed tract being developed in darker or thicker lines so they stand out from other elements per the City of Manor Subdivision Ordinance Article 2 Section 21(c)(4).
- 3. Provide the property lines for surrounding properties as well as the deed or plat reference for those properties on this plan per the City of Manor Subdivision Ordinance Article 2 Section 21(c)(5).
- 4. Please label the contours provided on the plan per the City of Manor Subdivision Ordinance Article 2 Section 21 (c)(6).
- 5. Provide the acreages of the residential areas of the plan per the City of Manor Subdivision Ordinance Article 2 Section 21(c)(7).
- 6. Provide the proposed number and types of residential lots and the estimated number of LUE's required for each category of lot per the City of Manor Subdivision Ordinance Article 2 Section 21(c)(8).
- 7. Provide labels for existing and proposed streets on the plan.

1500 County Road 269 Leander, TX 78641

- 8. Provide significant drainage features and structures along with an regulatory one hundred year floodplains on the plan per the City of Manor Subdivision Ordinance Article 2 Section 21(c)(11).
- 9. Provide a significant features within 200 feet of the property such as roads, buildings and utilities per the City of Manor Subdivision Ordinance Article 2 Section 21(c)(12).
- 10. Provide boundaries and proposed timing of any phasing on the project per the City of Manor Subdivision-Ordinance Article 2 Section 21(c)(13).
- 11. Identification of known exceptional topographical, cultural, historical, archaeological, hydrological and other physical conditions of the property to be developed, or existing within 200 feet of the property which will require establishment of reasonable design standards in excess of the established minimum standards or require a variance from those minimum standards per the City of Manor Subdivision Ordinance Article 2 Section 21(c)(14).
- 12. Please revise the Manor City Limit Boundary as shown on the plan to reflect the current City ETJ and City Limit boundary. The boundary shown does not reflect the City Limit map on the City's Website.
- 13. Questions regarding these review comments should be directed to A.J. Girondo (agirondo@gbateam.com).

Please revise the project plans to address the comments noted above. Following revision, please upload one full set of the revised drawings in PDF format. To access your project online, please go to www.mygovernmentonline.org and use the online portal to upload your drawings in PDF format.

Should you have questions regarding specific comments, please contact the staff member referenced under the section in which the comment occurs. Should you have questions or require additional information regarding the plan review process itself, please feel free to contact me directly. I can be reached by telephone at (512) 259-3882 ex. 307, or by e-mail at pgray@gbateam.com.

Review of this submittal does not constitute verification that all data, information and calculations supplied by the applicant are accurate, complete, or adequate for the intended purpose. The engineer of record is solely responsible for the completeness, accuracy, and adequacy of his/her submittal, whether or not City Engineers review the application for Ordinance compliance.

Thank you,

Pauline Gray, P.E. Senior Engineer

Vanline M. Gray

Jay Engineering, a Division of GBA

1500 County Road 269 Leander, TX 78641

Leander, TX 78646-2029

PO Box 2029



Texas Engineering Firm #4242

Date: Friday, January 14, 2022

Geoff Guerrero Carlson, Brigance & Doering, Inc. 5501 West William Cannon Austin TX 78749 geoff@cbdeng.com

Permit Number 2021-P-1379-CP

Job Address: 15200 N FM RD 973, Manor 78653

Dear Geoff Guerrero,

The subsequent submittal of the KB Homes Subdivision Concept Plan submitted by Carlson, Brigance & Doering, Inc. and received on December 21, 2021, have been reviewed for compliance with the City of Manor Subdivision Ordinance 263B. We can offer the following comments based upon our review (satisfied comments stricken, new or outstanding comments in bold):

PLEASE NOTE: COMMENT RESPONSES ARE ITALICIZED IN GREEN

Engineer Review

The following comments have been provided by Pauline Gray, P.E.. Should you have any questions or require additional information regarding any of these comments, please contact Pauline Gray, P.E. by telephone at (512) 259-3882 or by email at pgray@gbateam.com.

- 1. Provide the location map at a scale of 1" = 2000' showing the area within 1 mile of the development per the City of Manor Subdivision Ordinance Article 2 Section 21(c)(3).
- 2. Please provide the boundary of the proposed tract being developed in darker or thicker lines so they stand out from other elements per the City of Manor Subdivision Ordinance Article 2 Section 21(c)(4).
- 3. Provide the property lines for surrounding properties as well as the deed or plat reference for those properties on this plan per the City of Manor Subdivision Ordinance Article 2 Section 21(c)(5).
- 4. Please label the contours provided on the plan per the City of Manor Subdivision Ordinance Article 2 Section 21 (c)(6).
- 5. Provide the acreages of the residential areas of the plan per the City of Manor Subdivision Ordinance Article 2 Section 21(c)(7).

CBD: the acreages for all land uses have been added to the Plan.

- 6. Provide the proposed number and types of residential lots and the estimated number of LUE's required for each category of lot per the City of Manor Subdivision Ordinance Article 2 Section 21(c)(8).
- 7. Provide labels for existing and proposed streets on the plan.

Item 20.

- 8. Provide significant drainage features and structures along with an regulatory one hundred year floodplains on the plan per the City of Manor Subdivision Ordinance Article 2 Section 21(c)(11).
- 9. Provide a significant features within 200 feet of the property such as roads, buildings and utilities per the City of Manor Subdivision Ordinance Article 2 Section 21(c)(12).
- 10. Provide boundaries and proposed timing of any phasing on the project per the City of Manor Subdivision Ordinance Article 2 Section 21(c)(13).
- 11. Identification of known exceptional topographical, cultural, historical, archaeological, hydrological and other physical conditions of the property to be developed, or existing within 200 feet of the property which will require establishment of reasonable design standards in excess of the established minimum standards or require a variance from those minimum standards per the City of Manor Subdivision Ordinance Article 2 Section 21(c)(14).
- 12. Please revise the Manor City Limit Boundary as shown on the plan to reflect the current City ETJ and City Limit boundary. The boundary shown does not reflect the City Limit map on the City's Website.
- 13. Questions regarding these review comments should be directed to A.J. Girondo (agirondo@gbateam.com).

Please revise the project plans to address the comments noted above. Following revision, please upload one full set of the revised drawings in PDF format. To access your project online, please go to www.mygovernmentonline.org and use the online portal to upload your drawings in PDF format.

Should you have questions regarding specific comments, please contact the staff member referenced under the section in which the comment occurs. Should you have questions or require additional information regarding the plan review process itself, please feel free to contact me directly. I can be reached by telephone at (512) 259-3882 ex. 307, or by e-mail at pgray@gbateam.com.

Review of this submittal does not constitute verification that all data, information and calculations supplied by the applicant are accurate, complete, or adequate for the intended purpose. The engineer of record is solely responsible for the completeness, accuracy, and adequacy of his/her submittal, whether or not City Engineers review the application for Ordinance compliance.

Thank you,

Pauline Gray, P.E. Senior Engineer

Pauline M Gray

Jay Engineering, a Division of GBA

1500 County Road 269 Leander, TX 78641

Leander, TX 78646-2029

PO Box 2029



Texas Engineering Firm #4242

Date: Tuesday, January 25, 2022

Geoff Guerrero Carlson, Brigance & Doering, Inc. 5501 West William Cannon Austin TX 78749 geoff@cbdeng.com

Permit Number 2021-P-1379-CP Job Address: 15200 N FM RD 973, Manor 78653

Dear Geoff Guerrero,

We have conducted a review of the concept plan for the above-referenced project, submitted by Geoff Guerrero and received by our office on January 25, 2022, for conformance with the City of Manor Code of Ordinances Chapter 10, Section 10.02 Exhibit A Subdivision Ordinance 263B. The Plans appear to be in general compliance with City Ordinance requirements and we therefore take no exception to their approval as presented.

Please submit a hard copy of the Concept Plan to Scott Dunlop at the City of Manor for signatures. A copy of the signed Concept Plan will be uploaded under project files on the my permit now website.

Review of this submittal does not constitute verification that all data, information and calculations supplied by the applicant are accurate, complete or adequate for the intended purpose. The engineer of record is solely responsible for the completeness, accuracy and adequacy of his/her submittal, whether or not City Engineers review the application for Ordinance compliance. Please call if you have any questions or need additional information.

Sincerely,

Pauline Gray, P.E. Senior Engineer

Vauline M Gray

Jay Engineering, a Division of GBA

Item 20.

1/25/2022 3:04:33 PM KB Homes Subdivision Concept Plan 2021-P-1379-CP Page 2



March 31, 2022

City of Manor Development Services

Notification for a Subdivision Concept Plan

Project Name: KB Homes Subdivision

Case Number: 2021-P-1379-CP Case Manager: Scott Dunlop

Contact: sdunlop@cityofmanor.org - 512-215-8262

The City of Manor Planning and Zoning Commission and City Council will be conducting regularly scheduled meetings for the purpose of considering and acting upon on a Subdivision Concept Plan for the KB Homes Subdivision located near the intersection of N. FM 973 and Johnson Road, Manor, TX. The request will be posted on the agenda as follows:

<u>Public Hearing</u>: Conduct a public hearing on a Concept Plan for the KB Homes Subdivision, three hundred eighty (380) lots on 136.92 acres more or less, and being located near the intersection of N. FM 973 and Johnson Road, Manor, TX.

Applicant: Carlson, Brigance & Doering, Inc.

Owner: KB Home Lone Star, Inc.

The Planning and Zoning Commission will meet at 6:30PM on April 13, 2022 at 105 East Eggleston Street in the City Hall Council Chambers.

The City Council will meet at 7:00PM on April 20, 2022 at 105 East Eggleston Street in the City Hall Council Chambers.

You are being notified because you own property within 300 feet of the property for which this Concept Plan has been filed. Comments may be addressed to the email address or phone number above. Any communications received will be made available to the Commissioners and Council Members during the discussion of this item.

KB Home Lone Star, Inc. 10800 Pecan Park Blvd., Suite 200 Austin, Texas 78750

> Don & Jimmy Bayer 1334 County Road 405 Lexington, Texas 78947

Geraldine & Edward Wolf 2868 County Road 267 Cameron, Texas 76520

Kyle Nguyen 1523 Bradbury Lane Austin, Texas 78753

John & Sandy Kerr 1301 Lost Creek Boulevard Austin, Texas 78746 Aqua Water Supply Corporation Attn: Property Tax Department PO Box P Bastrop, Texas 78602

Kenneth & Joyce Sprinkles 15777 Anderson Road Manor, Texas 78653

Vladimir Haviar 15420 N FM Road 973 Manor, Texas 78653

Margaret & Emil Vorwerk PO Box 935 Pflugerville, Texas 78691

Manor Independent School District PO Box 359 Manor, Texas 78653 Layla Trust 2008 Heritage Well Lane Pflugerville, Texas 78660

Hua Wu & Zhang Lanfang 15821 Anderson Road Manor, Texas 78653

Benny, Paul & Mark Gundy 1552 Payton Falls Drive Austin, Texas 78754



AGENDA ITEM SUMMARY FORM

PROPOSED MEETING DATE: April 13, 2022

PREPARED BY: Scott Dunlop, Interim City Manager

DEPARTMENT: Administration

AGENDA ITEM DESCRIPTION:

Consideration, discussion, and possible action on a Preliminary Plat for the Palomino Subdivision, one hundred eighteen (118) lots on 50.34 acres, more or less, out of the Greenbury Gates Survey No. 63, Abstract 315, and being located near the intersection of N. FM 973 and Johnson Road, Manor, TX.

Applicant: BGE, Inc.

Owner: DR Horton

BACKGROUND/SUMMARY:

This plat has been approved by our engineers. It was originally approved by the Planning and Zoning Commission on 11/10/21 but subsequent changes to federal law resulted in changes to the lot layout on this tract. The concept plan was revised and reapproved by P&Z on the 3/9/22 meeting. The plat consists of 112 two-family lots (224 units), 2 commercial lots, and 6.2 acres of parkland.

LEGAL REVIEW: Not Applicable

FISCAL IMPACT: No PRESENTATION: No ATTACHMENTS: Yes

Letter of Intent

Notice

Plat

Label

Conformance Letter

STAFF RECOMMENDATION:

It is City Staff's recommendation that the Planning and Zoning Commission approve a Preliminary Plat for the Palomino Subdivision, one hundred eighteen (118) lots on 50.34 acres, more or less, out of the Greenbury Gates Survey No. 63, Abstract 315, and being located near the intersection of N. FM 973 and Johnson Road, Manor, TX.

PLANNING & ZONING COMMISSION: Recommend Approval Disapproval None



January 3, 2022

City of Manor Development Services 105 E Eggleston Street Manor, Texas 78653

Re:

Engineers Summary Letter Palomino Subdivision Preliminary Plat Resubmittal

The preliminary plat for the Palomino subdivision was previously approved by the City of Manor Planning and Zoning Commission on November 10, 2021, under City of Manor project 2021-P-1324-PP. The Environmental Protection Agency and the Department of Army recently released a ruling to re-establish the pre-2015 definition of "Waters of the United States" (WOTUS). Due to this change, the lot layout has been revised to accommodate the water features established by the implementation of this ruling and by the Jurisdictional Determination Report completed by BGE. This preliminary plat application is being resubmitted for the Palomino subdivision to reflect the updated layout.

The project includes the development of a 50.34-acre property within the limits of the City of Manor and Travis County. The proposed development now consists of one hundred twelve (112) two-family residential lots with a total of two hundred twenty-four (224) residential units, two (2) commercial lots, and four (4) park lots. The previously approved preliminary plat consisted of one hundred twenty-one (121) two-family residential lots with a total of two hundred forty-two (242) residential units, two (2) commercial lots, and two (2) park lots.

The location of the tract is outside of the FEMA floodplain. No portion of this site is located over the Edwards Aquifer Recharge Zone as defined by TCEQ. To provide stormwater detention, runoff will be captured in curb inlets and either transferred via storm sewer lines or proposed culverts into three detention ponds. Offsite drainage from the adjacent Arnham subdivision pond to the north and multiple culverts along the southern boundary will be conveyed through the site. Ponds will be designed to ensure compliance with the City of Manor standards.

Water service will be provided by Manville Water Supply Corporation and wastewater service will be provided by the City of Manor. Wastewater will gravity flow to the existing 12-inch line, which flows to a lift station in the adjacent Stonewater North subdivision. Water service will be from a 16" line in FM 973 and looped to existing 8" and 6" lines along Johnson Road. All improvements will be constructed to City of Manor and Manville Water Supply Corporation standards.

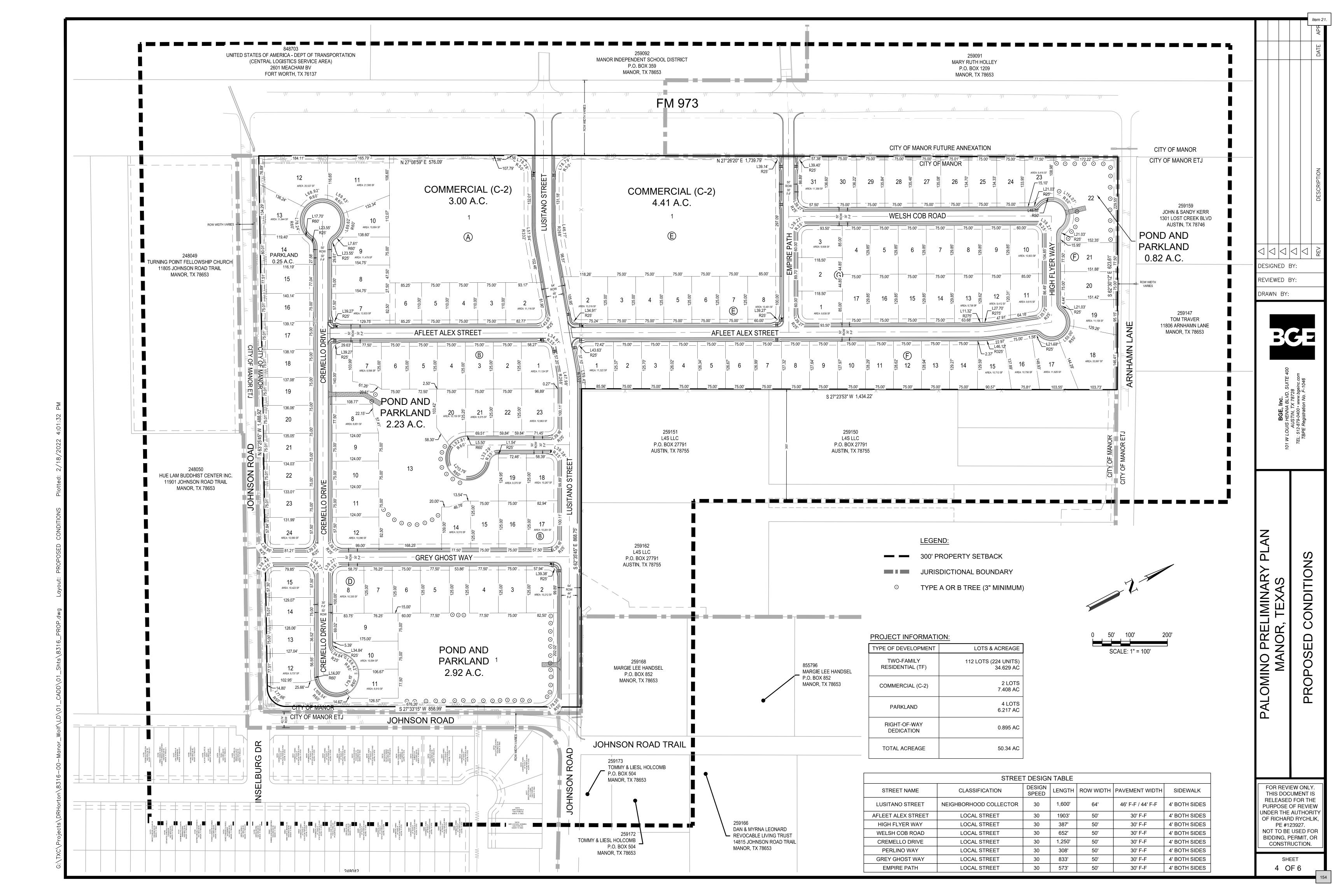
Parkland dedication requirements will be met through two park lots totaling 6.397-acres. The park lots will be dedicated as a neighborhood park and facilities will be constructed to meet public park and recreational needs. Detention facilities will be constructed on three (3) of the park lots, however, the detention areas will be suitable for a public park and recreational activities.

You may contact me at (512) 879-0477 or at jkim@bgeinc.com if you have any questions regarding this submittal.

Sincerely,

John Kim, P.E. BGE, Inc.

TBPE Firm #F-1046



1500 County Road 269 Leander, TX 78641

Leander, TX 78646-2029

PO Box 2029



Texas Engineering Firm #4242

Date: Friday, February 18, 2022

Richard Rychlik BGE, Inc

rrychlik@bgeinc.com

Permit Number 2022-P-1403-PP

Job Address: Palomino Revised Preliminary Plat, Manor 78653

Dear Richard Rychlik,

We have conducted a review of the preliminary plat for the above-referenced project, submitted by Richard Rychlik and received by our office on February 18, 2022, for conformance with the City of Manor Code of Ordinances Chapter 10, Section 10.02 Exhibit A Subdivision Ordinance 263B. The Plans appear to be in general compliance with City Ordinance requirements and we therefore take no exception to their approval as presented.

Please submit a hard copy of the cover sheet to Scott Dunlop at the City of Manor for signatures. A copy of the signed cover sheet will be uploaded under project files on the my permit now website.

Review of this submittal does not constitute verification that all data, information and calculations supplied by the applicant are accurate, complete or adequate for the intended purpose. The engineer of record is solely responsible for the completeness, accuracy and adequacy of his/her submittal, whether or not City Engineers review the application for Ordinance compliance. Please call if you have any questions or need additional information.

Sincerely,

Pauline Gray, P.E. Senior Engineer

Vanline M Group

Jay Engineering, a Division of GBA



March 31, 2022

City of Manor Development Services

Notification for a Subdivision Preliminary Plat

Project Name: Palomino Development

Case Number: 2022-P-1403-PP Case Manager: Scott Dunlop

Contact: sdunlop@cityofmanor.org - 512-215-8262

The City of Manor Planning and Zoning Commission will be conducting a Regularly Scheduled meeting for the purpose of considering and acting upon on a Subdivision Preliminary Plat for Palomino Development near the intersection of N. FM 973 and Johnson Road, Manor, TX. The request will be posted on the agenda as follows:

<u>Public Hearing</u>: Conduct a public hearing on a Preliminary Plat for the Palomino Subdivision, one hundred eighteen (118) lots on 50.34 acres, more or less, out of the Greenbury Gates Survey No. 63, Abstract 315, and being located near the intersection of N. FM 973 and Johnson Road, Manor, TX. *Applicant*: BGE, Inc.

Owner: DR Horton

The Planning and Zoning Commission will meet at 6:30PM on April 13, 2022 at 105 East Eggleston Street in the City Hall Council Chambers.

You are being notified because you own property within 300 feet of the property for which this Subdivision Preliminary Plat has been filed. Comments may also be addressed to the email address or phone number above. Any communications received will be made available to the Commissioners during the discussion of this item.

USA - DEPT OF TRANSPORTATION CENTRAL LOGISTICS SERVICE AREA 2601 MEACHAM BV FORT WORTH, TX 76137 TOMMY & LIESL HOLCOMB P.O. BOX 504 MANOR, TX 78653 P.O. BOX 1209 MANOR, TX 78653

TURNING POINT FELLOWSHIP CHURCH 11805 JOHNSON ROAD TRAIL MANOR, TX 78653 DAN & MYRNA LEONARD 14815 JOHNSON ROAD TRAIL MANOR, TX 78653 JOHN & SANDY KERR 1301 LOST CREEK BLVD AUSTIN, TX 78746

HUE LAM BUDDHIST CENTER INC. 11901 JOHNSON ROAD TRAIL MANOR, TX 78653 MARGIE LEE HANDSEL P.O. BOX 852 MANOR, TX 78653

MANOR ISD P.O. BOX 359 MANOR, TX 78653

CONTINENTAL HOMES OF TEXAS LP 10700 PECAN PARK BLVD #400 AUSTIN, TX 78750 L4S LLC P.O. BOX 27791 AUSTIN, TX 78755 TOM TRAVER 11806 ARNHAMN LANE MANOR, TX 78653



AGENDA ITEM SUMMARY FORM

PROPOSED MEETING DATE: April 13, 2022

PREPARED BY: Scott Dunlop, Interim City Manager

DEPARTMENT: Administration

AGENDA ITEM DESCRIPTION:

Consideration, discussion, and possible action on a Preliminary Plat for the Shadowglen Subdivision, Phase 3, Sections 1 and 2, three hundred sixty one (361) lots on 103.73 acres, more or less, and being located near the intersection of Gregg Manor Road and Rector Loop, Manor, TX.

Applicant: Kimley-Horn & Associates

Owner: SG Land Holdings, LLC BACKGROUND/SUMMARY:

This plat has been approved by our engineers. It is along Rector Loop, just north of the intersection with Gregg Manor Road. This is sections 1 and 2 of Phase 3 of Shadowglen. There are 4 more sections in Phase 3, then Shadowglen is complete. It consists of 354 single family lots and 30.32 acres of open space and parkland.

LEGAL REVIEW: Not Applicable

FISCAL IMPACT: No PRESENTATION: No ATTACHMENTS: Yes

PlatLabels

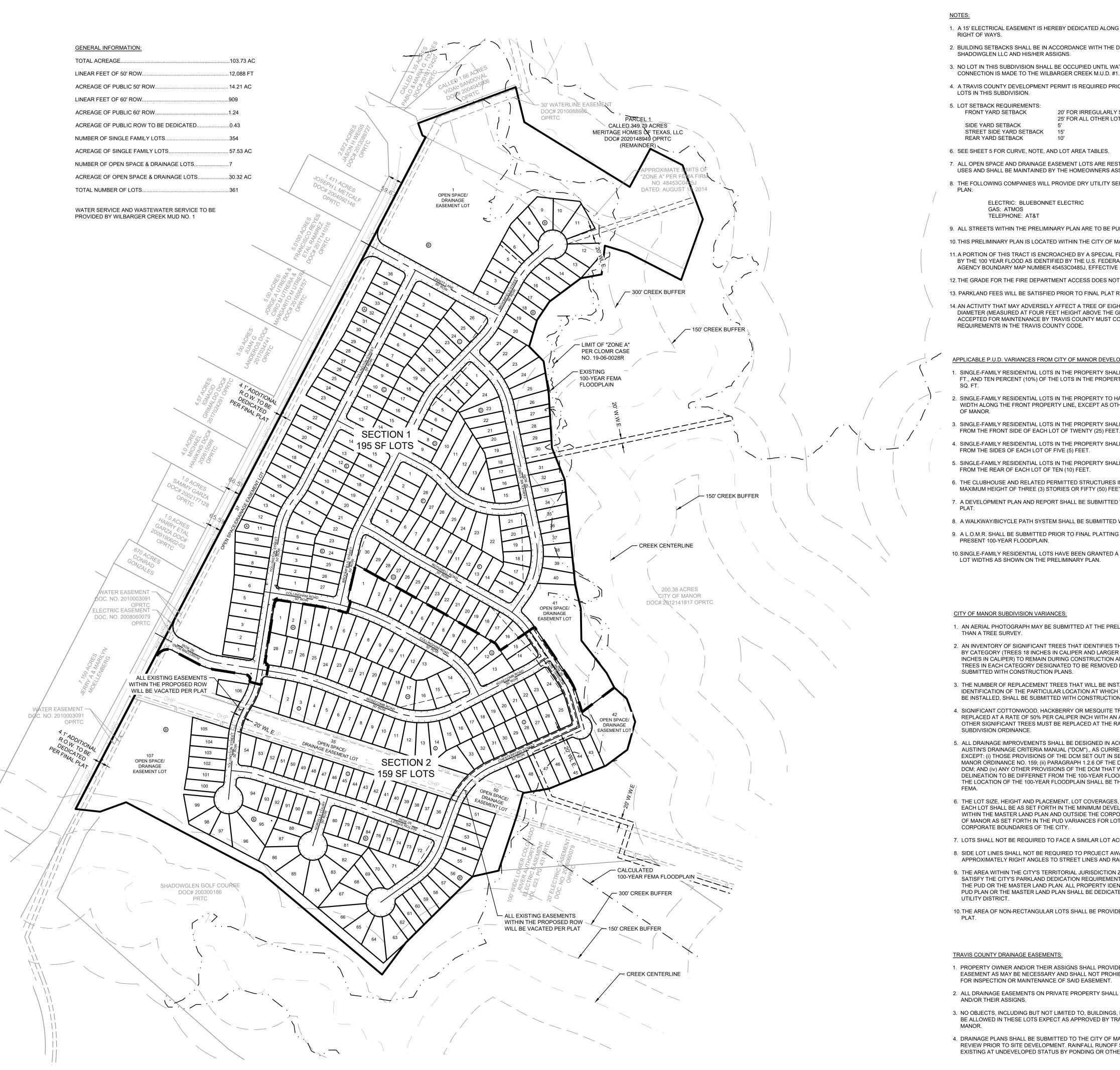
Engineer Comments

Conformance Letter

STAFF RECOMMENDATION:

It is City Staff's recommendation that the Planning and Zoning Commission approve a Preliminary Plat for the Shadowglen Subdivision, Phase 3, Sections 1 and 2, three hundred sixty-one (361) lots on 103.73 acres, more or less, and being located near the intersection of Gregg Manor Road and Rector Loop, Manor, TX.

PLANNING & ZONING COMMISSION: Recommend Approval Disapproval None



- 1. A 15' ELECTRICAL EASEMENT IS HEREBY DEDICATED ALONG AND ADJACENT TO ALL STREET RIGHT OF WAYS.
- 2. BUILDING SETBACKS SHALL BE IN ACCORDANCE WITH THE DESIGN GUIDELINES OF 2010
- SHADOWGLEN LLC AND HIS/HER ASSIGNS. 3. NO LOT IN THIS SUBDIVISION SHALL BE OCCUPIED UNTIL WATER AND WASTEWATER
- 4. A TRAVIS COUNTY DEVELOPMENT PERMIT IS REQUIRED PRIOR TO SITE DEVELOPMENT OF ANY LOTS IN THIS SUBDIVISION.
- 5. LOT SETBACK REQUIREMENTS: FRONT YARD SETBACK

TELEPHONE: AT&T

SIDE YARD SETBACK

- 20' FOR IRREGULARLY SHAPED LOTS 25' FOR ALL OTHER LOTS STREET SIDE YARD SETBACK REAR YARD SETBACK
- 6. SEE SHEET 5 FOR CURVE, NOTE, AND LOT AREA TABLES.
- 7. ALL OPEN SPACE AND DRAINAGE EASEMENT LOTS ARE RESTRICTED TO NON-RESIDENTIAL USES AND SHALL BE MAINTAINED BY THE HOMEOWNERS ASSOCIATION.
- 8. THE FOLLOWING COMPANIES WILL PROVIDE DRY UTILITY SERVICE FOR THIS PRELIMINARY

ELECTRIC: BLUEBONNET ELECTRIC GAS: ATMOS

- 9. ALL STREETS WITHIN THE PRELIMINARY PLAN ARE TO BE PUBLIC.
- 10. THIS PRELIMINARY PLAN IS LOCATED WITHIN THE CITY OF MANOR ETJ.
- 11. A PORTION OF THIS TRACT IS ENCROACHED BY A SPECIAL FLOOD HAZARD AREAS INUNDATED BY THE 100 YEAR FLOOD AS IDENTIFIED BY THE U.S. FEDERAL EMERGENCY MANAGEMENT AGENCY BOUNDARY MAP NUMBER 45453C0485J, EFFECTIVE DATE AUGUST 18, 2014.
- 12. THE GRADE FOR THE FIRE DEPARTMENT ACCESS DOES NOT EXCEED 10 PERCENT.
- 13. PARKLAND FEES WILL BE SATISFIED PRIOR TO FINAL PLAT RECORDING.
- 14. AN ACTIVITY THAT MAY ADVERSELY AFFECT A TREE OF EIGHT INCHES OR MORE IN TRUNK DIAMETER (MEASURED AT FOUR FEET HEIGHT ABOVE THE GROUND) IN A RIGHT-OF-WAY ACCEPTED FOR MAINTENANCE BY TRAVIS COUNTY MUST COMPLY WITH ALL STANDARDS AND REQUIREMENTS IN THE TRAVIS COUNTY CODE.

APPLICABLE P.U.D. VARIANCES FROM CITY OF MANOR DEVELOPMENT STANDARDS:


- . SINGLE-FAMILY RESIDENTIAL LOTS IN THE PROPERTY SHALL HAVE A MINIMUM OF 6,000 SQ. FT., AND TEN PERCENT (10%) OF THE LOTS IN THE PROPERTY TO HAVE A MINIMUM OF 5,000
- 2. SINGLE-FAMILY RESIDENTIAL LOTS IN THE PROPERTY TO HAVE A MINIMUM OF 50 FEET OF WIDTH ALONG THE FRONT PROPERTY LINE, EXCEPT AS OTHERWISE APPROVED BY THE CITY
- 3. SINGLE-FAMILY RESIDENTIAL LOTS IN THE PROPERTY SHALL HAVE A MINIMUM SETBACK FROM THE FRONT SIDE OF EACH LOT OF TWENTY (25) FEET.
- 4. SINGLE-FAMILY RESIDENTIAL LOTS IN THE PROPERTY SHALL HAVE A MINIMUM SETBACK FROM THE SIDES OF EACH LOT OF FIVE (5) FEET.
- 5. SINGLE-FAMILY RESIDENTIAL LOTS IN THE PROPERTY SHALL HAVE A MINIMUM SETBACK FROM THE REAR OF EACH LOT OF TEN (10) FEET.
- 6. THE CLUBHOUSE AND RELATED PERMITTED STRUCTURES IN THE SPACE SHALL HAVE A MAXIMUM HEIGHT OF THREE (3) STORIES OR FIFTY (50) FEET.
- 7. A DEVELOPMENT PLAN AND REPORT SHALL BE SUBMITTED WITH THE FILING OF EACH FINAL
- 8. A WALKWAY/BICYCLE PATH SYSTEM SHALL BE SUBMITTED WITH THE FILING OF FINAL PLAT.
- 9. A L.O.M.R. SHALL BE SUBMITTED PRIOR TO FINAL PLATTING OF ANY LOT LOCATED WITHIN THE PRESENT 100-YEAR FLOODPLAIN.
- 10. SINGLE-FAMILY RESIDENTIAL LOTS HAVE BEEN GRANTED A VARIANCE FROM THE MINIMUM LOT WIDTHS AS SHOWN ON THE PRELIMINARY PLAN.

CITY OF MANOR SUBDIVISION VARIANCES:

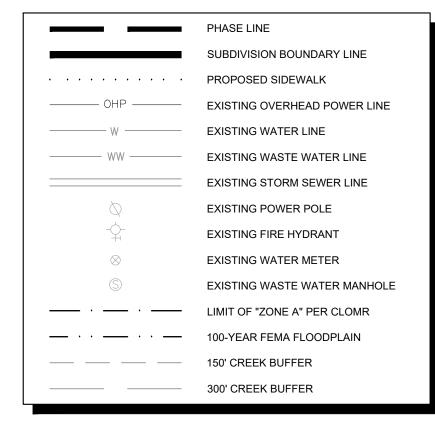
- 1. AN AERIAL PHOTOGRAPH MAY BE SUBMITTED AT THE PRELIMINARY PLAT STAGE RATHER
- 2. AN INVENTORY OF SIGNIFICANT TREES THAT IDENTIFIES THE NUMBER OF SIGNIFICANT TREES BY CATEGORY (TREES 18 INCHES IN CALIPER AND LARGER AND TREES BETWEEN 8 AND 18 INCHES IN CALIPER) TO REMAIN DURING CONSTRUCTION AND THE NUMBER OF SIGNIFICANT TREES IN EACH CATEGORY DESIGNATED TO BE REMOVED DURING CONSTRUCTION SHALL BE SUBMITTED WITH CONSTRUCTION PLANS.
- 3. THE NUMBER OF REPLACEMENT TREES THAT WILL BE INSTALLED, WITHOUT THE IDENTIFICATION OF THE PARTICULAR LOCATION AT WHICH THE REPLACEMENT TREES SHALL BE INSTALLED, SHALL BE SUBMITTED WITH CONSTRUCTION PLANS.
- 4. SIGNIFICANT COTTONWOOD, HACKBERRY OR MESQUITE TREES REMOVED SHALL BE REPLACED AT A RATE OF 50% PER CALIPER INCH WITH AN APPROVED HARDWOOD TREE. ALL OTHER SIGNIFICANT TREES MUST BE REPLACED AT THE RATIOS DEFINED IN THE CITY'S SUBDIVISION ORDINANCE.
- 5. ALL DRAINAGE IMPROVEMENTS SHALL BE DESIGNED IN ACCORDANCE WITH THE CITY OF AUSTIN'S DRAINAGE CRITERIA MANUAL ("DCM")., AS CURRENTLY AMENDED, SAVE AND EXCEPT: (i) THOSE PROVISIONS OF THE DCM SET OUT IN SECTION 41(b)(i) OF THE CITY OF MANOR ORDINANCE NO. 159; (ii) PARAGRAPH 1.2.6 OF THE DCM; (iii) PARAGRAPH 2.2.1.E OF THE DCM; AND (iv) ANY OTHER PROVISIONS OF THE DCM THAT WOULD CAUSE THE FLOOD PLAIN DELINEATION TO BE DIFFERNET FROM THE 100-YEAR FLOODPLAIN ESTABLISHED BY FEMA. THE LOCATION OF THE 100-YEAR FLOODPLAIN SHALL BE THE LOCATION ESTABLISHED BY
- 6. THE LOT SIZE, HEIGHT AND PLACEMENT, LOT COVERAGES, PARKING, AND LANDSCAPING FOR EACH LOT SHALL BE AS SET FORTH IN THE MINIMUM DEVELOPMENT STANDARDS FOR LOTS WITHIN THE MASTER LAND PLAN AND OUTSIDE THE CORPORATE BOUNDARIES OF THE CITY OF MANOR AS SET FORTH IN THE PUD VARIANCES FOR LOTS WITHIN THE PUD AND THE CORPORATE BOUNDARIES OF THE CITY.
- 7. LOTS SHALL NOT BE REQUIRED TO FACE A SIMILAR LOT ACROSS THE STREET.
- 8. SIDE LOT LINES SHALL NOT BE REQUIRED TO PROJECT AWAY FROM THE FRONT LOT LINE AT APPROXIMATELY RIGHT ANGLES TO STREET LINES AND RADIAL TO CURVED STREET LINES.
- 9. THE AREA WITHIN THE CITY'S TERRITORIAL JURISDICTION ZONED DISTRICT "O-S" SHALL SATISFY THE CITY'S PARKLAND DEDICATION REQUIREMENTS FOR ALL LAND SHOWN WITHIN THE PUD OR THE MASTER LAND PLAN. ALL PROPERTY IDENTIFIED AS OPEN SPACE ON THE PUD PLAN OR THE MASTER LAND PLAN SHALL BE DEDICATED TO THE CITY OR TO A MUNICIPAL
- 10. THE AREA OF NON-RECTANGULAR LOTS SHALL BE PROVIDED WITH THE FILING OF A FINAL

TRAVIS COUNTY DRAINAGE EASEMENTS

- 1. PROPERTY OWNER AND/OR THEIR ASSIGNS SHALL PROVIDE FOR ACCESS TO THE DRAINAGE EASEMENT AS MAY BE NECESSARY AND SHALL NOT PROHIBIT ACCESS BY TRAVIS COUNTY FOR INSPECTION OR MAINTENANCE OF SAID EASEMENT.
- 2. ALL DRAINAGE EASEMENTS ON PRIVATE PROPERTY SHALL BE MAINTAINED BY THE OWNER AND/OR THEIR ASSIGNS.
- 3. NO OBJECTS, INCLUDING BUT NOT LIMITED TO, BUILDINGS, FENCES, OR LANDSCAPING SHALL BE ALLOWED IN THESE LOTS EXPECT AS APPROVED BY TRAVIS COUNTY AND THE CITY OF
- 4. DRAINAGE PLANS SHALL BE SUBMITTED TO THE CITY OF MANOR AND TRAVIS COUNTY FOR REVIEW PRIOR TO SITE DEVELOPMENT. RAINFALL RUNOFF SHALL BE HELD TO THE AMOUNT EXISTING AT UNDEVELOPED STATUS BY PONDING OR OTHER APPROVED METHODS.



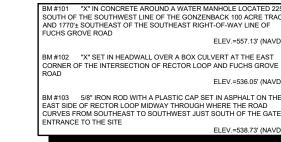
LEGEND



TRAVIS COUNTY NOTES:

- 1. NO CUT OR FILL ON ANY LOT MAY EXCEED EIGHT FEET, EXCLUDING DRIVEWAYS, A BUILDING STRUCTURE'S FOOTPRINT, OR A PARKING AREA FOOTPRINT, IN ACCORDANCE WITH THE TRAVIS COUNTY CODE.
- 2. AS DEPICTED ON THE PLAT, EACH PROTECTIVE EASEMENT FROM A CRITICAL ENVIRONMENTAL FEATURE, INCLUDING A CAVE, SINKHOLE, POINT RECHARGE FEATURE, BLUFF, CANYON RIMROCK FEATURE, WETLAND, AND SPRING MUST REMAIN IN ITS EXISTING, UNDEVELOPED, NATURAL STATE. NATURAL VEGETATIVE COVER MUST BE RETAINED. CONSTRUCTION ACTIVITIES. WASTEWATER DISPOSAL, AND WASTEWATER IRRIGATION ARE PROHIBITED WITHIN A PROTECTIVE EASEMENT. A RESIDENTIAL LAWN OR HIKING TRAIL IS ALLOWED IF IT'S LOCATED AT LEAST 50 FEET FROM THE EDGE OF A CRITICAL ENVIRONMENTAL FEATURE IN ACCORDANCE WITH THE TRAVIS COUNTY CODE.
- 3. AS DEPICTED ON THE PLAT, THE SETBACK AREA IDENTIFIED FOR EACH WATERWAY IS A PROTECTIVE EASEMENT THAT MUST REMAIN UNDEVELOPED AND ACTIVITIES MUST BE LIMITED WITHIN THE EASEMENT. THE PROTECTIVE EASEMENT MUST REMAIN FREE OF CONSTRUCTION, DEVELOPMENT, AND OTHER ALTERATIONS EXCEPT WHEN SPECIFICALLY APPROVED IN A TRAVIS COUNTY DEVELOPMENT PERMIT.
- 4. BEFORE BEGINNING CONSTRUCTION ACTIVITIES ON A SUBDIVISION LOT, THE OWNER MUST OBTAIN A TRAVIS COUNTY DEVELOPMENT PERMIT AND, WHEN APPLICABLE, IMPLEMENT A STORM WATER POLLUTION PREVENTION PLAN (SWP3). THE SWP3 REQUIRES IMPLEMENTATION OF TEMPORARY AND PERMANENT BEST MANAGEMENT PRACTICES, INCLUDING EROSION AND SEDIMENT CONTROLS, FOR PROTECTION OF STORM WATER RUNOFF QUALITY, IN ACCORDANCE WITH THE TRAVIS COUNTY CODE.
- 5. THE OWNER IS RESPONSIBLE FOR MAINTAINING AND OPERATING ALL PERMANENT WATER QUALITY CONTROLS IN COMPLIANCE WITH ALL APPLICABLE STANDARDS AND REQUIREMENTS OF THE TRAVIS COUNTY CODE.
- 6. ALL DRIVEWAYS SHALL BE CONSTRUCTED IN ACCORDANCE WITH THE REQUIREMENTS OF TRAVIS COUNTY.
- 7. SLOPE EASEMENT DEDICATION WILL BE REQUIRED FOR FILL/CUT SLOPES SUPPORTING ROADWAYS WHICH EXTEND BEYOND THE RIGHT-OF-WAY
- 8. WITHIN A SIGHT LINE EASEMENT ANY OBSTRUCTION OF SIGHT LINE BY VEGETATION, FENCING, EARTHWORK, BUILDINGS, SIGNS OR ANY OTHER OBJECT WHICH IS DETERMINED TO CAUSE A TRAFFIC HAZARD IS PROHIBITED AND MAY BE REMOVED BY ORDER OF THE TRAVIS COUNTY COMMISSIONERS COURT AT THE OWNERS EXPENSE. THE PROPERTY OWNER IS TO MAINTAIN AN UNOBSTRUCTED VIEW CORRIDOR WITHIN THE BOUNDS OF SUCH EASEMENT AT
- 9. A SETBACK SHALL BE PROVIDED FOR ALL DETENTION, RETENTION, AND WATER QUALITY FACILITIES FOR SINGLE-FAMILY OR DUPLEX RESIDENTIAL DEVELOPMENT. NO SUCH FACILITY SHALL BE LOCATED WITHIN 50 FT OF A RESIDENTIAL STRUCTURE.
- 10. PUBLIC SIDEWALKS BUILT TO CITY OF MANOR AND TRAVIS COUNTY STANDARDS ARE REQUIRED. FAILURE TO CONSTRUCT THE REQUIRED SIDEWALK(S) MAY RESULT IN THE WITHHOLDING OF CERTIFICATES OF OCCUPANCY, BUILDING PERMITS, OR UTILITY CONNECTIONS BY THE GOVERNING BODY OR UTILITY COMPANY. VERIFICATION LETTER THAT SIDEWALKS MEET ADA REQUIREMENTS WILL BE REQUIRED.

BENCHMARKS





WARNING: CONTRACTOR IS TO VERIFY PRESENCE AND EXACT LOCATION OF ALL UTILITIES

JASON B. REECE

SHEET NUMBER



Texas Engineering Firm #4242

1500 County Road 269 Leander, TX 78641

PO Box 2029 Leander, TX 78646-2029

Date: Monday, February 28, 2022

Jason Reece Kimley Horn 10814 Jollyville Road Austin 78759 Jason.Reece@kimley-horn.com

Permit Number 2018-P-1154-PP

Job Address: Shadowglen Phase 3 Section 1 & 2 Preliminary Plan, Manor 78653

Dear Jason Reece,

We have conducted a review of the preliminary plat for the above-referenced project, submitted by Jason Reece and received by our office on February 03, 2022, for conformance with the City of Manor Code of Ordinances Chapter 10, Section 10.02 Exhibit A Subdivision Ordinance 263B. The Plans appear to be in general compliance with City Ordinance requirements and we therefore take no exception to their approval as presented.

Please submit a hard copy of the cover sheet to Scott Dunlop at the City of Manor for signatures. A copy of the signed cover sheet will be uploaded under project files on the my permit now website.

Review of this submittal does not constitute verification that all data, information and calculations supplied by the applicant are accurate, complete or adequate for the intended purpose. The engineer of record is solely responsible for the completeness, accuracy and adequacy of his/her submittal, whether or not City Engineers review the application for Ordinance compliance. Please call if you have any questions or need additional information.

Sincerely,

Pauline Gray, P.E. Senior Engineer

Vanline M Group

Jay Engineering, a Division of GBA

Juan Landeros

13700 Rector Loop Manor, TX 78653

Francisco Reyes Ramirez Et Al

11109 Liberty Farms Austin, TX 78754

Joseph & Carol Me

13550 Carpenter Lane Manchaca, TX 78652

Conrad Gonzales

PO Box 35 Manor, TX 78653

Vidal Sandoval

13905 RECTOR LOOP Manor, TX 78653

Aus-Tex Parts Service Ltd

Javier Aguillon & Monges Blanc 13417 RECTOR LOOP Manor, TX 78653

Michael Hawkins

13606 RECTOR LOOP Manor, TX 78653

Ignacio Grimaldo

11800 Bastrop St

Manor, TX 78653

Jorge, Ciro, & Margarito Utrera 13718 RECTOR LOOP Manor, TX 78653

Antonio Angel & Maria Hernandez

13913 RECTOR LOOP Manor, TX 78653

Jerry & Marilyn Moellenberg

PO Box 156

Manor, TX 78653

Pablo & Maria Flores

Harry & Sammy Garza

13514 RECTOR LOOP

Manor, TX 78653

13909 RECTOR LOOP Manor, TX 78653

Jason Weiss

13918 Rector Loop Manor, TX 78653

City of Manor

PO Box J Manor, TX 78653

Cottonwood Holdings, Ltd c/o **Dwyer Realty Co**

9900 US Hwy 290 E Manor, TX 78653

Shadowglen Golf LP

12801 Lexington St

Manor, TX 78653

13245 Gregg Manor Rd Manor, TX 78653

Theresa Zezulka













March 31, 2022

City of Manor Development Services

Notification for a Subdivision Preliminary Plat

Project Name: Shadowglen Subdivision Phase 3, Sections 1 and 2

Case Number: 2018-P-1154-PP Case Manager: Scott Dunlop

Contact: sdunlop@cityofmanor.org - 512-215-8262

The City of Manor Planning and Zoning Commission will be conducting a Regularly Scheduled meeting for the purpose of considering and acting upon on a Subdivision Preliminary Plat for the Shadowglen Subdivision near the intersection of Gregg Manor Road and Rector Loop, Manor, TX. The request will be posted on the agenda as follows:

<u>Public Hearing</u>: Conduct a public hearing on a Preliminary Plat for the Shadowglen Subdivision, Phase 3, Sections 1 and 2, three hundred sixty one (361) lots on 103.73 acres, more or less, and being located near the intersection of Gregg Manor Road and Rector Loop, Manor, TX.

Applicant: Kimley-Horn & Associates Owner: SG Land Holdings, LLC

The Planning and Zoning Commission will meet at 6:30PM on April 13, 2022 at 105 East Eggleston Street in the City Hall Council Chambers.

You are being notified because you own property within 300 feet of the property for which this Subdivision Preliminary Plat has been filed. Comments may also be addressed to the email address or phone number above. Any communications received will be made available to the Commissioners during the discussion of this item.



Texas Engineering Firm #4242

Date: Wednesday, November 14, 2018

Jason Reece Kimley Horn 10814 Jollyville Road Austin 78759 Jason.Reece@kimley-horn.com

Permit Number 2018-P-1154-PP Job Address: Shadowglen Phase 3 Section 1 & 2 Preliminary Plan, Manor, TX. 78653

Dear Jason Reece,

The first submittal of the Shadowglen Phase 3 Section 1 & 2 Preliminary Plan (*Preliminary Plan*) submitted by Kimley Horn and received on February 03, 2022, have been reviewed for compliance with the City of Manor Subdivision Ordinance 263B.

1500 County Road 269 Leander, TX 78641

PO Box 2029 Leander, TX 78646-2029 11/14/2018 4:58:19 PM Shadowglen Phase 3 Section 1 & 2 Preliminary Plan 2018-P-1154-PP Page 2

Engineer Review

The review of the submittal package has resulted in the following comments. Should you have any questions or require additional information regarding any of these comments, please contact Pauline Gray, P.E. by telephone at (512) 259-3882 or by email at pgray@gbateam.com.

- 1. Per City of Manor Code of Ordinances Chapter 10, Section 10.02 Exhibit A Subdivision Ordinance 263B Section 22(c)(2)(iii), Significant Trees, within the boundaries of the subdivision and of 8-inch caliper and larger, shall be shown accurately to the nearest one (I) foot, Critical Root Zones of these trees shall also be shown on the preliminary plat.
- 2. Per City of Manor Code of Ordinances Chapter 10, Section 10.02 Exhibit A Subdivision Ordinance 263B Section 22(c)(2)(vii), the locations, sizes and descriptions of all existing utilities, including but not limited to wastewater lines, lift stations, wastewater and storm sewer manholes, waterlines, water storage tanks, and wells within the subdivision, and/or adjacent thereto should be shown on the preliminary plat.
- 3. Per City of Manor Code of Ordinances Chapter 10, Section 10.02 Exhibit A Subdivision Ordinance 263B Section 22(c)(3)(iii), the locations, dimensions, names and descriptions of all proposed streets, alleys, parks, nature preserves, open spaces, blocks, lots, reservations, easements, and rights-of-way; and areas within the subdivision, indicating the connection to or continuation of other improvements in adjacent subdivisions be shown on the preliminary plat.
- 4. Per City of Manor Code of Ordinances Chapter 10, Section 10.02 Exhibit A Subdivision Ordinance 263B Section 22(c)(3)(vii), Significant Trees to remain during construction showing the Critical Root Zones as solid circles, and Significant Trees designated to be removed showing the Critical Root Zones as dashed circles on the preliminary plat.
- 5. Per City of Manor Code of Ordinances Chapter 10, Section 10.02 Exhibit A Subdivision Ordinance 263B Section 22(c)(3)(viii), Replacement Trees shall be shown on the Preliminary Plat based on a replacement ratio (inches removed to inches planted) of:
- a) 1:2 for Significant Trees eighteen (18) inches in caliper and larger, and
- b) 1: 1 for Significant Trees between eight (8) and eighteen (18) in caliper.
- c) Replacement Trees shall not be required for the removal of trees smaller than eight (8) inches in caliper. The removal of Significant Trees larger than eighteen inches in caliper require Commission approval.
- 6. Per City of Manor Code of Ordinances Chapter 10, Section 10.02 Exhibit A Subdivision Ordinance 263B Section 22(c)(4)(iv), Traffic Impact Analysis (TIA), consistent with the City of Austin Transportation Criteria Manual is required. A scoping meeting must be conducted with City Staff prior to assembly of the TIA document.
- 7. Per City of Manor Code of Ordinances Chapter 10, Section 10.02 Exhibit A Subdivision Ordinance 263B Section 22(c)(3)(vi), the lengths of each proposed property line of all lots. The area of each non-rectangular lot shall be provided.
- 8. Some of the drawings appear to be cut off. Adding matchlines where applicable may help to clarify where each section is located.
- 9. The MUD number that will serve the proposed project is not listed on under the General Information on Sheet 2.

11/14/2018 4:58:19 PM Shadowglen Phase 3 Section 1 & 2 Preliminary Plan 2018-P-1154-PP Page 3

- 10. Clearly differentiate between existing and proposed waterline and wastewater lines.
- 11. Clearly show where the proposed waterline and wastewater lines will tie in to the existing systems.
- 12. The following comments pertain to the requested variances:
 - i. The lot sizes have been determined for the entire Shadowglen Development. Per the Development Agreement (DA), 25% can be 5,000 sf, 20% can be 5,500 sf, 20% can be 6,000 sf, 20% can be 6,500 sf, 7.5% can be 7,400 sf and 7.5% can be 8,000 sf. These are percentages for what has been already been constructed and approved. It should be shown how many of each lot type has already been constructed and approved and how many are proposed with this Phase.
 - ii. There are set percentages for lot widths that need to be followed: 15% = 65 ft, 20%=60 ft, 20%=55 ft, 20%=50 ft and 25%=40 ft. You can deviate from those percentages +/- 5%. It would be helpful to have a table of where the development currently is and what it will be at with the proposed lots.
 - iii. Is taken from the DA and is fine.
 - iv. Is taken from the DA and is fine.
 - v. Is taken from the DA and is fine.
 - vi. Is taken from the DA and is fine.
 - vii. This needs to be clarified as to what the development plan and report are. Would this show the lot sizes and widths for Shadowglen overall?
- viii. Clarify what was revoked.
- ix. Would full construction plan sets be submitted for the pathways?
- x. Is ok.
- xi. Please provide documentation as to when the variance request was granted along with a copy of the approved request.
- 13. There appears to be now variance process in the DA so the only way to have any new variances approved would be through an amendment to the DA. There are already agreed to variances in the DA, so if additional ones are requested the DA would need to be amended.
- 14. It is highly unlikely that any waivers to deviate from the DA will be granted.
- 15. Parkland is required to be dedicated with Phase 3 of Shadowglen and should be consistent with Exhibit I of the DA. For Phase 3, 6.4 acres of greenbelt trails/linear parks and 8.5 acre community park is required.

Please revise the project plans to address the comments noted above. Following revision, please upload one full set of the revised drawings in PDF format. Please include a comment response narrative indicating how comments have been addressed with your plan resubmittal. To access your project online, please go to www.mygovernmentonline.org and use the online portal to upload your drawings in PDF format.

Additional comments may be generated as requested information is provided. Review of this submittal does not constitute verification that all data, information and calculations supplied by the applicant are accurate, complete, or adequate for the intended purpose. The engineer of record is solely responsible for the completeness, accuracy, and adequacy of his/her submittal, whether or not City Engineers review the application for Ordinance compliance.

Thank you,



Item 22.

11/14/2018 4:58:19 PM Shadowglen Phase 3 Section 1 & 2 Preliminary Plan 2018-P-1154-PP Page 4

Pauline Gray, P.E. Senior Engineer Jay Engineering, a Division of GBA

Kimley»Horn

February 18, 2019

City of Manor Pauline Gray, P.E. 105 E. Eggleston Street Manor, TX 78653

RE: Preliminary Plan for Shadowglen Phase 3 (Permit No. 2018-P-1154-PP)

Section 1 & 2

Manor, Texas 78653

Dear Ms. Gray:

Please accept this Comment Response Letter for the above reference project. This submittal is in response to the comments provided by the City of Manor on November 14, 2018. The original comments have also been included below, for reference.

Comment 1. Significant Trees, within the boundaries of the subdivision and of 8-inch caliper and

larger, shall be shown accurately to the nearest one (I) foot, Critical Root Zones of these

trees shall also be shown on the preliminary plat.

Response: A tree survey has been included with this submittal.

Comment 2. The locations, sizes and descriptions of all existing utilities, including but not limited to

wastewater lines, lift stations, wastewater and storm sewer manholes, waterlines, water storage tanks, and wells within the subdivision, and/or adjacent thereto should be shown

on the preliminary plat.

Response: All existing utilities have been shown and labeled.

Comment 3. The locations, dimensions, names and descriptions of all proposed streets, alleys, parks,

nature preserves, open spaces, blocks, lots, reservations, easements, and rights-of-way; and areas within the subdivision, indicating the connection to or continuation of other

improvements in adjacent subdivisions be shown on the preliminary plat

Response: Proposed street names, easements, right-of-way and dimensions have been shown

on the Preliminary Plan.

Comment 4. Significant Trees to remain during construction showing the Critical Root Zones as solid

circles, and Significant Trees designated to be removed showing the Critical Root Zones

as dashed circles on the preliminary plat.

Response: All Significant Trees within the project limits to remain and/or removed have been

shown with this submittal.





- **Comment 5.** The Replacement Trees shall be shown on the Preliminary Plat based on a replacement ratio (inches removed to inches planted) of:
 - a) 1:2 for Significant Trees eighteen (18) inches in caliper and larger, and
 - b) 1:1 for Significant Trees between eight (8) and eighteen (18) in caliper.
 - c) Replacement Trees shall not be required for the removal of trees smaller than eight

 (8) inches in caliper. The removal of Significant Trees larger than eighteen inches in caliper require Commission approval
- Response: The Development Agreement requires a minimum of 2 2" caliper trees to be planted for each residential lot.
- **Comment 6.** A Traffic Impact Analysis (TIA), consistent with the City of Austin Transportation Criteria Manual is required. A scoping meeting must be conducted with City Staff prior to assembly of the TIA document.
- Response: TIA Scope has been approved and will be submitted as soon as it has been completed.
- **Comment 7.** Provide the lengths of each proposed property line of all lots. The area of each non-rectangular lot shall be provided
- Response: Lengths are depicted for each proposed property line for all lots except for future lots on Sheet 3 & 4. Area for every lot is provided in Sheet 5.
- **Comment 8.** Some of the drawings appear to be cut off. Adding match lines where applicable may help to clarify where each section is located
- Response: Match lines have been added. In addition, a Key Map is provided on each sheet where drawings are cut off.
- **Comment 9.** The MUD number that will serve the proposed project is not listed on under the General Information on Sheet 2.
- Response: The MUD that will serve the proposed project is Wilbarger Creek M.U.D. #1 and is noted in Note 3 on Sheet 2.
- **Comment 10.** Clearly differentiate between existing and proposed waterline and wastewater lines.
- Response: All proposed utilities are shown in bold and existing utilities are thin.
- **Comment 11.** Clearly show where the proposed waterline and wastewater lines will tie in to the existing systems.
- Response: The proposed wastewater connection tie-in location is shown on Sheet EX-L and the proposed water tie-in locations are shown on Sheet EX-J.
- **Comment 12.** The following comments pertain to the requested variances:
 - i. The lot sizes have been determined for the entire Shadowglen Development. Per the Development Agreement (DA), 25% can be 5,000 sf, 20% can be 5,500 sf, 20% can be 6,000 sf, 20% can be 6,500 sf, 7.5% can be 7,400 sf and 7.5% can be



Page 3

8,000 sf. These are percentages for what has been already been constructed and approved. It should be shown how many of each lot type has already been constructed and approved and how many are proposed with this Phase.

Response: This information was shown on the Cover Sheet (Sheet #1) just under the Vicinity Map.

ii. There are set percentages for lot widths that need to be followed: 15% = 65 ft, 20%=60 ft, 20%=55 ft, 20%=50 ft and 25%=40 ft. You can deviate from those percentages +/- 5%. It would be helpful to have a table of where the development currently is and what it will be at with the proposed lots.

Response: This information was shown on the Cover Sheet (Sheet #1) just under the Vicinity Map.

iii. Is taken from the DA and is fine.

Response: Noted

iv. Is taken from the DA and is fine.

Response: Noted

v. Is taken from the DA and is fine.

Response: Noted

vi. Is taken from the DA and is fine.

Response: Noted

vii. This needs to be clarified as to what the development plan and report are. Would this show the lot sizes and widths for Shadowglen overall?

Response: The report and development plan were submitted with the initial

submittal of the Preliminary Plan review.

viii. Clarify what was revoked.

Response: This noted was copied from Phase 2 Preliminary Plan. This note

has been removed.

ix. Would full construction plan sets be submitted for the pathways?

Response: Yes, a full separate construction plan set will be submitted for the

pathways.

x. Is ok.

Response: Noted

xi. Please provide documentation as to when the variance request was granted along with a copy of the approved request.

along with a copy of the approved request

Response: This noted was copied from Phase 2 Preliminary Plan. There are no new variance being requested. The variance as discussed in the general notes refers to the existing approved PUD variances.

Comment 13. There appears to be now variance process in the DA so the only way to have any new variances approved would be through an amendment to the DA. There are already agreed to variances in the DA, so if additional ones are requested the DA would need to be amended



Page 4

Response: No additional waivers to deviate from the Development Agreement are being

requested at this time.

Comment 14. It is highly unlikely that any waivers to deviate from the DA will be granted.

Response: No additional waivers to deviate from the Development Agreement are being

requested at this time.

Comment 15. Parkland is required to be dedicated with Phase 3 of Shadowglen and should be

consistent with Exhibit I of the DA. For Phase 3, 6.4 acres of greenbelt trails/linear parks

and 8.5-acre community park is required.

Response: Lot 1 in Section 1 (7.7 acres) will be utilized for the amenity center and detention

pond. The subsequent sections of Shadowglen Phase 3 will satisfy the remaining

parkland requirements.

Please contact me at 512-551-1839 if additional information is required.

Sincerely,

KIMLEY-HORN AND ASSOCIATES, INC.

Jason Reece, P.E. Project Manager



Texas Engineering Firm #4242

Date: Wednesday, March 27, 2019

Jason Reece Kimley Horn 10814 Jollyville Road Austin 78759 Jason.Reece@kimley-horn.com

Permit Number 2018-P-1154-PP

Job Address: Shadowglen Phase 3 Section 1 & 2 Preliminary Plan, Manor 78653

Dear Jason Reece,

The subsequent submittal of the Shadowglen Phase 3 Section 1 & 2 Preliminary Plan submitted by Kimley Horn and received on February 03, 2022, have been reviewed for compliance with the City of Manor Subdivision Ordinance 263B. We can offer the following comments based upon our review (satisfied comments stricken, new or outstanding comments in bold):

1500 County Road 269 Leander, TX 78641

PO Box 2029 Leander, TX 78646-2029

Item 22.

Engineer Review

The following comments have been provided by Pauline Gray, P.E.. Should you have any questions or require additional information regarding any of these comments, please contact Pauline Gray, P.E. by telephone at (512) 259-3882 or by email at pgray@gbateam.com.

- 1. Per City of Manor Code of Ordinances Chapter 10, Section 10.02 Exhibit A Subdivision Ordinance 263B Section 22(c)(2)(iii), Significant Trees, within the boundaries of the subdivision and of 8 inch caliper and larger, shall be shown accurately to the nearest one (I) foot, Critical Root Zones of these trees shall also be shown on the preliminary plat.
- 2. Per City of Manor Code of Ordinances Chapter 10, Section 10.02 Exhibit A Subdivision Ordinance 263B Section 22(c)(2)(vii), the locations, sizes and descriptions of all existing utilities, including but not limited to wastewater lines, lift stations, wastewater and storm sewer manholes, waterlines, water storage tanks, and wells within the subdivision, and/or adjacent thereto should be shown on the preliminary plat.
- 3. Per City of Manor Code of Ordinances Chapter 10, Section 10.02 Exhibit A Subdivision Ordinance 263B Section 22(c)(3)(iii), the locations, dimensions, names and descriptions of all proposed streets, alleys, parks, nature preserves, open spaces, blocks, lots, reservations, easements, and rights of way; and areas within the subdivision, indicating the connection to or continuation of other improvements in adjacent subdivisions be shown on the preliminary plat.
- 4. Per City of Manor Code of Ordinances Chapter 10, Section 10.02 Exhibit A Subdivision Ordinance 263B Section 22(c)(3)(vii), Significant Trees to remain during construction showing the Critical Root Zones as solid circles, and Significant Trees designated to be removed showing the Critical Root Zones as dashed circles on the preliminary plat.
- 5. Per City of Manor Code of Ordinances Chapter 10, Section 10.02 Exhibit A Subdivision Ordinance 263B Section 22(c)(3)(viii), Replacement Trees shall be shown on the Preliminary Plat based on a replacement ratio (inches removed to inches planted) of:
- a) 1:2 for Significant Trees eighteen (18) inches in caliper and larger, and
- b) 1: 1 for Significant Trees between eight (8) and eighteen (18) in caliper.
- c) Replacement Trees shall not be required for the removal of trees smaller than eight (8) inches in caliper. The removal of Significant Trees larger than eighteen inches in caliper require Commission approval.

- 6. Per City of Manor Code of Ordinances Chapter 10, Section 10.02 Exhibit A Subdivision Ordinance 263B Section 22(c)(4)(iv), Traffic Impact Analysis (TIA), consistent with the City of Austin Transportation Criteria Manual is required. A scoping meeting must be conducted with City Staff prior to assembly of the TIA document.
- 7. Per City of Manor Code of Ordinances Chapter 10, Section 10.02 Exhibit A Subdivision Ordinance 263B Section 22(c)(3)(vi), the lengths of each proposed property line of all lots. The area of each non-rectangular lot shall be provided.
- 8. Some of the drawings appear to be cut off. Adding matchlines where applicable may help to clarify where each section is located.
- 9. The MUD number that will serve the proposed project is not listed on under the General Information on Sheet 2. (See upper left corner of sheet).
- 10. Clearly differentiate between existing and proposed waterline and wastewater lines.
- 11. Clearly show where the proposed waterline and wastewater lines will tie in to the existing systems.
- 12. The following comments pertain to the requested variances:
 - i. The lot sizes have been determined for the entire Shadowglen Development. Per the Development Agreement (DA), 25% can be 5,000 sf, 20% can be 5,500 sf, 20% can be 6,000 sf, 20% can be 6,500 sf, 7.5% can be 7,400 sf and 7.5% can be 8,000 sf. These are percentages for what has been already been constructed and approved. It should be shown how many of each lot type has already been constructed and approved and how many are proposed with this Phase.
 - ii. There are set percentages for lot widths that need to be followed: 15% = 65 ft, 20%=60 ft, 20%=55 ft, 20%=50 ft and 25%=40 ft. You can deviate from those percentages +/- 5%. It would be helpful to have a table of where the development currently is and what it will be at with the proposed lots.
 - iii. Is taken from the DA and is fine.
 - iv. Is taken from the DA and is fine.
 - v. Is taken from the DA and is fine.
 - vi. Is taken from the DA and is fine.
- vii. This needs to be clarified as to what the development plan and report are. Would this show the lot sizes and widths for Shadowglen overall?
- viii. Clarify what was revoked.
- ix. Would full construction plan sets be submitted for the pathways?
- x. Is ok.
- xi. Please provide documentation as to when the variance request was granted along with a copy of the approved request.
- 13. There appears to be a new variance process in the DA so the only way to have any new variances approved would be through an amendment to the DA. There are already agreed to variances in the DA, so if additional ones are requested the DA would need to be amended.
- 14. It is highly unlikely that any waivers to deviate from the DA will be granted.

15. Parkland is required to be dedicated with Phase 3 of Shadowglen and should be consistent with Exhibit I of the DA. For Phase 3, 6.4 acres of greenbelt trails/linear parks and an 8.5 acre community park is required. The 8.5 acres is shown on the park plan as a contiguous tract that is 100% non-floodplain and contains only approved "Parkland Infrastructure". Lot 1 in Section 1 is shown as open space on the park plan, which is separate from the required community park space, and the lot contains detention facilities which are not approved "Parkland Infrastructure" for a community park. Any lot proposed to meet the "Additional Land" requirement of the DA should be labeled as only "Additional Land" or "Upland Park" with separately defined acreage from any open space or drainage lots.

Please revise the project plans to address the comments noted above. Following revision, please upload one full set of the revised drawings in PDF format. To access your project online, please go to www.mygovernmentonline.org and use the online portal to upload your drawings in PDF format.

Should you have questions regarding specific comments, please contact the staff member referenced under the section in which the comment occurs. Should you have questions or require additional information regarding the plan review process itself, please feel free to contact me directly. I can be reached by telephone at (512) 259-3882 ex. 307, or by e-mail at pgray@gbateam.com.

Review of this submittal does not constitute verification that all data, information and calculations supplied by the applicant are accurate, complete, or adequate for the intended purpose. The engineer of record is solely responsible for the completeness, accuracy, and adequacy of his/her submittal, whether or not City Engineers review the application for Ordinance compliance.

Thank you,

Pauline Gray, P.E. Senior Engineer

Vauline M. Shary

Jay Engineering, a Division of GBA

1500 County Road 269 Leander, TX 78641

Leander, TX 78646-2029

PO Box 2029



Texas Engineering Firm #4242

Date: Wednesday, September 9, 2020

Jason Reece Kimley Horn 10814 Jollyville Road Austin 78759 Jason.Reece@kimley-horn.com

Permit Number 2018-P-1154-PP

Job Address: Shadowglen Phase 3 Section 1 & 2 Preliminary Plan, Manor, TX. 78653

Dear Jason Reece,

The first submittal of the Shadowglen Phase 3 Section 1 & 2 Preliminary Plan (Preliminary Plan) submitted by Kimley Horn and received on February 03, 2022, have been reviewed for compliance with the City of Manor Subdivision Ordinance 263B.

Engineer Review

The review of the submittal package has resulted in the following comments. Should you have any questions or require additional information regarding any of these comments, please contact Pauline Gray, P.E. by telephone at (512) 259-3882 or by email at pgray@gbateam.com.

THE FOLLOWING COMMENTS ARE FOR THE FIRST SUBMITTAL OF THE DETENTION WAIVER **REQUEST:**

- 1. The detention waiver request will need to be approved by TRAVIS COUNTY as well the City of
- 2. Clarify why the Areas for the curve numbers are different for existing vs proposed in Table 3.
- 3. Clarify which section of the City of Austin Drainage Criteria Manual you are requesting the Waiver Request for.
- 4. Per the City of Austin Drainage Criteria Manual Section 1.2.2(D), stormwater runoff peak flow rates shall not be increased at any point of discharge from a site for the two (2), ten (10), 25 and 100-year storm frequency events.
- 5. The waiver request states that minor changes in velocity occur within Wilbarger Creek and that the changes are minor. The report states that increases in peak flows during the 2- and 25-year storm events are less than 0.02% of their existing peak flows and will have no adverse impact on Wilbarger Creek and no additional adverse flooding will take place as a result of the proposed development. Please provide calculations showing that the increased velocities will not affect erosion.
- 6. Provide calculations showing that the developed intensity curve numbers include streets, sidewalks and any other impervious cover items in their calculations. The residential curve numbers appear low.

7. PROVIDE DOCUMENTATION THAT THE WAIVER REQUEST HAS BEEN APPROVED BY TRAVIS COUNTY.

9/9/2020 11:37:14 AM Shadowglen Phase 3 Section 1 & 2 Preliminary Plan 2018-P-1154-PP Page 2

Please revise the project plans to address the comments noted above. Following revision, please upload one full set of the revised drawings in PDF format. Please include a comment response narrative indicating how comments have been addressed with your plan resubmittal. To access your project online, please go to www.mygovernmentonline.org and use the online portal to upload your drawings in PDF format.

Additional comments may be generated as requested information is provided. Review of this submittal does not constitute verification that all data, information and calculations supplied by the applicant are accurate, complete, or adequate for the intended purpose. The engineer of record is solely responsible for the completeness, accuracy, and adequacy of his/her submittal, whether or not City Engineers review the application for Ordinance compliance.

Thank you,

Pauline Gray, P.E. Senior Engineer

Pauline M Gray

Jay Engineering, a Division of GBA



January 31st, 2022

City of Manor Pauline Gray, P.E. 105 E. Eggleston Street Manor, TX 78653

RE: Preliminary Plan for Shadowglen Phase 3 (Permit No. 2018-P-1154-PP)

Section 1 & 2

Manor, Texas 78653

Dear Pauline Gray:

Please accept this Comment Response Letter for the above reference project. This submittal is in response to the comments provided by the City of Manor on March 27th, 2019. The original comments have also been included below, for reference. A summary of changes made since the previous submittal has also been included with this submittal.

Comment 1. Per City of Manor Code of Ordinances Chapter 10, Section 10.02 Exhibit A Subdivision

Ordinance 263B Section 22(c)(4)(iv), Traffic Impact Analysis (TIA), consistent with the

City of Austin Transportation Criteria Manual is required.

Response: Noted. The TIA for this project has been submitted and is currently in the final

stages of review/approval.

Comment 2. The MUD number that will serve the proposed project is not listed on under the General

Information on Sheet 2. (See upper left corner of sheet).

Response: Noted. The MUD number has been added to Sheet 2.

Comment 3. Parkland is required to be dedicated with Phase 3 of Shadowglen and should be

consistent with Exhibit I of the DA. For Phase 3, 6.4 acres of greenbelt trails/linear parks and an 8.5 acre community park is required. The 8.5 acres is shown on the park plan as a contiguous tract that is 100% non-floodplain and contains only approved "Parkland Infrastructure". Lot 1 in Section 1 is shown as open space on the park plan, which is separate from the required community park space, and the lot contains detention facilities which are not approved "Parkland Infrastructure" for a community park. Any lot proposed to meet the "Additional Land" requirement of the DA should be labeled as only "Additional Land" or "Upland Park" with separately defined acreage from any open space or drainage

lots.

Response: Noted.



Page 2

Please contact me at 512-551-1839 if additional information is required.

Sincerely,

KIMLEY-HORN AND ASSOCIATES, INC.

Jason Reece, P.E.

Project Manager



March 31, 2022

City of Manor Development Services

Notification for a Subdivision Short Form Final Plat

Project Name: Duque Estates Subdivision

Case Number: 2022-P-1420-SF Case Manager: Scott Dunlop

Contact: sdunlop@cityofmanor.org - 512-215-8262

The City of Manor Planning and Zoning Commission will be conducting a Regularly Scheduled meeting for the purpose of considering and acting upon on a Subdivision Short Form Final Plat for the Duque Estates Subdivision located at 15001 US Hwy 290 E, Manor, TX. The request will be posted on the agenda as follows:

<u>Public Hearing</u>: Conduct a public hearing on a Short Form Final Plat for the Duque Estates Subdivision, one (1) lot on 10.945 acres, more or less, and being located at 15001 US Hwy 290 E, Manor, TX.

Applicant: I.T. Gonzalez Engineers

Owner: Duque States, LLC

The Planning and Zoning Commission will meet at 6:30PM on April 13, 2022 at 105 East Eggleston Street in the City Hall Council Chambers.

You are being notified because you own property within 300 feet of the property for which this Subdivision Short Form Final Plat has been filed. Comments may be addressed to the email address or phone number above. Any communications received will be made available to the Commissioners during the discussion of this item.



AGENDA ITEM SUMMARY FORM

PROPOSED MEETING DATE: April 13, 2022

PREPARED BY: Scott Dunlop, Interim City Manager

DEPARTMENT: Administration

AGENDA ITEM DESCRIPTION:

Consideration, discussion, and possible action on a Short Form Final Plat for the Duque Estates Subdivision, one (1) lot on 10.945 acres, more or less, and being located at 15001 US Hwy 290 E, Manor, TX.

Applicant: I.T. Gonzalez Engineers

Owner: Duque States, LLC BACKGROUND/SUMMARY:

This plat is under our Standard Review process. At the time of posting comments have not been provided by our engineer. They will be provided at the meeting. This property also has a C-2 Medium Commercial zoning request before the Commission.

LEGAL REVIEW: Not Applicable

FISCAL IMPACT: No
PRESENTATION: No
ATTACHMENTS: Yes

- Plat
- Notice
- Label

STAFF RECOMMENDATION:

It is City Staff's recommendation that the Planning and Zoning Commission take action as directed by staff.

PLANNING & ZONING COMMISSION: Recommend Approval Disapproval None

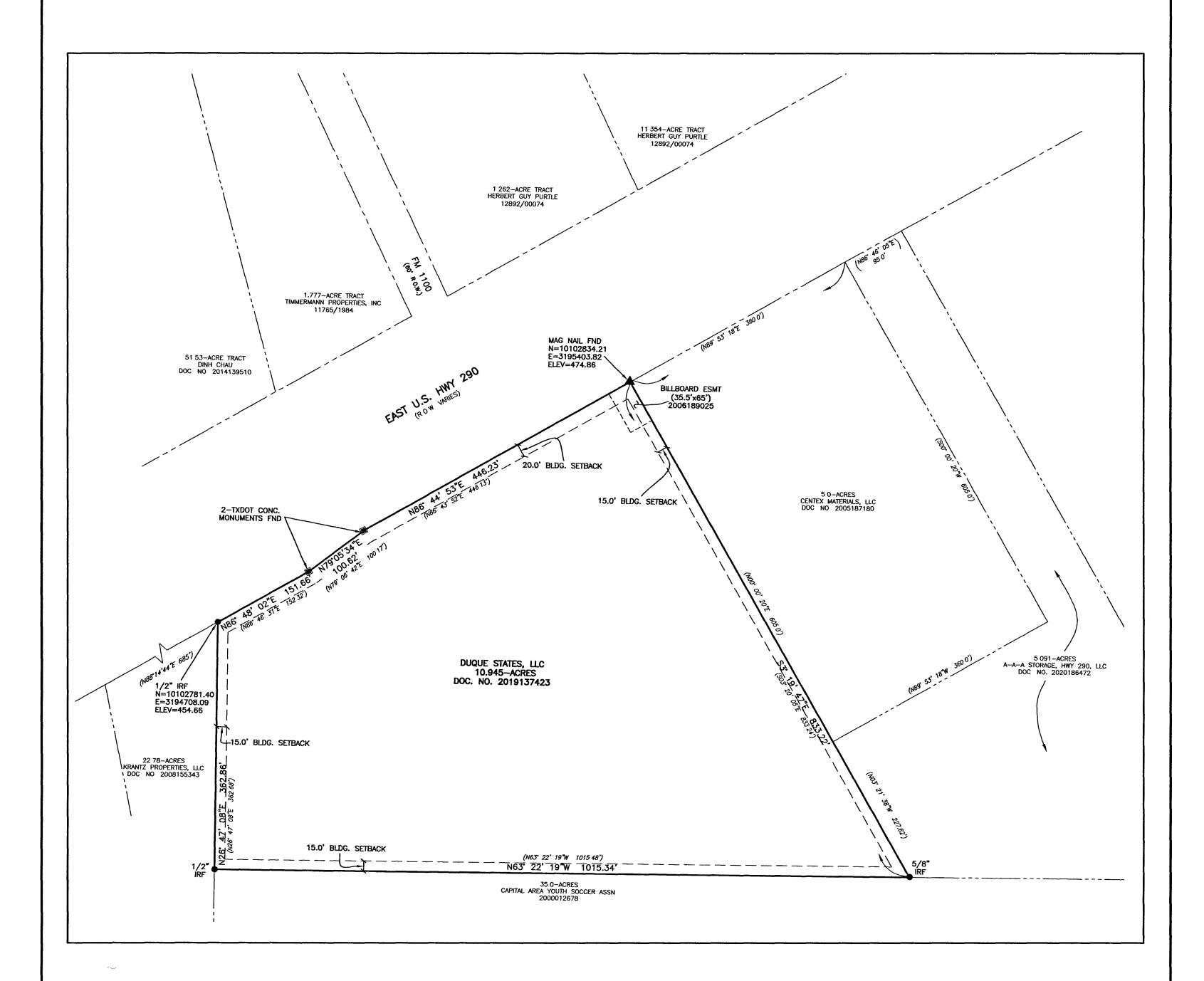
DUQUE ESTATES SUBDIVISION

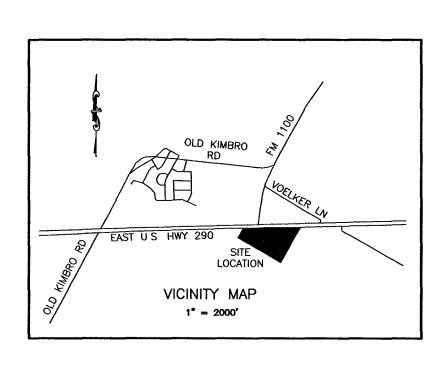
BOUNDARY LINE
PROPERTY LINE
RIGHT OF WAY LINE

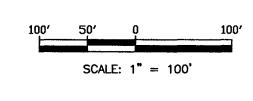
(xxx)
PER RECORD
(IRF) IRON ROD FOUND
(IRS) IRON ROD SET


P.U.E. PUBLIC UTILITY EASEMENT

NOTE:
THE COORDINATES SHOWN ARE BASED ON
THE TEXAS STATE PLANE COORDINATE SYSTEM,
CENTRAL ZONE, NAD83 (CORS) DATUM. THE
BEARINGS SHOWN ARE GRID BEARINGS.









SHEET 2 OF 2 PLAT PREPARATION DATE: 03-02-2022



SURVEYING FIRM REGISTRATION NO. 100573-0 ENGINEERING FIRM REGISTRATION NO. F-3216 3501 MANOR ROAD AUSTIN, TEXAS 78723 TEL:(512)447-7400 FAX:(512)447-6389

Item 23.

MB & MS Enterprises Inc PO Box 82653 Austin TX 78708-2653

JKR Realty Partners LLC 11215 S IH 35 Ste 120 Austin TX 78747-1864

Herbert Guy Purtle 13105 FM 1100 Manor TX 78653-4528 Krantz Properties LLC % Krantz Enterprises 14807 US Highway 290 E Manor TX 78653-4513

DINH Chau & ANH Kim Pham 1201 Porterfield Dr Austin TX 78753-1617

> Terry Lee Schultz 15201 Voelker Ln Manor TX 78653-4521

Centex Materials LLC 3019 Alvin Devane Blvd Ste 100 Austin TX 78741-7419

> Ynacio & Rosa Tabarez 1221 Meadgreen Dr Austin TX 78758-4712



AGENDA ITEM SUMMARY FORM

PROPOSED MEETING DATE: April 13, 2022

PREPARED BY: Scott Dunlop, Interim City Manager

DEPARTMENT: Administration

AGENDA ITEM DESCRIPTION:

Consideration, discussion, and possible action on a Final Plat for Manor Heights Phase 3, Section 1, being one hundred fifty (150) lots and being located near the intersection of US Hwy 290 E and Old Kimbro Road, Manor, TX.

Applicant: Kimley-Horn & Associates

Owner: Forestar (USA) Real Estate Group, Inc.

BACKGROUND/SUMMARY:

This plat has been conditionally approved by our engineers. All plat items are approved but legal documents – warranty deed and license agreement – need to be finalized with legal. These items do not affect the contents of the plat; it just cannot be recorded until the documents are approved by legal. This plat consists of 141 residential lots.

LEGAL REVIEW: Not Applicable

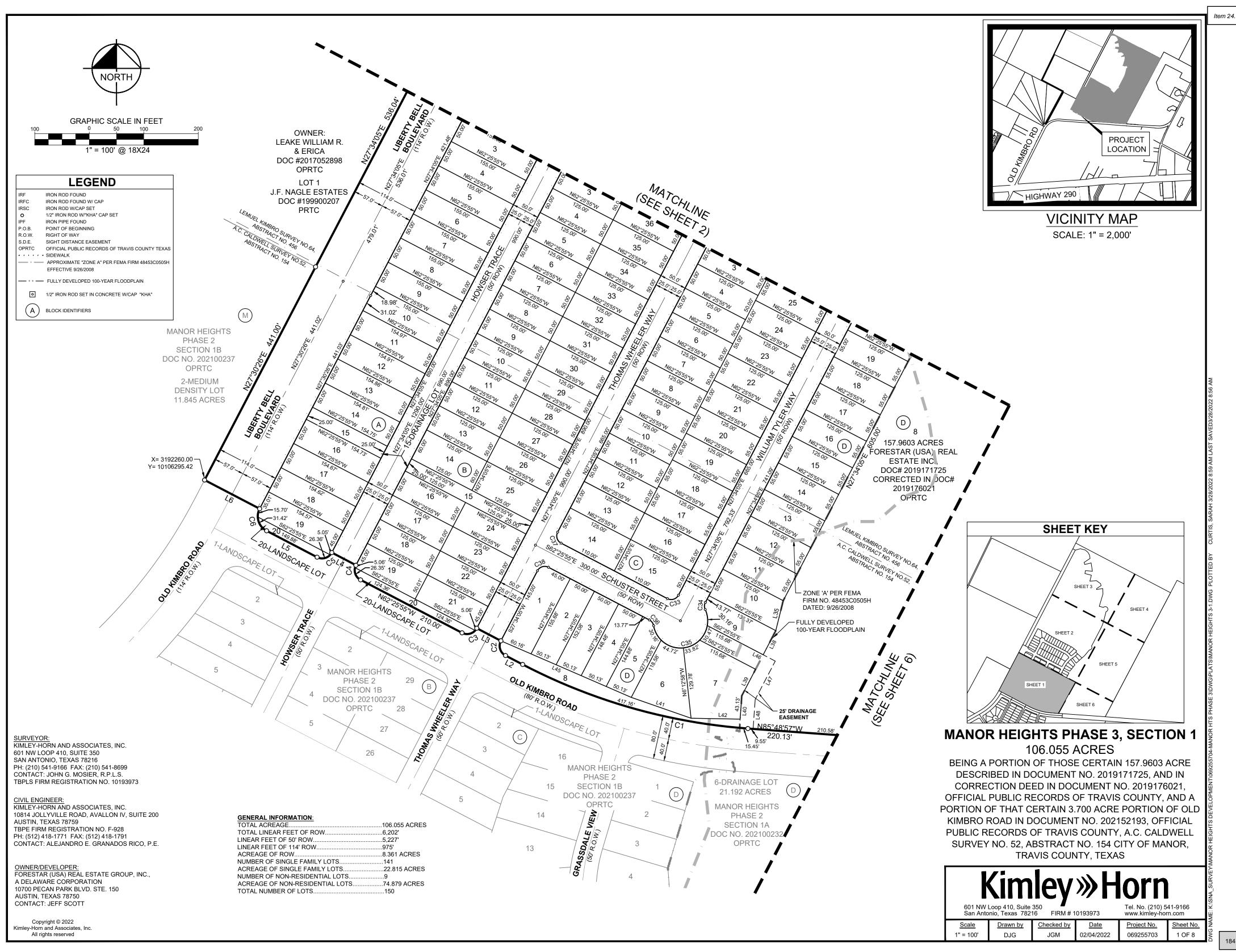
FISCAL IMPACT: No
PRESENTATION: No
ATTACHMENTS: Yes

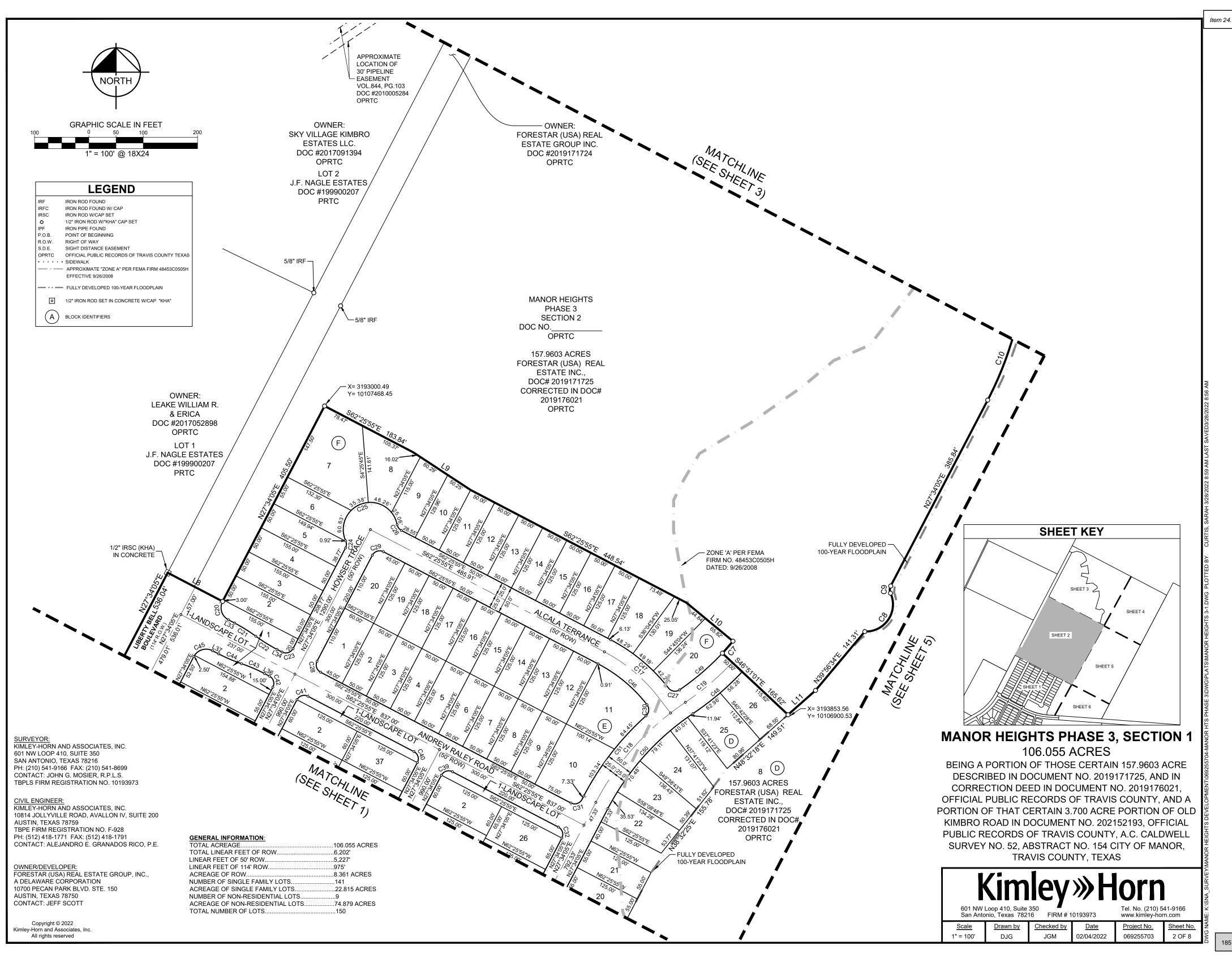
- Plat
- Engineer Comments
- Conformance Letter

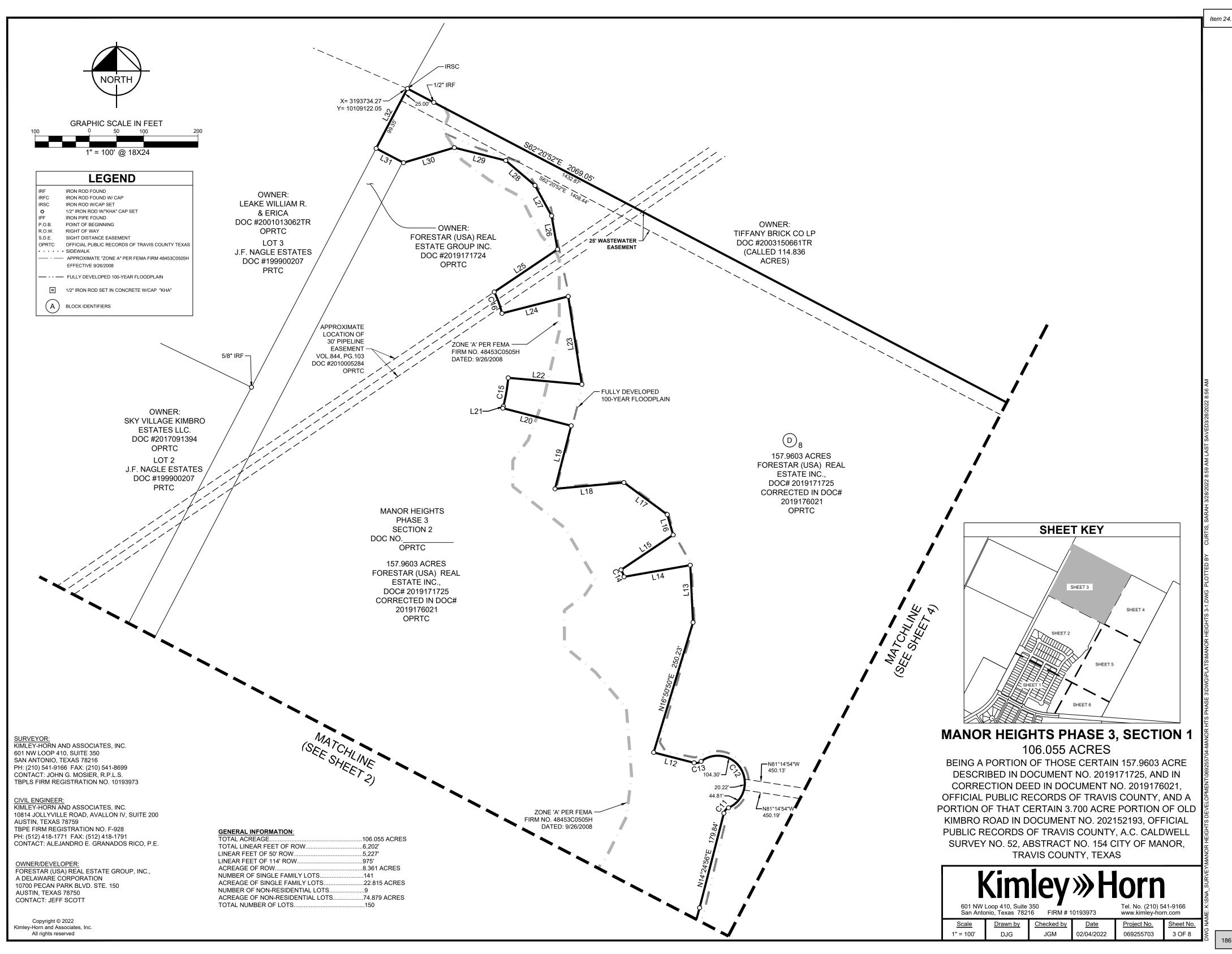
STAFF RECOMMENDATION:

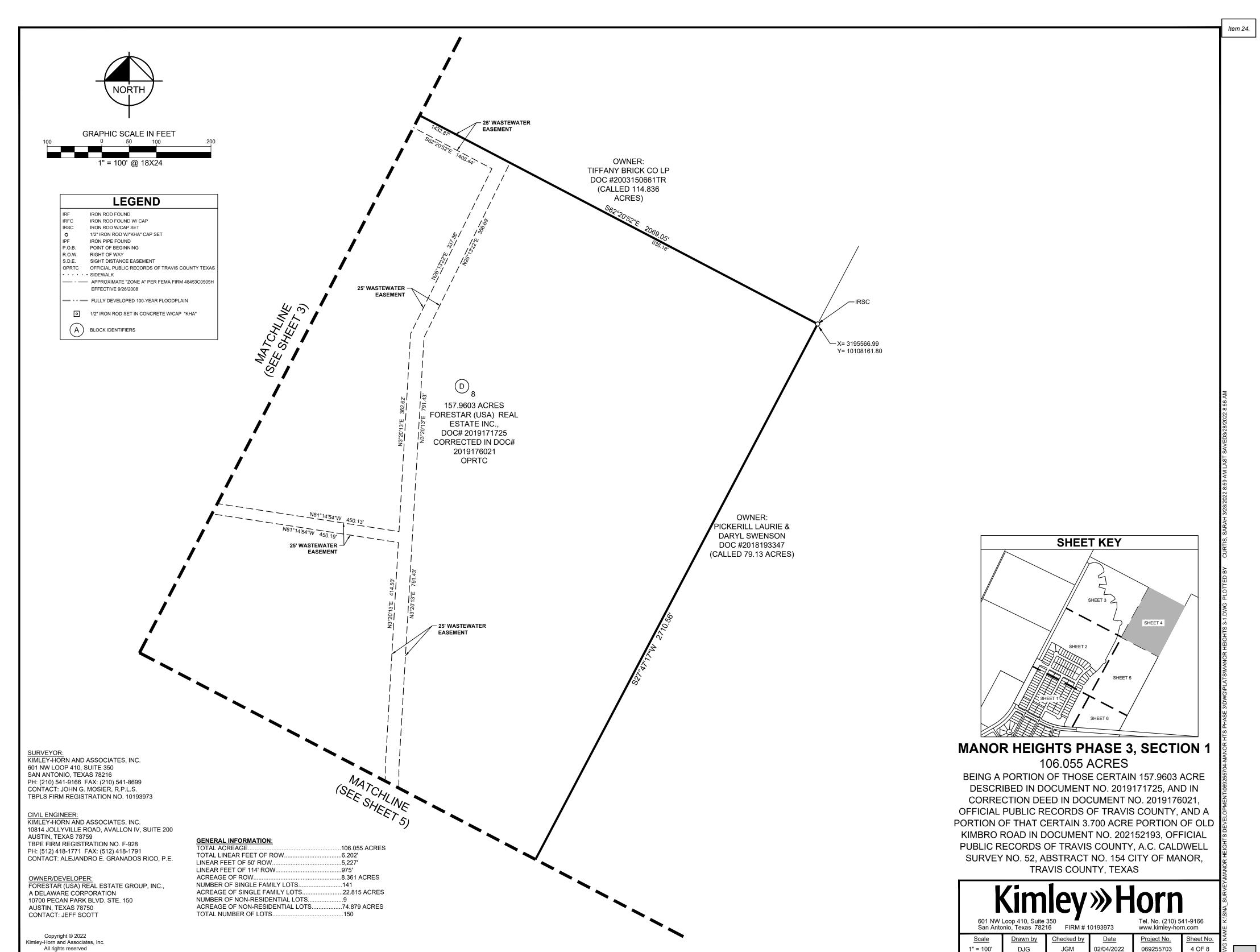
It is City Staff's recommendation that the Planning and Zoning Commission conditionally approve a Final Plat for Manor Heights Phase 3, Section 1, being one hundred fifty (150) lots and being located near the intersection of US Hwy 290 E and Old Kimbro Road, Manor, TX pending legal approval of related documents.

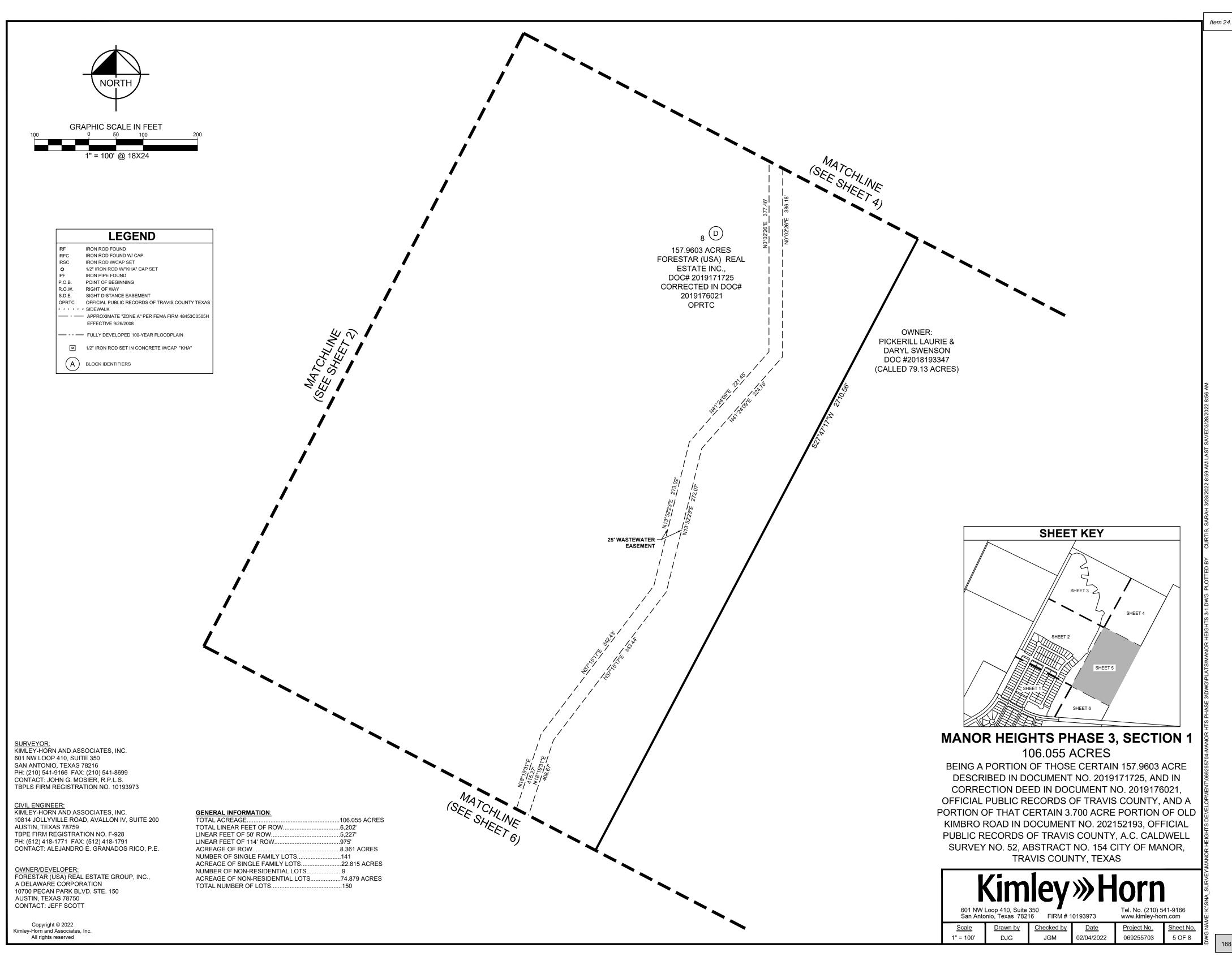
PLANNING & ZONING COMMISSION: Recommend Approval Disapproval None



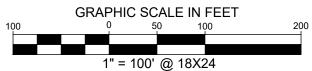


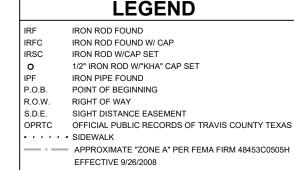












— · · — FULLY DEVELOPED 100-YEAR FLOODPLAIN

1/2" IRON ROD SET IN CONCRETE W/CAP "KHA"

(A) BLOCK IDENTIFIERS

157.9603 ACRES FORESTAR (USA) REAL ESTATE INC., DOC# 2019171725 CORRECTED IN DOC# 2019176021 OPRTC

-N85°48'57"W 220.13'

> MANOR HEIGHTS PHASE 2

DOC NO. 202100232

N85°54'35"W 744.70'

6-DRAINAGE LOT 21.192 ACRES SECTION 1A

.106.055 ACRES

.8.361 ACRES

.22.815 ACRES

..74.879 ACRES

.5,227'

.975'

1/2" IRF —

L_{17.79'}

(KHA)

GENERAL	INFORMA	TIC

TOTAL LINEAR FEET OF ROW.

NUMBER OF SINGLE FAMILY LOTS..

ACREAGE OF SINGLE FAMILY LOTS..

NUMBER OF NON-RESIDENTIAL LOTS. ACREAGE OF NON-RESIDENTIAL LOTS...

LINEAR FEET OF 50' ROW...

LINEAR FEET OF 114' ROW..

TOTAL NUMBER OF LOTS..

TOTAL ACREAGE.

ACREAGE OF ROW.

<u>CIVIL ENGINEER:</u> KIMLEY-HORN AND ASSOCIATES, INC. 10814 JOLLYVILLE ROAD, AVALLON IV, SUITE 200 AUSTIN, TEXAS 78759 TBPE FIRM REGISTRATION NO. F-928 PH: (512) 418-1771 FAX: (512) 418-1791 CONTACT: ALEJANDRO E. GRANADOS RICO, P.E.

OWNER/DEVELOPER: FORESTAR (USA) REAL ESTATE GROUP, INC., A DELAWARE CORPORATION 10700 PECAN PARK BLVD. STE. 150 AUSTIN, TEXAS 78750 CONTACT: JEFF SCOTT

SURVEYOR: KIMLEY-HORN AND ASSOCIATES, INC.

PH: (210) 541-9166 FAX: (210) 541-8699 CONTACT: JOHN G. MOSIER, R.P.L.S.

TBPLS FIRM REGISTRATION NO. 10193973

601 NW LOOP 410, SUITE 350 SAN ANTONIO, TEXAS 78216

Copyright © 2022 Kimley-Horn and Associates, Inc. All rights reserved

LINE TABLE				LINE TABLE				
NO.	BEARING	LENGTH	NO.	BEARING	LENGTH			
L1	N85°38'46"W	84.38'	L26	N10°01'41"W	62.95'			
L2	N62°25'55"W	35.45'	L27	N28°39'06"W	63.56'			
L3	N62°25'55"W	50.00'	L28	N49°35'26"W	70.81'			
L4	N62°25'55"W	50.00'	L29	N75°55'00"W	97.58'			
L5	N62°25'55"W	104.53'	L30	S73°30'03"W	97.58'			
L6	N62°26'57"W	114.00'	L31	N62°26'32"W	56.90'			
L8	S62°25'55"E	114.00'	L32	N27°33'28"E	124.35'			
L9	S56°45'49"E	126.56'	L33	S62°25'55"E	12.99'			
L10	S50°24'00"E	110.66'	L34	S62°25'55"E	10.45'			
L11	N48°32'15"E	67.42'	L35	N13°54'04"E	56.60'			
L12	N75°35'04"W	76.95'	L36	N62°25'55"W	10.45'			
L13	N02°46'19"W	105.59'	L37	N62°26'09"W	12.67'			
L14	S79°59'57"W	123.83'	L38	S27°34'05"W	50.00'			
L15	N56°08'09"E	115.62'	L39	S27°34'05"W	54.74'			
L16	N16°08'29"W	38.98'	L40	N04°05'25"E	59.13'			
L17	N53°32'59"W	99.32'	L41	S70°46'22"E	116.20'	P		
L18	S84°44'51"W	127.43'	L42	S88°54'18"E	90.02'			
L19	N14°24'56"E	120.00'	L43	N07°10'59"E	102.39'			
L20	N75°35'04"W	130.00'	L44	N07°10'59"E	98.68'			
L21	N14°24'56"E	3.70'	L45	S66°33'01"E	260.67'			
L22	S84°57'18"E	136.15'	L46	S62°25'55"E	140.68'			
L23	N08°48'51"W	163.90'	L47	S27°34'05"W	79.54'			
L24	S75°39'03"W	125.95'	L48	S04°05'25"W	54.08'			

L25 N56°03'48"E

140.41'

CURVE TABLE

23°23'02"

90°00'00"

90°00'00"

90°00'00"

90°00'00"

89°58'58"

3°32'59"

116°34'23"

52°01'12"

13°09'09"

52°01'12"

194°02'25"

52°01'12"

16°04'35"

9°22'14"

12°48'20"

90°24'09"

8°45'38"

8°45'38"

90°00'00"

48°30'09"

40°32'43"

52°01'12"

86°30'08'

90°00'00"

1060.00'

20.00'

20.00'

20.00'

20.00'

30.00'

475.00'

50.00'

15.00'

625.00'

15.00'

50.00'

15.00'

50.00'

325.00'

187.98'

25.00'

300.00'

300.00'

15.00'

15.00'

50.00'

15.00'

15.00'

15.00'

C1

C2

C3

C4

C5

C6

C7

C8

C9

C10

C11

C12

C13

C14

C15

C16

C20

C21

C22

C23

C24

C25

C26

C27

C28

OWNER:

PICKERILL LAURIE &

DARYL SWENSON DOC #2018193347 (CALLED 79.13 ACRES)

P.O.B.

X= 3194303.83 Y= 10105763.32 RADIUS | LENGTH | CHORD BEARING

N74°07'26"W

N17°25'55"W

S72°34'05"W

N17°26'26"W

S41°22'30"W

N33°50'04"E

N20°59'31"E

N40°25'32"E

N30°35'04"W

S78°24'20"W

N09°43'49"E

N19°48'38"W

S17°37'57"E

N58°03'06"W

S58°03'06"E

N72°34'05"E

S65°17'54"W

S36°25'19"E

S81°02'54"E

S17°25'55"E

432.61'

31.42'

31.42'

47.11'

29.43'

101.73'

13.62'

143.47'

13.62'

169.33'

13.62'

14.03'

53.15'

42.01'

39.45'

45.87'

45.87'

23.56'

12.70'

35.38'

13.62'

22.65'

23.56'

SHEET KEY
SHEET 3
SHEET 2 SHEET 5 SHEET 6

CURVE TABLE

C29 90°00'00"

C30 85°53'11"

C31 90°00'00"

C32 90°00'00"

C33 90°00'00"

C34 52°01'12"

C35 38°45'29"

C36 52°01'12"

C38 90°00'00"

C39 | 90°00'00"

C40 90°00'00"

C41 90°00'00"

C42 90°00'00"

C44 8°45'38"

C45 84°22'04"

C46 24°36'28"

C47 24°38'05"

C51 20°29'39"

13°00'49"

12°33'03"

28°35'44"

8°45'38"

90°00'00"

C37

C43

NO. DELTA RADIUS

15.00'

15.00'

15.00'

15.00'

15.00'

15.00'

50.00'

15.00'

15.00'

15.00'

15.00'

15.00'

15.00'

15.00'

300.00'

300.00'

25.50'

275.00'

325.00'

525.00'

475.00'

475.00'

525.00'

LENGTH

23.56'

22.48'

23.56'

23.56'

23.56'

13.62'

33.82'

13.62'

23.56'

23.56'

23.56'

23.56'

23.56'

23.56'

45.87'

37.55'

118.11'

139.74'

119.24'

104.05'

237.07'

187.79'

CHORD BEARING

S72°34'05"W

N05°07'08"E

N17°25'55"W

N72°34'05"E

S01°33'29"W

N64°24'17"E

N36°25'19"W

S17°25'55"E

S72°34'05"W

S72°34'05"W

N17°25'55"W

S72°34'05"W

N17°25'55"W

N66°48'44"W

S66°48'44"E

S75°22'49"W

S50°07'41"E

S50°06'52"E

N49°39'24"E

S41°51'57"W

S37°48'54"W

CHORD

21.21'

20.44'

21.21'

21.21'

21.21'

13.16'

33.18'

13.16'

21.21'

21.21'

21.21'

21.21

21.21'

21.21'

45.83'

45.83'

34.25'

117.20'

138.66'

118.99'

103.84'

234.61'

186.79'

CHORD

429.62'

28.28'

28.28'

28.28'

28.28'

42.42'

29.42'

85.07'

13.16'

143.16'

13.16'

99.25'

13.16'

13.98'

53.09'

41.93'

35.48'

45.83'

45.83'

21.21'

12.32'

34.65'

13.16'

20.56'

21.21'

MANOR HEIGHTS PHASE 3, SECTION 1

106.055 ACRES

BEING A PORTION OF THOSE CERTAIN 157.9603 ACRE DESCRIBED IN DOCUMENT NO. 2019171725, AND IN CORRECTION DEED IN DOCUMENT NO. 2019176021, OFFICIAL PUBLIC RECORDS OF TRAVIS COUNTY, AND A PORTION OF THAT CERTAIN 3.700 ACRE PORTION OF OLD KIMBRO ROAD IN DOCUMENT NO. 202152193, OFFICIAL PUBLIC RECORDS OF TRAVIS COUNTY, A.C. CALDWELL SURVEY NO. 52, ABSTRACT NO. 154 CITY OF MANOR, TRAVIS COUNTY, TEXAS

San Antonio, Texas 78216 FIRM # 10193973

<u>Drawn by</u> Checked by Project No. 1" = 100' DJG JGM 02/04/2022 069255703 6 OF 8 THE STATE OF TEXAS § KNOW ALL MEN BY THESE PRESENTS: COUNTY OF TRAVIS

WHEREAS, FORESTAR (USA) REAL ESTATE GROUP INC., A DELAWARE CORPORATION, THE OWNER OF 106.055 ACRE TRACT LOCATED IN THE A.C. CALDWELL SURVEY NUMBER 52, ABSTRACT NUMBER 154, AND THE LEMUEL KIMBRO SURVEY NO. 64, ABSTRACT NO. 456, CITY OF MANOR, TRAVIS COUNTY, TEXAS, BEING A PORTION OF THAT CERTAIN 157.9603 ACRE TRACT OF LAND CONVEYED TO FORESTAR (USA) REAL ESTATE GROUP INC., A PORTION OF THAT CERTAIN 90.0886 ACRE TRACT OF LAND 2. A 10' PUBLIC UTILITY EASEMENT IS HEREBY DEDICATED ALONG AND ADJACENT TO ALL STREET RIGHTS OF WAY. CONVEYED TO FORESTAR (USA) REAL ESTATE GROUP INC., AS DESCRIBED IN DOCUMENT NUMBER 2019171725, CORRECTED IN DOCUMENT NUMBER 2019176021, OFFICIAL PUBLIC RECORDS OF TRAVIS COUNTY, TEXAS, AND A PORTION OF A 3.469 ACRE TRACT OF LAND CONVEYED TO FORESTAR (USA) REAL ESTATE GROUP INC., AS DESCRIBED IN DOCUMENT NUMBER 2019171724, OFFICIAL PUBLIC RECORDS OF TRAVIS COUNTY, TEXAS, AND DO HEREBY SUBDIVIDE SAID, HAVING BEEN APPROVED FOR SUBDIVISION, PURSUANT TO THE PUBLIC NOTIFICATION AND HEARING PROVISION OF CHAPTER 212 AND 232 OF THE LOCAL GOVERNMENT CODE.

NOW, THEREFORE, KNOW ALL MEN BY THESE PRESENTS: THAT THE UNDERSIGNED OWNER OF THE LAND SHOWN ON THIS PLAT. AND DESIGNATED HEREIN AS "MANOR HEIGHTS PHASE 3, SECTION 1" OF THE CITY OF MANOR, TRAVIS COUNTY, TEXAS, AND WHOSE NAME IS SUBSCRIBED HERETO, HEREBY SUBDIVIDES SAID 106.055 ACRES OF LAND OF SAID IN ACCORDANCE WITH THE ATTACHED MAP OR PLAT TO BE KNOW AS "MANOR HEIGHTS PHASE 3, SECTION 1" AND DO HEREBY DEDICATE TO THE USE OF THE PUBLIC FOREVER ALL STREETS AND PUBLIC EASEMENTS THEREON SHOWN FOR THE PURPOSED AND CONSIDERATION THEREIN EXPRESSED: SUBJECT TO ANY EASEMENT OR RESTRICTIONS HERETOFORE GRANTED AND NOT

WITNESS MY HAND THIS DAY ___

FORESTAR (USA) REAL ESTATE GROUP INC., A DELAWARE CORPORATION 10700 PECAN PARK BLVD. STE. 150 AUSTIN, TEXAS 78750

THE STATE OF COUNTY OF _

BEFORE ME THE UNDERSIGNED AUTHORITY ON THIS DAY PERSONALLY APPEARED. ME TO BE THE PERSON OR AGENT WHOSE NAME IS SUBSCRIBED TO THE FOREGOING INSTRUMENT, AND ACKNOWLEDGED TO 10. PRIOR TO CONSTRUCTION, EXCEPT DETACHED SINGLE FAMILY ON ANY LOT IN THIS SUBDIVISION, A SITE DEVELOPMENT ME THAT HE EXECUTED THE SAME FOR THE PURPOSES AND CONSIDERATION THEREIN EXPRESSED AND IN THE CAPACITY HEREIN STATED.

GIVEN UNDER MY HAND AND SEAL OF OFFICE THIS ____ DAY OF ______, 20__,

NOTARY PUBLIC NOTARY REGISTRATION NUMBER MY COMMISSION EXPIRES: COUNTY OF THE STATE OF

STATE OF TEXAS COUNTY OF TRAVIS §

I, ALEJANDRO E. GRANADOS RICO, AM AUTHORIZED UNDER THE LAWS OF THE STATE OF TEXAS TO PRACTICE THE PROFESSION OF ENGINEERING, AND HEREBY CERTIFY THAT THIS PLAT IS FEASIBLE FROM AN ENGINEERING STAND POINT AND COMPLIES WITH THE ENGINEERING RELATED PORTION OF THE CITY OF MANOR, TEXAS SUBDIVISION ORDINANCE, AND IS TRUE AND CORRECT TO THE BEST OF MY KNOWLEDGE.

THIS SITE IS LOCATED IN THE COTTONWOOD CREEK WATERSHED.

A PORTION OF THIS SITE LIES WITHIN THE BOUNDARIES OF THE 100 YEAR FLOODPLAIN AS SHOWN ON THE FLOOD INSURANCE RATE MAP COMMUNITY PANEL NO. 48453C0505H, EFFECTIVE DATE SEPTEMBER 26, 2008, TRAVIS COUNTY, TEXAS AND INCORPORATED AREAS.

ALEJANDRO E. GRANADOS RICO, P.E. REGISTERED PROFESSIONAL ENGINEER No. 130084 KIMLEY-HORN AND ASSOCIATES, INC. 10814 JOLLYVILLE ROAD **AVALLON IV. SUITE 200** AUSTIN, TEXAS 78759

STATE OF TEXAS COUNTY OF BEXAR

I, JOHN G. MOSIER, AM AUTHORIZED UNDER THE LAWS OF THE STATE OF TEXAS TO PRACTICE THE PROFESSION OF SURVEYING, AND HEREBY CERTIFY THAT THIS PLAT COMPLIES WITH THE SURVEYING RELATED PORTIONS OF THE CITY OF MANOR, TEXAS SUBDIVISION ORDINANCE IS TRUE AND CORRECT, AND WAS PREPARED FROM AN ACTUAL SURVEY MADE ON THE GROUND UNDER MY DIRECTION AND SUPERVISION.

JOHN G. MOSIER REGISTERED PROFESSIONAL LAND SURVEYOR NO. 6330- STATE OF TEXAS 601 NW LOOP 410. SUITE 350 SAN ANTONIO, TEXAS 78216 Ph. 210-321-3402 greg.mosier@kimley-horn.com

SURVEYOR'S NOTES

- 1. THE BEARINGS, DISTANCES, AREAS AND COORDINATES SHOWN HEREON ARE TEXAS STATE COORDINATE SYSTEM GRID, CENTRAL ZONE (FIPS 4203) (NAD'83) AS DETERMINED BY THE GLOBAL POSITIONING SYSTEM (GPS)
- 2. ALL DISTANCES SHOWN HEREON ARE ON THE SURFACE. THE COMBINED SURFACE TO GRID SCALE FACTOR FOR THE PROJECT IS 0.99992097045. THE UNIT OF LINEAR MEASUREMENT IS U.S. SURVEY FEET.
- 3. ALL PROPERTY CORNERS OF THE LOTS IN THIS SUBDIVISION WILL BE MONUMENTED PRIOR TO LOTS SALES AND AFTER ROAD CONSTRUCTION WITH A 1/2-INCH IRON ROD WITH RED PLASTIC CAP STAMPED "KHA", UNLESS OTHERWISE NOTED.

GENERAL NOTES:

- PROPERTY OWNERS OF THE LOTS ON WHICH THE PUBLIC UTILITY EASEMENT OR THE UNDERGROUND STORM WATER DRAINAGE FACILITIES EASEMENT ARE LOCATED AS SHOWN ON THIS PLAT SHALL PROVIDE ACCESS TO THE CITY OF MANOR IN ORDER FOR THE CITY OF MANOR TO INSPECT AND MAINTAIN THE UNDERGROUND FACILITIES LOCATED WITHIN ANY OF SUCH EASEMENTS.
- PUBLIC SIDEWALKS BUILT TO CITY OF MANOR STANDARDS, ARE REQUIRED ALONG ALL STREETS WITHIN THIS SUBDIVISION, THESE SIDEWALKS SHALL BE IN PLACE PRIOR TO THE ADJOINING LOT BEING OCCUPIED, FAILURE TO CONSTRUCT THE REQUIRED SIDEWALKS MAY RESULT IN THE WITHHOLDING OF CERTIFICATES OF OCCUPANCY. BUILDING PERMITS, OR UTILITY CONNECTIONS BY THE GOVERNING BODY OR UTILITY COMPANY.
- DRIVEWAY AND DRAINAGE CONSTRUCTION STANDARDS SHALL BE IN ACCORDANCE WITH THE REQUIREMENT OF THE CITY OF MANOR STANDARDS UNLESS OTHERWISE SPECIFIED AND APPROVE BY THE CITY OF MANOR.
- NO LOT IN THIS SUBDIVISION SHALL BE OCCUPIED UNTIL CONNECTION IS MADE TO THE CITY OF MANOR WATER AND WASTEWATER SYSTEM.
- NO BUILDINGS SHALL BE CONSTRUCTED OR MAINTAINED WITHIN THE PUBLIC UTILITIES EASEMENTS OR THE UNDERGROUND STORM WATER FACILITIES EASEMENT WITHOUT THE PRIOR WRITTEN APPROVAL OF THE CITY OF MANOR. THE CITY OF MANOR IS NOT RESPONSIBLE FOR THE DAMAGE TO OR REPLACING ANY PORTIONS OF ANY FENCING, LANDSCAPING OR OTHER IMPROVEMENTS CONSTRUCTED WITHIN ANY OF SUCH EASEMENTS WHICH WERE NOT APPROVED BY THE CITY OF MANOR BEFORE THEIR CONSTRUCTION DUE TO THE NECESSARY AND CUSTOMARY WORK BY THE CITY OF MANOR IN REPAIRING, MAINTAINING, OR REPLACING THE UNDERGROUND PIPES AND RELATED FACILITIES WITHIN SUCH EASEMENTS.
- 7. ALL STREETS, DRAINAGE IMPROVEMENTS, SIDEWALKS, WATER AND WASTEWATER LINES, AND EROSION CONTROLS SHALL BE CONSTRUCTED AND INSTALLED TO CITY OF MANOR STANDARDS.
- EROSION CONTROLS ARE REQUIRED FOR ALL CONSTRUCTION ON INDIVIDUAL LOTS, INCLUDING DETACHED SINGLE FAMILY IN ACCORDANCE WITH SECTION 1.4.0 OF THE CITY OF AUSTIN ENVIRONMENTAL CRITERIA MANUAL (FEBRUARY 20,
- 9. ALL STREETS IN THE SUBDIVISION SHALL BE CONSTRUCTED TO CITY OF MANOR URBAN STREET STANDARDS. ALL STREETS WILL BE CONSTRUCTED WITH CURB AND GUTTER.
- PERMIT MUST BE OBTAINED FROM THE CITY OF MANOR.
- 11. THE SUBDIVISION OWNER/DEVELOPER AS IDENTIFIED ON THIS PLAT IS RESPONSIBLE FOR POSTING FISCAL SURETY FOR THE CONSTRUCTION OF ALL SIDEWALKS AS SHOWN OR LISTED ON THE MANOR HEIGHTS PHASE 3 SECTION 1 FINAL PLAT. WHETHER INSTALLED BY THE OWNER/DEVELOPER OR INDIVIDUAL HOMEBUILDERS. IT IS THE RESPONSIBILITY OF THE OWNER/DEVELOPER TO ENSURE ALL SIDEWALKS ARE ADA COMPLIANT UNLESS A WAIVER HAS BEEN GRANTED BY THE TEXAS DEPARTMENT OF LICENSING AND REGULATION.
- 12. THE BUILDING SETBACK LINES SHALL COMPLY WITH THE APPROVED MANOR HEIGHTS PUD (ORDINANCE NO. 534) AND ARE AS FOLLOWS:

(SEE TYPICAL SETBACK DETAIL) FRONT YARD - 20' REAR YARD - 10' SIDE YARD - 5'

STREET SIDE YARD - 15'

- 13. THE HOME OWNERS ASSOCIATION, AND/OR ITS SUCCESSORS AND ASSIGNS (THE "HOA") SHALL BE RESPONSIBLE FOR MAINTENANCE OF ALL NON-RESIDENTIAL LOTS THAT ARE DEDICATED TO THE HOA.
- 14. PER THE APPROVED MANOR HEIGHTS PUD, MINIMUM SINGLE-FAMILY RESIDENTIAL LOT SHALL BE 6250 Sq. Ft. WITHIN PUD-SF-1 AND 3300 Sq.Ft. WITHIN PUD-MEDIUM DENSITY. THE MINIMUM HOME SIZES WILL COMPLY WITH THOSE SET FORTH IN THE MANOR HEIGHTS PUD OF 1500 Sq.Ft.
- 16. LOT 1, BLOCK A, LANDSCAPE LOT, LOT 20, BLOCK A, LANDSCAPE LOT, LOT 1, BLOCK B, LANDSCAPE LOT, LOT 20, BLOCK B, LANDSCAPE LOT, LOT 1, BLOCK C, LANDSCAPE LOT, LOT 8, BLOCK D, DRAINAGE LOT, AND LOT 1, BLOCK F, LANDSCAPE LOT IS DEDICATED TO THE CITY OF MANOR, TEXAS. THE HOMEOWNER ASSOCIATION, AND/OR ITS SUCCESSORS AND ASSIGNS ("THE HOA") SHALL BE RESPONSIBLE FOR MAINTENANCE OF LOT 1, BLOCK A, LANDSCAPE LOT, LOT 20, BLOCK A LANDSCAPE LOT, LOT 1, BLOCK B, LANDSCAPE LOT, LOT 20, BLOCK B, LANDSCAPE LOT, LOT 1, BLOCK C, LANDSCAPE LOT, LOT 8, BLOCK D, DRAINAGE LOT, AND LOT 1, BLOCK F, LANDSCAPE LOT IN ACCORDANCE WITH THAT CERTAIN DEVELOPMENT AGREEMENT (MANOR HEIGHTS) DATED EFFECTIVE NOVEMBER 7, 2018 AS AMENDED (THE "DEVELOPMENT AGREEMENT") AND SHALL ENTER INTO A LICENSE AGREEMENT WITH THE CITY IN SUBSTANTIALLY THE FORM PROVIDED IN THE DEVELOPMENT AGREEMENT. THE CITY SHALL BE RESPONSIBLE FOR MAINTENANCE OF LOT 1, BLOCK A, LANDSCAPE LOT, LOT 20, BLOCK A, LANDSCAPE LOT, LOT 1, BLOCK B, LANDSCAPE LOT, LOT 20, BLOCK B, LANDSCAPE LOT, LOT 1, BLOCK C, LANDSCAPE LOT, LOT 8, BLOCK D, DRAINAGE LOT, AND LOT 1, BLOCK F, LANDSCAPE LOT UPON TERMINATION OF THE LICENSE AGREEMENT OR THE TERMINATION OF THE MAINTENANCE PERIOD PROVIDED IN THE DEVELOPMENT AGREEMENT, WHICHEVER IS LONGER.
- 17. LOT 15, BLOCK A, DRAINAGE LOT, AND LOT 15, BLOCK B, DRAINAGE LOT ARE TO BE DEDICATED TO THE HOMEOWNER ASSOCIATION. THE HOMEOWNER ASSOCIATION, AND/OR ITS SUCCESSORS AND ASSIGNS (THE "HOA") SHALL BE RESPONSIBLE FOR MOWING AND MAINTAINING LANDSCAPING IN THE DRAINAGE LOTS.
- 18. ACCESS TO NON-RESIDENTIAL LOTS SHALL BE PROVIDED TO THE CITY WHERE MAINTENANCE IS REQUIRED TO BE PERFORMED BY THE CITY IN ACCORDANCE WITH THAT CERTAIN DEVELOPMENT AGREEMENT (MANOR HEIGHTS) DATED EFFECTIVE NOVEMBER 7, 2018, AS AMENDED.

CITY OF MANOR ACKNOWLEDGMENTS

ACCEPTED AND AUTHORIZED FOR RECORD BY THE PLANNING AND ZONING COMMISSION OF THE CITY OF MANOR, TEXAS, ON THIS THE DATE. ____ DAY OF ____, ___

THIS SUBDIVISION IS LOCATED WITHIN THE CITY OF MANOR CORPORATE CITY LIMITS AS OF THIS DATE. DAY OF

APPROVED: ATTEST:

JULIE LEONARD, CHAIRPERSON LLUVIA T. ALMARAZ, CITY SECRETARY

ACCEPTED AND AUTHORIZED FOR RECORD BY THE CITY COUNCIL OF THE CITY OF MANOR, TEXAS, ON THIS THE DATE. DAY OF ___

APPROVED: ATTEST:

DR. CHRISTOPHER HARVEY, MAYOR LLUVIA T. ALMARAZ, CITY SECRETARY

COUNTY OF TRAVIS: STATE OF TEXAS:

KNOW ALL ME BY THESE PRESENTS:

I, REBECCA GUERRERO, CLERK OF TRAVIS COUNTY, TEXAS, DO HEREBY CERTIFY THAT THE FOREGOING INSTRUMENT OF WRITING AND ITS CERTIFICATE OF AUTHENTICATION WAS FILED FOR RECORD IN MY OFFICE ON THE DATE. _____ DAY OF , ____, AT _____ O'CLOCK____, DULY RECORDED ON THE DAY OF ____ DAY OF _____, 20__, AT___

IN THE PLAT RECORDS OF SAID COUNTY AND STATE IN DOCUMENT NUMBER _____

WITNESS MY HAND AND SEAL OF OFFICE OF THE COUNTY CLERK, THIS _____ DAY OF _____, ____

REBECCA GUERRERO, COUNTY CLERK, TRAVIS COUNTY, TEXAS

DEPUTY

TBPE FIRM REGISTRATION NO. F-928

PH: (512) 418-1771 FAX: (512) 418-1791

OWNER/DEVELOPER:

AUSTIN, TEXAS 78750

CONTACT: JEFF SCOTT

A DELAWARE CORPORATION

10700 PECAN PARK BLVD. STE. 150

CONTACT: ALEJANDRO È. GRANADOS RICO, P.E

FORESTAR (USA) REAL ESTATE GROUP, INC.,

STANDARD FRONYT YARD FRONYT YARD SETBACK-20 SURVEYOR: KIMLEY-HORN AND ASSOCIATES, INC. 601 NW LOOP 410. SUITE 350 SAN ANTONIO, TEXAS 78216 PH: (210) 541-9166 FAX: (210) 541-8699 CONTACT: JOHN G. MOSIER, R.P.L.S. TBPLS FIRM REGISTRATION NO. 10193973 BUILDING PAD BUILDING **CIVIL ENGINEER** KIMLEY-HORN AND ASSOCIATES, INC. 10814 JOLLYVILLE ROAD, AVALLON IV, SUITE 200 5'SIDE YARD AUSTIN. TEXAS 78759

TYPICAL SETBACK DETAIL NOT TO SCALE

SETBACK-10

SETBACK-10

STREET

MANOR HEIGHTS PHASE 3, SECTION 1

106.055 ACRES

BEING A PORTION OF THOSE CERTAIN 157.9603 ACRE DESCRIBED IN DOCUMENT NO. 2019171725, AND IN CORRECTION DEED IN DOCUMENT NO. 2019176021, OFFICIAL PUBLIC RECORDS OF TRAVIS COUNTY, AND A PORTION OF THAT CERTAIN 3.700 ACRE PORTION OF OLD KIMBRO ROAD IN DOCUMENT NO. 202152193, OFFICIAL PUBLIC RECORDS OF TRAVIS COUNTY, A.C. CALDWELL SURVEY NO. 52, ABSTRACT NO. 154 CITY OF MANOR, TRAVIS COUNTY, TEXAS

601 NW Loop 410, Suite 350

FIRM # 10193973 San Antonio, Texas 78216

Checked by Drawn by

www.kimlev-horn.com Project No. 069255703 7 OF 8 DJG JGM 02/04/2022

Copyright © 2022 imley-Horn and Associates, Inc. All rights reserved

190

A METES AND BOUNDS **DESCRIPTION OF A** 106.055 ACRE TRACT OF LAND

BEING a 106.055 acre (4,619,755 square feet) tract of land situated in the A.C. Caldwell Survey No. 52, Abstract No. 154, and Lemuel Kimbro Survey No. 64, Abstract No. 456, City of Manor, Travis County, Texas; and being a portion of a called 157.9603 acre tract of land described in instrument to RHOF, LLC recorded in Document No. 2017180865 of the Official Public Records of Travis County; also being a portion of a called 90.0886 acre tract of land described in instrument to RHOF, LLC recorded in Document No. 2017194263 of the Official Public Records of Travis County; also being a portion of Old Kimbro Road (80 feet wide); and being more particularly described as follows:

BEGINNING at a 1/2-inch iron rod with a plastic cap stamped "KHA" found on the northernly right-of-way line of said Old Kimbro Road marking the southwestern-most corner of a called 75.163 acre tract of land described in instrument to Swenson Don Ray recorded in Document No. 2016191634 of the Official Public Records of Travis County;

THENCE, along the northernly right-of-way line of said Old Kimbro Road, the following fifteen (15) courses and distances;

- 1. North 85°38'46" West, 84.38 feet to a 1/2-inch iron rod with a plastic cap stamped "KHA" set for corner;
- 2. North 85°54'35" West, 744.70 feet to a 1/2-inch iron rod with a plastic cap stamped "KHA" set for corner
- 3. North 85°48'57" West, 220.13 feet to a 1/2-inch iron rod with a plastic cap stamped "KHA" set for corner;
- 4. in a northwesterly direction, along a tangent curve to the right, a central angle of 23°23'02", a radius of 1060.00 feet, a chord bearing and distance of North 74°07'26" West, 429.62 feet, and a total arc length of 432.61 feet to a point for corner of tangency;
- 5. North 62°25'55" West, 35.45 feet to a 1/2-inch iron rod with a plastic cap stamped "KHA" set for corner;
- 6. in a northwesterly direction, along a tangent curve to the right, a central angle of 90°00'00", a radius of 20.00 feet, a chord bearing and distance
- of North 17°25'55" West, 28.28 feet, and a total arc length of 31.42 feet to a point of tangency;
- 7. North 62°25'55" West, 50.00 feet to a 1/2-inch iron rod with a plastic cap stamped "KHA" set for corner; 8. in a southwesterly direction, along a non-tangent curve to the right, a central angle of 90°00'00", a radius of 20.00 feet, a chord bearing and
- distance of South 72°34'05" West, 28.28 feet, and a total arc length of 31.42 feet to a point of tangency;
- 9. North 62°25'55" West, 210.00 feet to a 1/2-inch iron rod with a plastic cap stamped "KHA" set for corner 10. in a northwesterly direction, along a tangent curve to the right, a central angle of 90°00'00", a radius of 20.00 feet, a chord bearing and distance
- of North 17°25'55" West, 28.28 feet, and a total arc length of 31.42 feet to a point of tangency;
- 11. North 62°25'55" West, 50.00 feet to a 1/2-inch iron rod with a plastic cap stamped "KHA" set for corner; 12. in a southwesterly direction, along a non-tangent curve to the right, a central angle of 90°00'00", a radius of 20.00 feet, a chord bearing and
- distance of South 72°34'05" West, 28.28 feet, and a total arc length of 31.42 feet to a point of tangency; 13. North 62°25'55" West, 104.53 feet to a 1/2-inch iron rod with a plastic cap stamped "KHA" set for corner;
- 14. in a northwesterly direction, along a tangent curve to the right, a central angle of 89°58'58", a radius of 30.00 feet, a chord bearing and distance of North 17°26'26" West, 42.42 feet, and a total arc length of 47.11 feet to a point of tangency;
- 15. North 62°26'57" West, 114.00 feet to a 1/2-inch iron rod with a plastic cap stamped "KHA" set for corner;

THENCE, North 27°30'26" East, 441.00 feet to a 5/8-inch iron rod found marking the southwestern-most corner of aforesaid 157.9603 acre tract on the southeasterly line of Lot 1 of J.F. Nagle Estates, plat of which recorded in Document No. 199900207 of the Official Public Records of Travis

THENCE, North 27°34'05" East, 536.04 feet along the easterly boundary line of said Lot 1 to a 1/2-inch iron rod with a plastic cap stamped "KHA" set

THENCE, departing from said Lot 1 and crossing said 157,9603 acre tract, the following forty-two (42) courses and distances:

- 1. South 62°25'55" East, 114.00 feet to a 1/2-inch iron rod with a plastic cap stamped "KHA" set for corner;
- 2. North 27°34'05" East, 405.50 feet to a 1/2-inch iron rod with a plastic cap stamped "KHA" set for corner;
- 3. South 62°25'55" East, 183.84 feet to a 1/2-inch iron rod with a plastic cap stamped "KHA" set for corner;
- 4. South 56°45'49" East, 126.56 feet to a 1/2-inch iron rod with a plastic cap stamped "KHA" set for corner;
- 5. South 62°25'55" East, 448.54 feet to a 1/2-inch iron rod with a plastic cap stamped "KHA" set for corner;
- 6. South 50°24'00" East, 110.66 feet to a 1/2-inch iron rod with a plastic cap stamped "KHA" set for corner;
- 7. in a southwesterly direction, along a non-tangent curve to the right, a central angle of 3°32'59", a radius of 475.00 feet, a chord bearing and
- distance of South 41°22'30" West, 29.42 feet, and a total arc length of 29.43 feet to a point of tangency; 8. South 46°51'01" East, 165.62 feet to a 1/2-inch iron rod with a plastic cap stamped "KHA" set for corner:
- 9. North 48°32'15" East, 67.42 feet to a 1/2-inch iron rod with a plastic cap stamped "KHA" set for corner;
- 10. North 39°56'34" East, 141.31 feet to a 1/2-inch iron rod with a plastic cap stamped "KHA" set for corner;
- 11. in a northeasterly direction, along a non-tangent curve to the left, a central angle of 116°34'23", a radius of 50.00 feet, a chord bearing and
- distance of North 33°50'04" East, 85.07 feet, and a total arc length of 101.73 feet to a point of tangency; 12. in a northeasterly direction, along a tangent reverse curve to the right, a central angle of 52°01'12", a radius of 15.00 feet, a chord bearing and
- distance of North 1°33'29" East, 13.16 feet, and a total arc length of 13.62 feet to a point of tangency; 13. North 27°34'05" East, 385.84 feet to a 1/2-inch iron rod with a plastic cap stamped "KHA" set for corner;
- 14. in a northeasterly direction, along a tangent curve to the left, a central angle of 13°09'09", a radius of 625.00 feet, a chord bearing and distance
- of North 20°59'31" East, 143.16 feet, and a total arc length of 143.47 feet to a point of tangency; 15. North 14°24'56" East, 179.84 feet to a 1/2-inch iron rod with a plastic cap stamped "KHA" set for corner;
- 16. in a northeasterly direction, along a tangent curve to the right, a central angle of 52°01'12", a radius of 15.00 feet, a chord bearing and distance of North 40°25'32" East, 13.16 feet, and a total arc length of 13.62 feet to a point of tangency;
- 17. in a northwesterly direction, along a tangent reverse curve to the left, a central angle of 194°02'25", a radius of 50.00 feet, a chord bearing and
- distance of North 30°35'04" West, 99.25 feet, and a total arc length of 169.33 feet to a point of tangency; 18. in a southwesterly direction, along a tangent reverse curve to the right, a central angle of 52°01'12", a radius of 15.00 feet, a chord bearing and
- distance of South 78°24'20" West, 13.16 feet, and a total arc length of 13.62 feet to a point of tangency; 19. North 75°35'04" West, 76.95 feet to a 1/2-inch iron rod with a plastic cap stamped "KHA" set for corner;
- 20. North 16°50'50" East, 250.23 feet to a 1/2-inch iron rod with a plastic cap stamped "KHA" set for corner;
- 21. North 2°46'19" West, 105.59 feet to a 1/2-inch iron rod with a plastic cap stamped "KHA" set for corner;
- 22. South 79°59'57" West, 123.83 feet to a 1/2-inch iron rod with a plastic cap stamped "KHA" set for corner;
- 23. in a northwesterly direction, along a non-tangent curve to the left, a central angle of 16°04'35", a radius of 50.00 feet, a chord bearing and
- distance of North 23°12'46" West, 13.98 feet, and a total arc length of 14.03 feet to a point of tangency; 24. North 56°08'09" East, 115.62 feet to a 1/2-inch iron rod with a plastic cap stamped "KHA" set for corner;
- 25. North 16°08'29" West, 38.98 feet to a 1/2-inch iron rod with a plastic cap stamped "KHA" set for corner;
- 26. North 53°32'59" West, 99.32 feet to a 1/2-inch iron rod with a plastic cap stamped "KHA" set for corner; 27. South 84°44'51" West, 127.43 feet to a 1/2-inch iron rod with a plastic cap stamped "KHA" set for corner;
- 28. North 14°24'56" East, 120.00 feet to a 1/2-inch iron rod with a plastic cap stamped "KHA" set for corner;
- 29. North 75°35'04" West, 130.00 feet to a 1/2-inch iron rod with a plastic cap stamped "KHA" set for corner; 30. North 14°24'56" East, 3.70 feet to a 1/2-inch iron rod with a plastic cap stamped "KHA" set for corner;
- 31. in a northeasterly direction, along a tangent curve to the left, a central angle of 9°22'14", a radius of 325.00 feet, a chord bearing and distance
- of North 9°43'49" East, 53.09 feet, and a total arc length of 53.15 feet to a point of tangency; 32. South 84°57'18" East, 136.15 feet to a 1/2-inch iron rod with a plastic cap stamped "KHA" set for corner;
- 33. North 8°48'51" West, 163.90 feet to a 1/2-inch iron rod with a plastic cap stamped "KHA" set for corner;
- 34. South 75°39'03" West, 125.95 feet to a 1/2-inch iron rod with a plastic cap stamped "KHA" set for corner;
- 35. in a northwesterly direction, along a non-tangent curve to the left, a central angle of 12°48'20", a radius of 187.98 feet, a chord bearing and distance of North 19°48'38" West, 41.93 feet, and a total arc length of 42.01 feet to a point of tangency;
- 36. North 56°03'48" East, 140.41 feet to a 1/2-inch iron rod with a plastic cap stamped "KHA" set for corner; 37. North 10°01'41" West, 62.95 feet to a 1/2-inch iron rod with a plastic cap stamped "KHA" set for corner;
- 38. North 28°39'06" West, 63.56 feet to a 1/2-inch iron rod with a plastic cap stamped "KHA" set for corner;
- 39. North 49°35'26" West, 70.81 feet to a 1/2-inch iron rod with a plastic cap stamped "KHA" set for corner;
- 40. North 75°55'00" West, 97.58 feet to a 1/2-inch iron rod with a plastic cap stamped "KHA" set for corner; 41. South 73°30'03" West, 97.58 feet to a 1/2-inch iron rod with a plastic cap stamped "KHA" set for corner;

County, to a 1/2-inch iron rod with a plastic cap stamped "KHA" set for a corner:

42. North 62°26'32" West, 56.90 feet to a 1/2-inch iron with a plastic cap stamped "KHA" set marking the southwestern-most corner of aforesaid 157.9603 acre tract on the southeasterly line of Lot 3 of J.F. Nagle Estates, plat of which recorded in Document No. 199900207 of the Official

Public Records of Travis County: THENCE, North 27°33'28" East, 124.35 feet along the southeasterly boundary line of said Lot 3 and the southwest most corner of a called 114.836 acre tract of land described in instrument to Tiffany Brick Co, LP. recorded in Document No. 2003150661TR of the Official Public Records of Travis

THENCE, South 62°20'52" East, 2069.05 feet, departing the easterly line of said Lot 3 of the J.F Nagle Estates and along the southerly boundary line of a called 114.836 acre tract of land, to a 1/2-inch iron rod with a plastic cap stamped "KHA" set for a corner;

THENCE. South 27°47'17" West, 2710.56 feet and along the westerly boundary line of a called 79.13 acres tract of land described in instrument to Laurie Pickerill and Daryl Swenson recorded in Document No. 2018193347 of the Official Public Records of Travis County and to the northerly right-of-way line of said Old Kimbro Road to the POINT OF BEGINNING, and containing 106.055 acres of land in Travis County, Texas. The basis of bearing for this description is the Texas State Plane Coordinate System Grid, Central Zone (FIPS 4203) (NAD'83). All distances are on the surface and shown in U.S. Survey Feet. To convert grid distances to grid, apply the combined SURFACE to GRID scale factor of 0.99992097045. This document was prepared in the office of Kimlev-Horn and Associates, Inc. in San Antonio, Texas.

LOT TABLE			LOT TABLE			LOT TABLE		LOT TABLE			
LOT NO.	ACRES	SQ. FT.	LOT NO.	ACRES	SQ. FT.	LOT NO.	ACRES	SQ. FT.	LOT NO.	ACRES	SQ. FT.
BLOCK A LOT 1 - LANDSCAPE	0.089	3,875	BLOCK B LOT 19	0.143	6,250	BLOCK C LOT 20	0.158	6,875	BLOCK E LOT 6	0.143	6,250
BLOCK A LOT 2	0.196	8,525	BLOCK B LOT 20 - LANDSCAPE	0.082	3,578	BLOCK C LOT 21	0.158	6,875	BLOCK E LOT 7	0.143	6,250
BLOCK A LOT 3	0.178	7,750	BLOCK B LOT 21	0.143	6,250	BLOCK C LOT 22	0.158	6,875	BLOCK E LOT 8	0.143	6,250
BLOCK A LOT 4	0.178	7,750	BLOCK B LOT 22	0.143	6,250	BLOCK C LOT 23	0.158	6,875	BLOCK E LOT 9	0.143	6,250
BLOCK A LOT 5	0.178	7,750	BLOCK B LOT 23	0.143	6,250	BLOCK C LOT 24	0.158	6,875	BLOCK E LOT 10	0.265	11,547
BLOCK A LOT 6	0.178	7,750	BLOCK B LOT 24	0.143	6,250	BLOCK C LOT 25	0.158	6,875	BLOCK E LOT 11	0.304	13,224
BLOCK A LOT 7	0.178	7,750	BLOCK B LOT 25	0.172	7,500	BLOCK C LOT 26	0.187	8,125	BLOCK E LOT 12	0.143	6,250
BLOCK A LOT 8	0.178	7,750	BLOCK B LOT 26	0.143	6,250	BLOCK D LOT 1	0.216	9,422	BLOCK E LOT 13	0.143	6,250
BLOCK A LOT 9	0.178	7,750	BLOCK B LOT 27	0.143	6,250	BLOCK D LOT 2	0.177	7,694	BLOCK E LOT 14	0.143	6,250
BLOCK A LOT 10	0.178	7,749	BLOCK B LOT 28	0.143	6,250	BLOCK D LOT 3	0.172	7,514	BLOCK E LOT 15	0.143	6,250
BLOCK A LOT 11	0.178	7,747	BLOCK B LOT 29	0.143	6,250	BLOCK D LOT 4	0.168	7,334	BLOCK E LOT 16	0.143	6,250
BLOCK A LOT 12	0.178	7,744	BLOCK B LOT 30	0.143	6,250	BLOCK D LOT 5	0.155	6,741	BLOCK E LOT 17	0.143	6,250
BLOCK A LOT 13	0.178	7,742	BLOCK B LOT 31	0.143	6,250	BLOCK D LOT 6	0.211	9,204	BLOCK E LOT 18	0.143	6,250
BLOCK A LOT 14	0.178	7,739	BLOCK B LOT 32	0.143	6,250	BLOCK D LOT 7	0.308	13,417	BLOCK E LOT 19	0.143	6,250
BLOCK A LOT 15 - DRAINAGE	0.089	3,869	BLOCK B LOT 33	0.143	6,250	BLOCK D LOT 8 - DRAINAGE	74.022	3,224,379	BLOCK E LOT 20	0.171	7,452
BLOCK A LOT 16	0.178	7,735	BLOCK B LOT 34	0.143	6,250	BLOCK D LOT 9	0.149	6,506	BLOCK F LOT 1 - LANDSCAPE	0.107	4,656
BLOCK A LOT 17	0.178	7,732	BLOCK B LOT 35	0.143	6,250	BLOCK D LOT 10	0.166	7,243	BLOCK F LOT 2	0.178	7,750
BLOCK A LOT 18	0.177	7,730	BLOCK B LOT 36	0.143	6,250	BLOCK D LOT 11	0.158	6,875	BLOCK F LOT 3	0.178	7,750
BLOCK A LOT 19	0.177	7,707	BLOCK B LOT 37	0.172	7,500	BLOCK D LOT 12	0.158	6,875	BLOCK F LOT 4	0.178	7,750
BLOCK A LOT 20 - LANDSCAPE	0.047	2,060	BLOCK C LOT 1 - LANDSCAPE	0.084	3,653	BLOCK D LOT 13	0.158	6,875	BLOCK F LOT 5	0.178	7,733
BLOCK B LOT 1 - LANDSCAPE	0.084	3,653	BLOCK C LOT 2	0.172	7,500	BLOCK D LOT 14	0.158	6,875	BLOCK F LOT 6	0.170	7,402
BLOCK B LOT 2	0.172	7,500	BLOCK C LOT 3	0.143	6,250	BLOCK D LOT 15	0.158	6,875	BLOCK F LOT 7	0.408	17,774
BLOCK B LOT 3	0.143	6,250	BLOCK C LOT 4	0.143	6,250	BLOCK D LOT 16	0.158	6,875	BLOCK F LOT 8	0.225	9,790
BLOCK B LOT 4	0.143	6,250	BLOCK C LOT 5	0.143	6,250	BLOCK D LOT 17	0.158	6,875	BLOCK F LOT 9	0.176	7,668
BLOCK B LOT 5	0.143	6,250	BLOCK C LOT 6	0.143	6,250	BLOCK D LOT 18	0.158	6,875	BLOCK F LOT 10	0.146	6,374
BLOCK B LOT 6	0.143	6,250	BLOCK C LOT 7	0.143	6,250	BLOCK D LOT 19	0.158	6,875	BLOCK F LOT 11	0.143	6,250
BLOCK B LOT 7	0.143	6,250	BLOCK C LOT 8	0.143	6,250	BLOCK D LOT 20	0.158	6,875	BLOCK F LOT 12	0.143	6,250
BLOCK B LOT 8	0.143	6,250	BLOCK C LOT 9	0.143	6,250	BLOCK D LOT 21	0.158	6,875	BLOCK F LOT 13	0.143	6,250
BLOCK B LOT 9	0.143	6,250	BLOCK C LOT 10	0.143	6,250	BLOCK D LOT 22	0.173	7,538	BLOCK F LOT 14	0.143	6,250
BLOCK B LOT 10	0.143	6,250	BLOCK C LOT 11	0.143	6,250	BLOCK D LOT 23	0.189	8,212	BLOCK F LOT 15	0.143	6,250
BLOCK B LOT 11	0.143	6,250	BLOCK C LOT 12	0.143	6,250	BLOCK D LOT 24	0.201	8,744	BLOCK F LOT 16	0.143	6,250
BLOCK B LOT 12	0.143	6,250	BLOCK C LOT 13	0.158	6,875	BLOCK D LOT 25	0.206	8,968	BLOCK F LOT 17	0.143	6,250
BLOCK B LOT 13	0.143	6,250	BLOCK C LOT 14	0.185	8,077	BLOCK D LOT 26	0.163	7,087	BLOCK F LOT 18	0.185	8,076
BLOCK B LOT 14	0.172	7,500	BLOCK C LOT 15	0.185	8,077	BLOCK E LOT 1	0.171	7,452	BLOCK F LOT 19	0.182	7,943
BLOCK B LOT 15 - DRAINAGE	0.143	6,250	BLOCK C LOT 16	0.158	6,875	BLOCK E LOT 2	0.143	6,250	BLOCK F LOT 20	0.208	9,072
BLOCK B LOT 16	0.143	6,250	BLOCK C LOT 17	0.158	6,875	BLOCK E LOT 3	0.143	6,250	OVERALL BOUNDARY	106.055	4,619,755
BLOCK B LOT 17	0.143	6,250	BLOCK C LOT 18	0.158	6,875	BLOCK E LOT 4	0.143	6,250	ROW	8.361	364,225
BLOCK B LOT 18	0.143	6,250	BLOCK C LOT 19	0.158	6,875	BLOCK E LOT 5	0.143	6,250			

SURVEYOR: KIMLEY-HORN AND ASSOCIATES, INC. 601 NW LOOP 410, SUITE 350 SAN ANTONIO. TEXAS 78216 PH: (210) 541-9166 FAX: (210) 541-8699 CONTACT: JOHN G. MOSIER, R.P.L.S. TBPLS FIRM REGISTRATION NO. 10193973

<u>CIVIL ENGINEER:</u> KIMLEY-HORN AND ASSOCIATES, INC. 10814 JOLLYVILLE ROAD, AVALLON IV, SUITE 200 AUSTIN, TEXAS 78759 TBPE FIRM REGISTRATION NO. F-928 PH: (512) 418-1771 FAX: (512) 418-1791 CONTACT: ALEJANDRO È. GRANADOS RICO, P.E.

OWNER/DEVELOPER: FORESTAR (USA) REAL ESTATE GROUP, INC., A DELAWARE CORPORATION 10700 PECAN PARK BLVD. STE. 150 AUSTIN TEXAS 78750 CONTACT: JEFF SCOTT

MANOR HEIGHTS PHASE 3, SECTION 1

106.055 ACRES

BEING A PORTION OF THOSE CERTAIN 157.9603 ACRE DESCRIBED IN DOCUMENT NO. 2019171725, AND IN CORRECTION DEED IN DOCUMENT NO. 2019176021, OFFICIAL PUBLIC RECORDS OF TRAVIS COUNTY, AND A PORTION OF THAT CERTAIN 3.700 ACRE PORTION OF OLD KIMBRO ROAD IN DOCUMENT NO. 202152193, OFFICIAL PUBLIC RECORDS OF TRAVIS COUNTY, A.C. CALDWELL SURVEY NO. 52, ABSTRACT NO. 154 CITY OF MANOR, TRAVIS COUNTY, TEXAS

FIRM # 10193973 San Antonio, Texas 78216

Drawn by Checked by Project No. Sheet No. 02/04/2022 069255703 8 OF 8 DJG JGM

Copyright © 2022 mley-Horn and Associates, Inc. All rights reserved

1500 County Road 269 Leander, TX 78641

Leander, TX 78646-2029

PO Box 2029



Texas Engineering Firm #4242

Date: Tuesday, November 9, 2021

Alex Granados Kimley-Horn 10814 Jollyville Road, Building 4, Suite 200 Austin TX 78759 alex.granados@kimley-horn.com

Permit Number 2021-P-1363-FP

Job Address: Manor Heights Phase 3-1 Final Plat, Manor, TX. 78653

Dear Alex Granados,

The first submittal of the Manor Heights Phase 3-1 Final Plat (*Final Plat*) submitted by Kimley-Horn and received on March 07, 2022, have been reviewed for compliance with the City of Manor Subdivision Ordinance 263B.

Engineer Review

The review of the submittal package has resulted in the following comments. Should you have any questions or require additional information regarding any of these comments, please contact Pauline Gray, P.E. by telephone at (512) 259-3882 or by email at pgray@gbateam.com.

- 1. Provide a sheet that shows the entirety of Lot 8.
- 2. Provide a description as to what proposed uses are planned for Lot 8.
- 3. Clearly label all proposed lots. It is unclear what the large lot shown on Sheets 2 and 3 is.
- 4. Remove Philip Tryon's name from the P&Z Chairperson signature block.
- 5. The new Mayor is Dr. Christopher Harvey.
- 6. The location of City Limit lines and/or outer boundary of the City's ETJ should be shown on the plat.
- 7. A copy of the approved application for floodplain map amendment or revision as required by FEMA should be provided.

11/9/2021 5:54:35 PM Manor Heights Phase 3-1 Final Plat 2021-P-1363-FP Page 2

Please revise the project plans to address the comments noted above. Following revision, please upload one full set of the revised drawings in PDF format. Please include a comment response narrative indicating how comments have been addressed with your plan resubmittal. To access your project online, please go to www.mygovernmentonline.org and use the online portal to upload your drawings in PDF format.

Additional comments may be generated as requested information is provided. Review of this submittal does not constitute verification that all data, information and calculations supplied by the applicant are accurate, complete, or adequate for the intended purpose. The engineer of record is solely responsible for the completeness, accuracy, and adequacy of his/her submittal, whether or not City Engineers review the application for Ordinance compliance.

Thank you,

Pauline Gray, P.E. Senior Engineer

Pauline M Gray

Jay Engineering, a Division of GBA



November 16, 2021

Pauline Gray, P.E. Senior Engineer Jay Engineering, a Division of GBA 1500 County Road 269 Leander, TX 78646-2029

RE: Permit Number: 2021-P-1363-FP

Manor Heights Phase 3 Section 1 Final Plat, Manor, TX. 78653

Dear Pauline Gray, P.E.:

Please accept this *Comment Response Letter* in reply to your review, dated November 9, 2021, of the first submittal of the *Manor Heights Phase 3 Section 1 Final Plat* submitted on October 14, 2021. Original comments have been included below for reference. Kimley-Horn's responses are in red.

Ordinance Requirements

1. Provide a sheet that shows the entirety of Lot 8.

Response: Sheet 1 has been added to show the entirety of Lot 8

2. Provide a description as to what proposed uses are planned for Lot 8.

Response: Lot 8 will be used and labeled as an Open Space/Drainage area.

3. Clearly label all proposed lots. It is unclear what the large lot shown on Sheets 2 and 3 is.

Response: All proposed lots are labeled. The large lot shown is the remainder of the property and it will be plated with Manor Heights Please 3, Section 2 Final Plat.

4. Remove Philip Tryon's name from the P&Z Chairperson signature block. a description as to what proposed uses are planned for Lot 8.

Response: Philip Tryon's name has been removed.

5. The new Mayor is Dr. Christopher Harvey.

Response: The Mayor has been updated to Dr. Christopher Harvey.

6. The location of City Limit lines and/or outer boundary of the City's ETJ should be shown on the plat.

Response: The City Limit lines are further North of the project.



Page 2

7. A copy of the approved application for floodplain map amendment or revision as required by FEMA should be provided.

Response: A copy of the approved floodplain map revision is provided.

Sincerely,

KIMLEY-HORN AND ASSOCIATES, INC.

Alejandro E. Granda Rico

Alex Granados, P.E. (512) 782-0602

alex.granados@kimley-horn.com

1500 County Road 269 Leander, TX 78641

Leander, TX 78646-2029

PO Box 2029



Texas Engineering Firm #4242

Date: Friday, December 3, 2021

Alex Granados Kimley-Horn 10814 Jollyville Road, Building 4, Suite 200 Austin TX 78759 alex.granados@kimley-horn.com

Permit Number 2021-P-1363-FP

Job Address: Manor Heights Phase 3-1 Final Plat, Manor 78653

Dear Alex Granados,

The subsequent submittal of the Manor Heights Phase 3-1 Final Plat submitted by Kimley-Horn and received on March 07, 2022, have been reviewed for compliance with the City of Manor Subdivision Ordinance 263B. We can offer the following comments based upon our review (satisfied comments stricken, new or outstanding comments in bold):

Engineer Review

The following comments have been provided by Pauline Gray, P.E.. Should you have any questions or require additional information regarding any of these comments, please contact Pauline Gray, P.E. by telephone at (512) 259-3882 or by email at pgray@gbateam.com.

- 1. Provide a sheet that shows the entirety of Lot 8.
- 2. Provide a description as to what proposed uses are planned for Lot 8.
- 3. Clearly label all proposed lots. It is unclear what the large lot shown on Sheets 2 and 3 is.
- 4. Remove Philip Tryon's name from the P&Z Chairperson signature block.
- 5. The new Mayor is Dr. Christopher Harvey.
- 6. The location of City Limit lines and/or outer boundary of the City's ETJ should be shown on the plat.
- 7. A copy of the approved application for floodplain map amendment or revision as required by FEMA should be-provided.

- 8. The registered public surveyor and registered professional engineer shall affix their seal on the plat per City of Manor Subdivision Ordinance Article II Section 24(c)(1)(ii).
- 9. Provide the names and plat or deed references of all owners of lots in previous platted sections of Manor Heights within 300 feet of and shown on this plat per the City of Manor Subdivision Ordinance Article II Section 24(c)(1)(v).
- 10. In the street name document provided, Howser Trace and Thomas Wheeler Way are not reserved names, but they are street names in the plat. Other street names are listed that do not appear on this plat. Please provide approval of all the street names within this plat per City of Manor Subdivision Ordinance Article II Section 24(c)(1)(xi).
- 11. Please include the bearing and distance of all property lines on all sheets within the plat per City of Manor Subdivision Ordinance Article II Section 24(c)(2)(i).
- 12. Please include on the plat drawing sheets the description of all temporary and permanent monuments for the property. The monuments on the outer boundary corners of the plat are crucial. Update the plat per City of Manor Subdivision Ordinance Article II Section 24(c)(3)(ii).
- 13. Provide the document numbers for all of the existing easements shown on the plat per City of Manor Subdivision Ordinance Article II Section 24(c)(2)(iii).
- 14. Some of the lot areas are shown as 6,249 square feet while the PUD has a minimum single family lot size of 6, 250 square feet. Please revise these lots to be in accordance with the PUD and the City of Manor Subdivision Ordinance Article II Section 24(c)(4)(iv).
- 15. If the construction of all improvements needed to serve the subdivision is not completed prior to the filing of the plat for recordation then the developer must provide financial assurance for the completion of the remainder of those improvements in accordance with the City of Manor Subdivision Ordinance Article II Section 24(c)(5)(iii).
- 16. Provide performance and maintenance guarantees as required by the City of Manor Subdivision Ordinance Article II Section 24(c)(5)(ix).
- 17. Note 11 on the Plat references Phase 2 Section 2 of Manor Heights for sidewalk improvements. Please update this to the current plat for Phase 3 Section 1.

Please revise the project plans to address the comments noted above. Following revision, please upload one full set of the revised drawings in PDF format. To access your project online, please go to www.mygovernmentonline.org and use the online portal to upload your drawings in PDF format.

Should you have questions regarding specific comments, please contact the staff member referenced under the section in which the comment occurs. Should you have questions or require additional information regarding the plan review process itself, please feel free to contact me directly. I can be reached by telephone at (512) 259-3882 ex. 307, or by e-mail at pgray@gbateam.com.

Review of this submittal does not constitute verification that all data, information and calculations supplied by the applicant are accurate, complete, or adequate for the intended purpose. The engineer of record is solely responsible for the completeness, accuracy, and adequacy of his/her submittal, whether or not City Engineers review the application for Ordinance compliance.

Thank you,

Pauline M Gray

12/3/2021 3:31:04 PM Manor Heights Phase 3-1 Final Plat 2021-P-1363-FP Page 3

Item 24.

Pauline Gray, P.E. Senior Engineer Jay Engineering, a Division of GBA



January 6, 2022

Pauline Gray, P.E. Senior Engineer Jay Engineering, a Division of GBA 1500 County Road 269 Leander, TX 78646-2029

RE: Permit Number: 2021-P-1363-FP

Manor Heights Phase 3 Section 1 Final Plat, Manor, TX. 78653

Dear Pauline Gray, P.E.:

Please accept this *Comment Response Letter* in reply to your review, dated December 3, 2021, of the first submittal of the *Manor Heights Phase 3 Section 1 Final Plat* submitted on November 16, 2021. Original comments have been included below for reference. Kimley-Horn's responses are in red.

Ordinance Requirements

1. The registered public surveyor and registered professional engineer shall affix their seal on the plat per City of Manor Subdivision Ordinance Article II Section 24(c)(1)(ii).

Response: The seal will be added to the plat after approval for recordation.

2. Provide the names and plat or deed references of all owners of lots in previous platted sections of Manor Heights within 300 feet of and shown on this plat per the City of Manor Subdivision Ordinance Article II Section 24(c)(1)(v).

Response: The names and plat or deed references of surrounding lot owners will be provided on the plat.

3. In the street name document provided, Howser Trace and Thomas Wheeler Way are not reserved names, but they are street names in the plat. Other street names are listed that do not appear on this plat. Please provide approval of all the street names within this plat per City of Manor Subdivision Ordinance Article II Section 24(c)(1)(xi).

Response: Acknowledged, all street name approvals will be provided.

4. Please include the bearing and distance of all property lines on all sheets within the plat per City of Manor Subdivision Ordinance Article II Section 24(c)(2)(i).

Response: The bearing and distance will be provided on the plat.

 Please include on the plat drawing sheets the description of all temporary and permanent monuments for the property. The monuments on the outer boundary corners of the plat are crucial. Update the plat per City of Manor Subdivision Ordinance Article II Section 24(c)(3)(ii).



Page 2

Response: Monument descriptions have been provided on the plat.

6. Provide the document numbers for all of the existing easements shown on the plat per City of Manor Subdivision Ordinance Article II Section 24(c)(2)(iii).

Response: The existing easement document numbers are shown on the plat.

7. Some of the lot areas are shown as 6,249 square feet while the PUD has a minimum single family lot size of 6, 250 square feet. Please revise these lots to be in accordance with the PUD and the City of Manor Subdivision Ordinance Article II Section 24(c)(4)(iv).

Response: Lot areas have been revised to be in accordance with the 6,250 sq ft minimum.

8. If the construction of all improvements needed to serve the subdivision is not completed prior to the filing of the plat for recordation then the developer must provide financial assurance for the completion of the remainder of those improvements in accordance with the City of Manor Subdivision Ordinance Article II Section 24(c)(5)(iii).

Response: Acknowledged.

9. Provide performance and maintenance guarantees as required by the City of Manor Subdivision Ordinance Article II Section 24(c)(5)(ix).

Response: Acknowledged.

10. Note 11 on the Plat references Phase 2 Section 2 of Manor Heights for sidewalk improvements. Please update this to the current plat for Phase 3 Section 1.

Response: Note 11 has been updated to reference Phase 3 Section 1.

Sincerely,

KIMLEY-HORN AND ASSOCIATES, INC.

Alejandro E. Granda Rico

Alex Granados, P.E. (512) 782-0602

alex.granados@kimley-horn.com

1500 County Road 269 Leander, TX 78641

Leander, TX 78646-2029

PO Box 2029



Texas Engineering Firm #4242

Date: Wednesday, February 2, 2022

Alex Granados Kimley-Horn 10814 Jollyville Road, Building 4, Suite 200 Austin TX 78759 alex.granados@kimley-horn.com

Permit Number 2021-P-1363-FP

Job Address: Manor Heights Phase 3-1 Final Plat, Manor 78653

Dear Alex Granados,

The subsequent submittal of the Manor Heights Phase 3-1 Final Plat submitted by Kimley-Horn and received on March 07, 2022, have been reviewed for compliance with the City of Manor Subdivision Ordinance 263B. We can offer the following comments based upon our review (satisfied comments stricken, new or outstanding comments in bold):

Engineer Review

The following comments have been provided by Pauline Gray, P.E.. Should you have any questions or require additional information regarding any of these comments, please contact Pauline Gray, P.E. by telephone at (512) 259-3882 or by email at pgray@gbateam.com.

- 1. Provide a sheet that shows the entirety of Lot 8.
- 2. Provide a description as to what proposed uses are planned for Lot 8.
- 3. Clearly label all proposed lots. It is unclear what the large lot shown on Sheets 2 and 3 is.
- 4. Remove Philip Tryon's name from the P&Z Chairperson signature block.
- 5. The new Mayor is Dr. Christopher Harvey.
- 6. The location of City Limit lines and/or outer boundary of the City's ETJ should be shown on the plat.
- 7. A copy of the approved application for floodplain map amendment or revision as required by FEMA should be-provided.

- 8. The registered public surveyor and registered professional engineer shall affix their seal on the plat per City of Manor Subdivision Ordinance Article II Section 24(c)(1)(ii).
- 9. Provide the names and plat or deed references of all owners of lots in previous platted sections of Manor Heights within 300 feet of and shown on this plat per the City of Manor Subdivision Ordinance Article II Section 24 (c)(1)(v).
- 10. In the street name document provided, Howser Trace and Thomas Wheeler Way are not reserved names, butthey are street names in the plat. Other street names are listed that do not appear on this plat. Please provide approval of all the street names within this plat per City of Manor Subdivision Ordinance Article II Section 24(c)(1) (xi).
- 11. Please include the bearing and distance of all property lines on all sheets within the plat per City of Manor-Subdivision Ordinance Article II Section 24(c)(2)(i).
- 12. Please include on the plat drawing sheets the description of all temporary and permanent monuments for the property. The monuments on the outer boundary corners of the plat are crucial. Update the plat per City of Manor Subdivision Ordinance Article II Section 24(c)(3)(ii).
- 13. Provide the document numbers for all of the existing easements shown on the plat per City of Manor-Subdivision Ordinance Article II Section 24(c)(2)(iii).
- 14. Some of the lot areas are shown as 6,249 square feet while the PUD has a minimum single family lot size of 6, 250 square feet. Please revise these lots to be in accordance with the PUD and the City of Manor Subdivision Ordinance Article II Section 24(c)(4)(iv).
- 15. If the construction of all improvements needed to serve the subdivision is not completed prior to the filing of the plat for recordation then the developer must provide financial assurance for the completion of the remainder of those improvements in accordance with the City of Manor Subdivision Ordinance Article II Section 24(e)(5)(iii).
- 16. Provide performance and maintenance guarantees as required by the City of Manor Subdivision Ordinance Article II Section 24(c)(5)(ix).
- 17. Note 11 on the Plat references Phase 2 Section 2 of Manor Heights for sidewalk improvements. Please update this to the current plat for Phase 3 Section 1.

Please revise the project plans to address the comments noted above. Following revision, please upload one full set of the revised drawings in PDF format. To access your project online, please go to www.mygovernmentonline.org and use the online portal to upload your drawings in PDF format.

Should you have questions regarding specific comments, please contact the staff member referenced under the section in which the comment occurs. Should you have questions or require additional information regarding the plan review process itself, please feel free to contact me directly. I can be reached by telephone at (512) 259-3882 ex. 307, or by e-mail at pgray@gbateam.com.

Review of this submittal does not constitute verification that all data, information and calculations supplied by the applicant are accurate, complete, or adequate for the intended purpose. The engineer of record is solely responsible for the completeness, accuracy, and adequacy of his/her submittal, whether or not City Engineers review the application for Ordinance compliance.

Thank you,

Pauline Gray, P.E. Senior Engineer

Pauline M Gray

Jay Engineering, a Division of GBA



February 4, 2022

Pauline Gray, P.E. Senior Engineer Jay Engineering, a Division of GBA 1500 County Road 269 Leander, TX 78646-2029

RE: Permit Number: 2021-P-1363-FP

Manor Heights Phase 3 Section 1 Final Plat, Manor, TX. 78653

Dear Pauline Gray, P.E.:

Please accept this *Comment Response Letter* in reply to your review, dated February 2, 2022, of the first submittal of the *Manor Heights Phase 3 Section 1 Final Plat* submitted on January 7, 2022. Original comments have been included below for reference. Kimley-Horn's responses are in red.

Ordinance Requirements

1. Provide the names and plat or deed references of all owners of lots in previous platted sections of Manor Heights within 300 feet of and shown on this plat per the City of Manor Subdivision Ordinance Article II Section 24(c)(1)(v).

Response: The names and plat or deed references of surrounding lot owners will be provided on the plat.

2. Please include on the plat drawing sheets the description of all temporary and permanent monuments for the property. The monuments on the outer boundary corners of the plat are crucial. Update the plat per City of Manor Subdivision Ordinance Article II Section 24(c)(3)(ii).

Response: All temporary and permanent monument descriptions have been provided on the plat for all property corners.

Sincerely,

KIMLEY-HORN AND ASSOCIATES, INC.

Alejandro E. Grando Rico

Alex Granados, P.E. (512) 782-0602

alex.granados@kimley-horn.com

1500 County Road 269 Leander, TX 78641

Leander, TX 78646-2029

PO Box 2029



Texas Engineering Firm #4242

Date: Tuesday, March 1, 2022

Alex Granados Kimley-Horn 10814 Jollyville Road, Building 4, Suite 200 Austin TX 78759 alex.granados@kimley-horn.com

Permit Number 2021-P-1363-FP

Job Address: Manor Heights Phase 3-1 Final Plat, Manor 78653

Dear Alex Granados,

The subsequent submittal of the Manor Heights Phase 3-1 Final Plat submitted by Kimley-Horn and received on March 07, 2022, have been reviewed for compliance with the City of Manor Subdivision Ordinance 263B. We can offer the following comments based upon our review (satisfied comments stricken, new or outstanding comments in bold):

Engineer Review

The following comments have been provided by Pauline Gray, P.E.. Should you have any questions or require additional information regarding any of these comments, please contact Pauline Gray, P.E. by telephone at (512) 259-3882 or by email at pgray@gbateam.com.

- 1. Provide a sheet that shows the entirety of Lot 8.
- 2. Provide a description as to what proposed uses are planned for Lot 8.
- 3. Clearly label all proposed lots. It is unclear what the large lot shown on Sheets 2 and 3 is.
- 4. Remove Philip Tryon's name from the P&Z Chairperson signature block.
- 5. The new Mayor is Dr. Christopher Harvey.
- 6. The location of City Limit lines and/or outer boundary of the City's ETJ should be shown on the plat.
- 7. A copy of the approved application for floodplain map amendment or revision as required by FEMA should be-provided.

- 8. The registered public surveyor and registered professional engineer shall affix their seal on the plat per City of Manor Subdivision Ordinance Article II Section 24(c)(1)(ii).
- 9. Provide the names and plat or deed references of all owners of lots in previous platted sections of Manor Heights within 300 feet of and shown on this plat per the City of Manor Subdivision Ordinance Article II Section 24 (c)(1)(v).
- 10. In the street name document provided, Howser Trace and Thomas Wheeler Way are not reserved names, butthey are street names in the plat. Other street names are listed that do not appear on this plat. Please provide approval of all the street names within this plat per City of Manor Subdivision Ordinance Article II Section 24(c)(1) (xi).
- 11. Please include the bearing and distance of all property lines on all sheets within the plat per City of Manor-Subdivision Ordinance Article II Section 24(c)(2)(i).
- 12. Please include on the plat drawing sheets the description of all temporary and permanent monuments for the property. The monuments on the outer boundary corners of the plat are crucial. Update the plat per City of Manor Subdivision Ordinance Article II Section 24(c)(3)(ii).
- 13. Provide the document numbers for all of the existing easements shown on the plat per City of Manor-Subdivision Ordinance Article II Section 24(c)(2)(iii).
- 14. Some of the lot areas are shown as 6,249 square feet while the PUD has a minimum single family lot size of 6, 250 square feet. Please revise these lots to be in accordance with the PUD and the City of Manor Subdivision Ordinance Article II Section 24(c)(4)(iv).
- 15. If the construction of all improvements needed to serve the subdivision is not completed prior to the filing of the plat for recordation then the developer must provide financial assurance for the completion of the remainder of those improvements in accordance with the City of Manor Subdivision Ordinance Article II Section 24(c)(5)(iii).
- 16. Provide performance and maintenance guarantees as required by the City of Manor Subdivision Ordinance Article II Section 24(c)(5)(ix).
- 17. Note 11 on the Plat references Phase 2 Section 2 of Manor Heights for sidewalk improvements. Please update this to the current plat for Phase 3 Section 1.
- 18. The name of the Travis County Clerk should be updated to Rebecca Guerrero.

Please revise the project plans to address the comments noted above. Following revision, please upload one full set of the revised drawings in PDF format. To access your project online, please go to www.mygovernmentonline.org and use the online portal to upload your drawings in PDF format.

Should you have questions regarding specific comments, please contact the staff member referenced under the section in which the comment occurs. Should you have questions or require additional information regarding the plan review process itself, please feel free to contact me directly. I can be reached by telephone at (512) 259-3882 ex. 307, or by e-mail at pgray@gbateam.com.

Review of this submittal does not constitute verification that all data, information and calculations supplied by the applicant are accurate, complete, or adequate for the intended purpose. The engineer of record is solely responsible for the completeness, accuracy, and adequacy of his/her submittal, whether or not City Engineers review the application for Ordinance compliance.

Thank you,

Pauline Gray, P.E. Senior Engineer

Pauline M Gray

Jay Engineering, a Division of GBA



March 7, 2022

Pauline Gray, P.E. Senior Engineer Jay Engineering, a Division of GBA 1500 County Road 269 Leander, TX 78646-2029

RE: Permit Number: 2021-P-1363-FP

Manor Heights Phase 3 Section 1 Final Plat, Manor, TX 78653

Dear Pauline Gray, P.E.:

Please accept this *Comment Response Letter* in reply to your review, dated March 1, 2022, of the first submittal of the *Manor Heights Phase 3 Section 1 Final Plat* submitted on March 7, 2022. Original comments have been included below for reference. Kimley-Horn's responses are in red.

Ordinance Requirements

1. Provide the names and plat or deed references of all owners of lots in previous platted sections of Manor Heights within 300 feet of and shown on this plat per the City of Manor Subdivision Ordinance Article II Section 24(c)(1)(v).

Response: The names and plat or deed references of surrounding lot owners will be provided on the plat. Manor Heights Phase 3-2 callouts have been added to the plat sheets, with document numbers to be added once that plat has been recorded.

2. Please include on the plat drawing sheets the description of all temporary and permanent monuments for the property. The monuments on the outer boundary corners of the plat are crucial. Update the plat per City of Manor Subdivision Ordinance Article II Section 24(c)(3)(ii).

Response: Comment has been determined to be cleared per email correspondence with Pauline on 3/1/2022.

3. The name of the Travis County Clerk should be updated to Rebecca Guerrero.

Response: County clerk has been updated.

Note: A few updates to the plat have been made, listed as follows:

- Wastewater easement shown on Block D, Lot 8 has been updated per correspondence with GBA.
- Fully developed floodplain has been updated to show no proposed floodplain within Block D, Lot 7.
- Back of lot lines for Block D, Lots 1-5 are now of one contiguous line.



Page 2

Sincerely,

KIMLEY-HORN AND ASSOCIATES, INC.

Alejandro E. Granda Rico

Alex Granados, P.E. (512) 782-0602

alex.granados@kimley-horn.com

1500 County Road 269 Leander, TX 78641

Leander, TX 78646-2029

PO Box 2029



Texas Engineering Firm #4242

Date: Friday, April 1, 2022

Alex Granados Kimley-Horn 10814 Jollyville Road, Building 4, Suite 200 Austin TX 78759 alex.granados@kimley-horn.com

Permit Number 2021-P-1363-FP

Job Address: Manor Heights Phase 3-1 Final Plat, Manor 78653

Dear Alex Granados,

The subsequent submittal of the Manor Heights Phase 3-1 Final Plat submitted by Kimley-Horn and received on March 07, 2022, have been reviewed for compliance with the City of Manor Subdivision Ordinance 263B. We can offer the following comments based upon our review (satisfied comments stricken, new or outstanding comments in bold):

Engineer Review

The following comments have been provided by Pauline Gray, P.E.. Should you have any questions or require additional information regarding any of these comments, please contact Pauline Gray, P.E. by telephone at (512) 259-3882 or by email at pgray@gbateam.com.

- 1. Provide a sheet that shows the entirety of Lot 8.
- 2. Provide a description as to what proposed uses are planned for Lot 8.
- 3. Clearly label all proposed lots. It is unclear what the large lot shown on Sheets 2 and 3 is.
- 4. Remove Philip Tryon's name from the P&Z Chairperson signature block.
- 5. The new Mayor is Dr. Christopher Harvey.
- 6. The location of City Limit lines and/or outer boundary of the City's ETJ should be shown on the plat.
- 7. A copy of the approved application for floodplain map amendment or revision as required by FEMA should be-provided.

- 8. The registered public surveyor and registered professional engineer shall affix their seal on the plat per City of Manor Subdivision Ordinance Article II Section 24(c)(1)(ii).
- 9. Provide the names and plat or deed references of all owners of lots in previous platted sections of Manor Heights within 300 feet of and shown on this plat per the City of Manor Subdivision Ordinance Article II Section 24 (e)(1)(v).
- 10. In the street name document provided, Howser Trace and Thomas Wheeler Way are not reserved names, but they are street names in the plat. Other street names are listed that do not appear on this plat. Please provide approval of all the street names within this plat per City of Manor Subdivision Ordinance Article II Section 24(c)(1) (xi).
- 11. Please include the bearing and distance of all property lines on all sheets within the plat per City of Manor-Subdivision Ordinance Article II Section 24(c)(2)(i).
- 12. Please include on the plat drawing sheets the description of all temporary and permanent monuments for the property. The monuments on the outer boundary corners of the plat are crucial. Update the plat per City of Manor Subdivision Ordinance Article II Section 24(e)(3)(ii).
- 13. Provide the document numbers for all of the existing easements shown on the plat per City of Manor-Subdivision Ordinance Article II Section 24(c)(2)(iii).
- 14. Some of the lot areas are shown as 6,249 square feet while the PUD has a minimum single family lot size of 6, 250 square feet. Please revise these lots to be in accordance with the PUD and the City of Manor Subdivision Ordinance Article II Section 24(c)(4)(iv).
- 15. If the construction of all improvements needed to serve the subdivision is not completed prior to the filing of the plat for recordation then the developer must provide financial assurance for the completion of the remainder of those improvements in accordance with the City of Manor Subdivision Ordinance Article II Section 24(c)(5)(iii).
- 16. Provide performance and maintenance guarantees as required by the City of Manor Subdivision Ordinance Article II Section 24(c)(5)(ix).
- 17. Note 11 on the Plat references Phase 2 Section 2 of Manor Heights for sidewalk improvements. Please update this to the current plat for Phase 3 Section 1.
- 18. The name of the Travis County Clerk should be updated to Rebecca Guerrero.
- 19. Per General Note #16, there are lots being dedicated to the City that are to be maintained by the HOA. Per the Development Agreement(DA), a license agreement is required along with a warranty deed for lots that are dedicated to the City and are to be maintained by the HOA.
- 20. General Note #16 states that the City will be maintaining landscape lots. The City does not want to maintain or own landscape lots.
- 21. The DA should be reviewed to verify which lots are to be dedicated to the City.

4/1/2022 1:23:38 PM Manor Heights Phase 3-1 Final Plat 2021-P-1363-FP Page 3

Item 24.

Please revise the project plans to address the comments noted above. Following revision, please upload one full set of the revised drawings in PDF format. To access your project online, please go to www.mygovernmentonline.org and use the online portal to upload your drawings in PDF format.

Should you have questions regarding specific comments, please contact the staff member referenced under the section in which the comment occurs. Should you have questions or require additional information regarding the plan review process itself, please feel free to contact me directly. I can be reached by telephone at (512) 259-3882 ex. 307, or by e-mail at pgray@gbateam.com.

Review of this submittal does not constitute verification that all data, information and calculations supplied by the applicant are accurate, complete, or adequate for the intended purpose. The engineer of record is solely responsible for the completeness, accuracy, and adequacy of his/her submittal, whether or not City Engineers review the application for Ordinance compliance.

Thank you,

Pauline Gray, P.E. Senior Engineer

Pauline M Gray

Jay Engineering, a Division of GBA



Texas Engineering Firm #4242

Date: Monday, April 4, 2022

Alex Granados Kimley-Horn 10814 Jollyville Road, Building 4, Suite 200 Austin TX 78759 alex.granados@kimley-horn.com

Permit Number 2021-P-1363-FP

Job Address: Manor Heights Phase 3-1 Final Plat, Manor 78653

Dear Alex Granados,

We have conducted a review of the final plat for the above-referenced project, submitted by Alex Granados and received by our office on March 07, 2022, for conformance with City of Manor Code of Ordinances Chapter 10, Section 10.02 Exhibit A, Article II, Section 24. The Plat appears to be in general compliance with City Ordinance requirements and we, therefore, take no exception to their approval as presented. Please submit TWO (2) mylar copies of the final plat along with a current tax certificate and a check made out to Travis County for the filing fees to the City of Manor for signatures. One mylar is for City records and the other is for Travis County.

Review of this submittal does not constitute verification that all data, information and calculations supplied by the applicant are accurate, complete or adequate for the intended purpose. The engineer of record is solely responsible for the completeness, accuracy and adequacy of his/her submittal, whether or not City Engineers review the application for Ordinance compliance. Please call if you have any questions or need additional information.

Sincerely,

Pauline Gray, P.E. Senior Engineer

Vanline M. Gray

Jay Engineering, a Division of GBA

1500 County Road 269 Leander, TX 78641

PO Box 2029



AGENDA ITEM SUMMARY FORM

PROPOSED MEETING DATE: April 13, 2022

PREPARED BY: Scott Dunlop, Interim City Manager

DEPARTMENT: Administration

AGENDA ITEM DESCRIPTION:

Consideration, discussion, and possible action on a Zoning Ordinance Amendment to amend the definitions, residential land use conditions, general development regulations for Multi-Family districts, non-residential uses in non-residential and mixed-use zoning districts; non-residential and mixed-use land use conditions, non-residential and mixed-use development standards, Single Family Attached and Multi-Family and mixed-use architectural standards, and nonconforming structures.

BACKGROUND/SUMMARY:

See attached explanations page

LEGAL REVIEW: Not Applicable

FISCAL IMPACT: No
PRESENTATION: No
ATTACHMENTS: Yes

- Zoning Ordinance Amendment
- Explanations page

STAFF RECOMMENDATION:

It is City Staff's recommendation that the Planning and Zoning Commission approve a Zoning Ordinance Amendment to amend the definitions, residential land use conditions, general development regulations for Multi-Family districts, non-residential uses in non-residential and mixed-use zoning districts; non-residential and mixed-use land use conditions, non-residential and mixed-use development standards, Single Family Attached and Multi-Family and mixed-use architectural standards, and nonconforming structures.

PLANNING & ZONING COMMISSION: Recommend Approval Disapproval None

ORDINANCE _____

AN ORDINANCE OF THE CITY OF MANOR, AMENDING CHAPTER 14, ZONING, OF THE CODE OF ORDINANCES OF THE CITY OF MANOR, TEXAS, BY PROVIDING FOR THE AMENDMENT OF DEFINITIONS AND RESIDENTIAL LAND USE CONDITIONS; MODIFYING GENERAL DEVELOPMENT REGULATIONS FOR MULTI-FAMILY DISTRICTS; AMENDING NON-RESIDENTIAL USES IN NON-RESIDENTIAL AND MIXED-USE ZONING DISTRICTS; AMENDING NON-RESIDENTIAL AND MIXED-USE LAND USE CONDITIONS; AMENDING NON-RESIDENTIAL AND MIXED-USE DEVELOPMENT STANDARDS; AMENDING SINGLE FAMILY ATTACHED AND MULTI-FAMILY AND MIXED-USE ARCHITECTURAL STANDARDS; AND AMENDING NONCONFORMING **STRUCTURES**; **PROVIDING** FOR SEVERABILITY CLAUSE, PROVIDING SAVINGS, OPEN MEETINGS AND EFFECTIVE DATE CLAUSES; AND PROVIDING FOR RELATED MATTERS.

WHEREAS, the City of Manor, Texas (the "City") is a home-rule City authorized to regulate zoning within its city limits; and

WHEREAS, the City Council of the City of Manor, Texas (the "City Council") reviews the City's zoning regulations from time to time to consider amendments to Chapter 14, Zoning of the City's Code of Ordinances (the "Zoning Ordinance"); and

WHEREAS, the City finds it necessary to amend the Zoning Ordinance and adopt the amendments set forth in this ordinance; and

WHEREAS, the City finds that the Zoning Ordinance should be amended to better provide an attractive living environment and to protect health, safety, morals and welfare of the present and future residents of the City; and

WHEREAS, the City Council has determined that the proposed amendments are reasonable and necessary to more effectively guide and manage the development and use of land.

NOW, THEREFORE, BE IT ORDAINED BY THE CITY COUNCIL OF THE CITY OF MANOR, TEXAS, THAT:

SECTION 1. Findings. The foregoing recitals are hereby found to be true and correct and are hereby adopted by the City Council and made a part hereof for all purposes as findings of fact.

SECTION 2. <u>Amendment of Code of Ordinances</u>. The City Council hereby amends Chapter 14, Zoning of the Manor Code of Ordinances (the "Zoning Ordinance") to amend the definitions, residential land use conditions, general development regulations for Multi-Family districts, non-residential uses in non-residential and mixed-use zoning districts; non-residential and mixed-use land use conditions, non-residential and mixed-use development standards, Single

Family Attached and Multi-Family and mixed-use architectural standards, and nonconforming structures; as provided for in Sections 3 through 12 of this Ordinance.

SECTION 3. <u>Amendment of Section 14.01.008 Definitions</u>. Section 14.01.008 of the Zoning Ordinance is hereby amended as follows:

- (a) The definition for "Church or rectory" is hereby amended in its entirety to read as follows:
 - "Church or rectory See: Religious assembly."
- (b) The definition for "Construction and equipment sales, minor" is hereby amended in its entirety to read as follows:
 - "Construction and equipment sales, minor means a building of structure used for the inside display, sale, rental, or storage of light machinery, including, but not limited to lawn mowers, tools, and other small machinery. This use also includes the sale of electrical, plumbing, and mechanical (HVAC) supplies and equipment."
- (c) The definition for "Drive Aisle" is hereby added in alphabetical order to read as follows:
 - "Drive aisle means a circulation route for vehicular traffic through a parking lot, site or property, and may connect to a driveway."
- (d) The definition for "Drive Aisle, Major" is hereby added in alphabetical order to read as follow:
 - "Drive aisle, major means a primary circulation route for vehicular traffic through a development which provides access to two (2) or more lots. Major drive aisles typically intersect with a public right-of-way or other major drive aisles."
- (e) The definition for "Dwelling (single-family attached)" is hereby amended in its entirety to read as follows:
 - "Dwelling (single-family attached) See: Townhouse."
- (f) The definition for "Religious Assembly" is hereby amended in its entirety to read as follows:
 - "Religious assembly means regular organized religious worship or religious education in a permanent or temporary building, as permitted in this Chapter. The use excludes private primary and secondary educational facilities, community recreational facilities, day care facilities, and park facilities as principle uses. A property tax exemption is prima facie evidence of religious assembly use."

SECTION 4. <u>Amendment of Section 14.02.006 Residential Land Use Conditions</u>

<u>Table.</u> Section 14.02.006 of the Zoning Ordinance is hereby amended as follows:

(a) The Residential Land Use and Conditions for "Single Family Attached (3 or more units) is hereby amended in its entirety to read as follows:

Single Family Attached (3 or more units)	 When located in a MF-1 or MF-2 district, the following development standards of the Townhome district apply to each Single Family Attached structure: Maximum height, Minimum dwelling unit size, and Maximum units per structure. When constructed in a common development (same property) with Multi-Family structures, all setback types for the entire property follow the more restrictive standard. Architectural, parking and landscaping standards for the Single Family Attached (Townhome) district apply to Single Family Attached structures and areas.
--	--

SECTION 5. <u>Amendment of Section 14.02.007(b) General Development Regulations</u> <u>for MF-2</u> Section 14.02.007(b) of the Zoning Ordinance is hereby amended to revise the following:

(a) Multi-Family 25 (MF-2) District "Exterior Side Setback to Residential" is revised to read as follows:

Exterior Side Setback to Residential (4)	1-story: 25'
	2-story: 50'
	3-story: 80'
	4-story: 80'

(b) Multi-Family 25 (MF-2) District "Rear Setback to Residential" is revised to read as follows:

Rear Setback to Residential (4)	1-story: 25'
	2-story: 50'
	3-story: 80'
	4-story: 80'

(c) Multi-Family 25 (MF-2) District "Maximum Height" is revised to read as follows:

Maximum Height	55'
maximum neight	33

SECTION 6. <u>Amendment of Section 14.02.017(c) Non-Residential Uses in Non-Residential and Mixed-Use Zoning Districts.</u> Section 14.02.017(c) of the Zoning Ordinance is hereby amended to revise the Non-Residential and Mixed-Use District use "Offices, Showroom" to read as follows:

	OS	I-1	I-2	GO	NB	DB	C-1	C-2	C-3	IN-1	IN-2
Offices,								D	D	D	
Showroom								Г	Г	Г	

SECTION 7. <u>Amendment of Section 14.02.019 Non-Residential and Mixed-Use Land Use Conditions</u>. Section 14.02.019 of the Zoning Ordinance is hereby amended to revise in its entirety the Non-Residential and Mixed-Use Land Use Condition for "Offices, Warehouse" to read

as follows:

Offices, Warehouse	• It is not located within 600 feet from the lot line of a SF-E, SF-1, SF-2, TF, or TH residential district measured along a straight line between the closest district boundary lines.
	• Truck bays and loading docks are located perpendicular to the public right-of-way and on an interior side or rear elevation of the building, provided they do not abut a street or highway or a SF-E, SF-1, SF-2, TF, or TH residential district.
	 Access is taken from a collector or higher classification roadway.

SECTION 8. <u>Amendment of Section 14.02.020(a)</u> <u>General Development Regulations</u> <u>for C-1</u>. Section 14.02.020(a) of the Zoning Ordinance is hereby amended to revise the Light Commercial (C-1) District "Maximum Height" is to read as follows:

3.6 ' IT' 1.	(0)
Maximum Height	60'

SECTION 9. <u>Amendment of Section 14.02.020(c) Non-Residential and Mixed-Use</u> <u>District Development Standards Table Notes</u>. Section 14.02.020(c) of the Zoning Ordinance is hereby amended to revise and add the following subsections:

- (a) Subsection (2) is hereby amended and revised in its entirety to read as follows:
- "(2) Institutional small (I-1), institutional large (I-2), general office (GO), light commercial (C-1), medium commercial (C-2), and heavy commercial (C-3) non-residential properties located within the historic district as defined in section 14.02.031 shall have a minimum of sixty (60) percent front facade masonry and fifty (50) percent overall facade masonry. Percent calculations are based on total exterior facades excluding window and door

openings. Masonry is considered stone, brick, or cement stucco and excludes cementitious planking."

- (b) Subsections (3) and (4) are hereby added to read as follows:
- "(3) Light Industrial (IN-1) and Heavy Industrial (IN-2) non-residential properties located within the historic district as defined in <u>section 14.02.031</u> shall have a minimum of forty (40) percent front facade masonry. Percent calculations are based on total exterior facades excluding window and door openings. Masonry is considered stone, brick, or cement stucco and excludes cementitious planking.
- (4) On approval by the commission, NB and DB lots having approximately 5,750 square feet of lot area or less may request approval of reduced setbacks from one or more of the setback requirements for the zoning district. The commission shall consider the lot uses to determine whether reduction of the setback requirements is appropriate. Upon approval of building plans, the setbacks may be not less than five-foot side yard, ten-foot rear yard, fifteen-foot street side yard setback and fifteen-foot front yard setback. Lots owned by the same person may be combined into one building site."

SECTION 10. <u>Amendment of Section 14.02.062(b)(13)(B) Single Family Attached</u> <u>Garage Standards.</u> Section 14.02.062(b)(13)(B) of the Zoning Ordinance is hereby amended in its entirety to read as follows:

- "(B) Dwelling units may have a garage face a public right-of-way (front-loaded) provided the garage does not face a collector or arterial road, the garage does not extend past the front facade of the dwelling unit, and the garage door(s) maintains an architectural theme of the unit. A dwelling unit within the same development, located across a local street, and facing an aforementioned front loaded dwelling unit, may also be front loaded.
- (i) A front-loading garage, or the area including the garage door and four (4) feet around the garage door, whichever is wider, may occupy no more than sixty-five (65) percent of the unit's linear frontage. Garage door areas that occupy fifty (50) percent or less shall include one element from the following list. Garage door areas that occupy between fifty-one (51) percent and sixty-five (65) percent shall contain at least three (3) elements from the following list:
 - a. Integrated trim or banding around the garage door.
 - b. Garage door relief detailing, including windows.
 - c. Decorative hardware including hinges and handles.
 - d. Single garage doors with a minimum ten-inch separation.
 - e. Architectural roof above the garage.
 - f. Other elements as approved by the building official."

SECTION 11. <u>Amendment of Section 14.02.064(b)(16) Multi-Family Garage Standards.</u> Section 14.02.064(b)(16) of the Zoning Ordinance is hereby amended in its entirety to read as follows:

- "(16) Garage standards.
 - (A) When visible from street rights-of-way, garages shall be located on the side or behind the rear facades of the multi-family buildings.
 - (i) Alternatively, if visible from street rights-of-way, landscaping and walls shall be provided between the garages and the street right-of-way that at minimum meets the Bufferyard Standards of Section 15.03.023.
 - (B) When provided, the minimum garage dimensions are 12-foot by 20-foot (inside dimensions) per parking space.
 - (C) Garage structures shall have the same materials and mix as facades of the primary residential structure.
 - (D) Surface parking lots located within a setback adjacent to a residential use, excluding Multi-Family 15 (MF-1) and Multi-Family 25 (MF-2), shall not be permitted.
 - (i) Alternatively, single story structures containing garage spaces may be permitted between a multi-family structure and a residential use to buffer the multi-family parking area from the residential use."

SECTION 12. <u>Amendment of Section 14.04.002(a) Nonconforming Structures.</u> Section 14.04.002(a) of the Zoning Ordinance is hereby amended in its entirety to read as follows:

"(a) Normal repairs and maintenance may be made to a nonconforming building or structure; provided that no structure alterations shall be made except those required by law or ordinance or those necessary for installing or enclosing required sanitary facilities, such as toilets and bathrooms. Structure alterations include, but are not limited to, façade modifications beyond normal repairs and maintenance. Façade modifications beyond normal repairs and maintenance shall conform to all regulations of the district in which the structure is located."

SECTION 13. Construction

The terms and provisions of this Ordinance shall not be construed in a manner to conflict with Chapter 211 of the Texas Local Government Code and if any term or provision of this Ordinance shall appear to conflict with any term, provision or condition of Chapter 211, such Ordinance term or provision shall be read, interpreted and construed in a manner consistent with and not in conflict with such Chapter, and, if possible, in a manner to give effect to both. The standard and accepted rules of statutory construction shall govern in construing the terms and provisions of this Ordinance.

SECTION 14. Repealing all Conflicting Ordinances

All ordinances or parts of ordinances governing zoning in force when the provisions of this Ordinance become effective which are inconsistent with or in conflict with the terms and provisions contained herein are amended only to the extent of such conflict. In the event of a conflict or inconsistency between this ordinance and any other code or ordinance of the city, the terms and provisions of this ordinance shall govern.

SECTION 15. Savings Clause

This City Council of the City of Manor, Texas hereby declares if any section, subsection, paragraph, sentence, clause, phrase, work or portion of this Ordinance is declared invalid, or unconstitutional, by a court of competent jurisdiction, that, in such event that it would have passed and ordained any and all remaining portions of this ordinance without the inclusion of that portion or portions which may be so found to be unconstitutional or invalid, and declares that its intent is to make no portion of this Ordinance dependent upon the validity of any portion thereof, and that all said remaining portions shall continue in full force and effect.

SECTION 16. Severability

If any provision of this Ordinance or the application of any provision to any person or circumstance is held invalid, the invalidity shall not affect other provisions or applications of the ordinance which can be given effect without the invalid provision or application, and to this end the provisions of this Ordinance are declared to be severable.

SECTION 17. Open Meetings

It is hereby officially found and determined that the meeting at which this Ordinance is passed was open to the public as required and that public notice of the time, place and purpose of said meeting was given as required by the Open Meetings Act, Chapter 551 of the Texas Government Code.

SECTION 18. Effective Date

This Ordinance shall take effect immediately from and after its passage and publication in accordance with the provisions of Chapter 52 of the Texas Local Government Code.

PASSED AND APPROVED on First Reading this the	day of	2022
FINALLY PASSED AND APPROVED on this the	day of	2022

THE CITY OF MANOR, TEXAS

Dr. Christopher Harvey, Mayor

ATTEST:

Lluvia T. Almaraz, TRMC City Secretary

Zoning Code Amendments

Section 3

- Clarified that the definition for "Church or rectory" is the same as "Religious Assembly"
- Added in "Construction and Equipment Sales, minor" that electrical, plumbing, and HVAC sales are included
- Added definitions for Drive Aisle and Drive Aisle, Major
- Clarified that the definition for "Dwelling (single-family attached) is the same as Townhouse
- Added in "Religious Assembly" definition that education facilities, community recreation, daycare facilities, and park facilities are excluded as principle uses.

Section 4

- Removed from the Single Family Attached conditions the standard that Townhome areas within MF-1 or MF-2 zoned area be at the TH density of 12 units acre.
 - o If a property is provided MF-1 (15 units/acre) or MF-2 (25 units/acre) then Townhomes built in those zoning districts could also be at that density rather than 12 units/acre

Section 5

- Increased MF-2 to 4-stories
- Increased maximum height to 55'
 - Was 3-stories and 45'

Section 6

- Added "Offices, Showroom" as a permitted use in C-2
 - It's primarily a retail, sales tax generating use so would appropriate in C-2. It had just been in C-3 and IN-1

Section 7

- Specified the residential districts that "Office, Warehouses" must be located 600' or further away from.
 - Had been all residential districts. Now MF-1 and MF-2 are excluded and can be within 600' of an Office, Warehouse

Section 8

- Increased C-1 Light Commercial to 60' to match C-2 and C-3
 - o Had been 45'

Section 9

- Pulled IN-1 and IN-2 out of the section with other non-residential uses that provided for
 masonry and created a separate section to provide masonry standards that are specific for IN-1
 and IN-2 uses. This was set at 40% of the front façade, when we can enforce it.
 - It had been 60% and 50% overall, which on large 100,000 sf or larger industrial buildings is not necessary

- Added a new section that allows for NB and C-1 lots that are 5,750 sf (standard lot size in the older part of the city) to reduce their setbacks via Planning Commission approval.
 - This is already allowed for in residential districts but allowing it for NB and C-1 will help make development in the older part of the city easier for commercial projects

Section 10

- Updated the garage standards for Single Family attached (Townhomes)
 - The front façade garage percentage had been capped at 40%, but it was changed to mirror what is permitted for Single Family detached homes that allows them to go up to 65% with additional architectural detailing

Section 11

- Updated garage standards for Multi-Family (MF-1 and MF-2) to not make a certain percentage of the parking mandatory garage spaces.
 - The update provides mitigations IF garages are required, like bufferyards if they face a
 public right of way, minimum dimensions, and that single story detached garage
 structures can be an additional buffer to other residential uses
 - Prior code had 50% of the number of units had to be garage spaces and 50% of those had to be incorporated into the principle structure(s). For example, a 300 unit project would need 150 garage spaces and of that 75 had to be within the multi-family buildings themselves.

Section 12

 Updated the Nonconforming Structures sections to better clarify that modifying facades beyond normal maintenance requires the façade to meet our masonry standards, when we can enforce them.



AGENDA ITEM SUMMARY FORM

PROPOSED MEETING DATE: April 13, 2022

PREPARED BY: Scott Dunlop, Interim City Manager

DEPARTMENT: Administration

AGENDA ITEM DESCRIPTION:

Consideration, discussion, and possible action on a Rezoning Application for 26.30 acres, more or less, out of the Greenbury Gates Survey No. 63 and James Manor Survey No. 40, and being located near the intersection of N. FM 973 and Shadowglen Trace, Manor, TX from Medium Commercial (C-2) to Multi-Family 25 (MF-2).

Applicant: Metcalfe, Wolff, Stuart & Williams, LLP

Owner: Edward Butler BACKGROUND/SUMMARY:

This 26 acres is directly south of the 40 acres that MISD is constructing their K-8 School. South of this property remains C-2 Medium Commercial. There is a planned roadway through the commercial tract that would provide this MF-2 tract with access to US 290 as well as FM 973. 26 acres of MF-2 could be up to 650 units, but they have proposed 600 units.

LEGAL REVIEW: Not Applicable

FISCAL IMPACT: No PRESENTATION: No ATTACHMENTS: Yes

Letter of IntentMapsNoticesLabels

Survey

STAFF RECOMMENDATION:

It is City Staff's recommendation that the Planning and Zoning Commission a Rezoning Application for 26.30 acres, more or less, out of the Greenbury Gates Survey No. 63 and James Manor Survey No. 40, and being located near the intersection of N. FM 973 and Shadowglen Trace, Manor, TX from Medium Commercial (C-2) to Multi-Family 25 (MF-2).

PLANNING & ZONING COMMISSION: Recommend Approval Disapproval None



TALLEY WILLIAMS
Partner

twilliams@mwswtexas.com 512-404-2234

March 11, 2022

Mr. Scott Dunlop Interim City Manager 105 E Eggleston St., Manor, Texas 78653 Via Online Submittal

Re:

Application for Rezoning; Approximately 26.30 acres (designated as Lot 1, Block A) within the Butler-Manor Project located at E. US 290 and 13100 N. FM 973 (the "Property").

Dear Mr. Dunlop:

As representatives of the owner of the above stated Property we respectfully submit the attached Zoning Application to request a change from Medium Commercial (C-2) to Multi-family 25 (MF-2). The Property is located within the Butler-Manor Project located at E. US 290 and 13100 N. FM 973 and is currently undeveloped (see attached Location Map).

The Property is part of the Butler-Manor Project which is a mixed-use development that also includes commercial and residential uses as well as publicly accessible open space. The Property will provide a unique and highly amenitized multifamily development in this high quality, pedestrian oriented development of horizontal mixed use, which is desired by the City of Manor.

Attached to this application is a Microsoft Word document with the names and addresses of property owners within 300 feet of the Property, tax certificates and metes and bounds for the Property.


If you have any questions about the proposed Zoning Application or need additional information, please do not hesitate to contact me at your convenience. Thank you for your time and attention to this project.

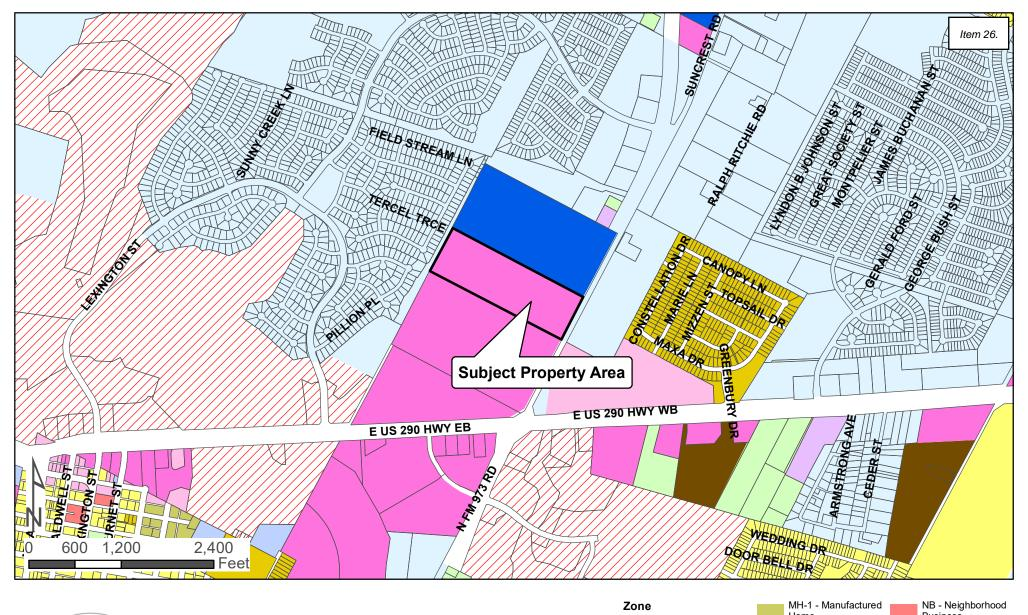
Very truly yours,

felley Williams

Talley Williams

ZONING EXHIBIT






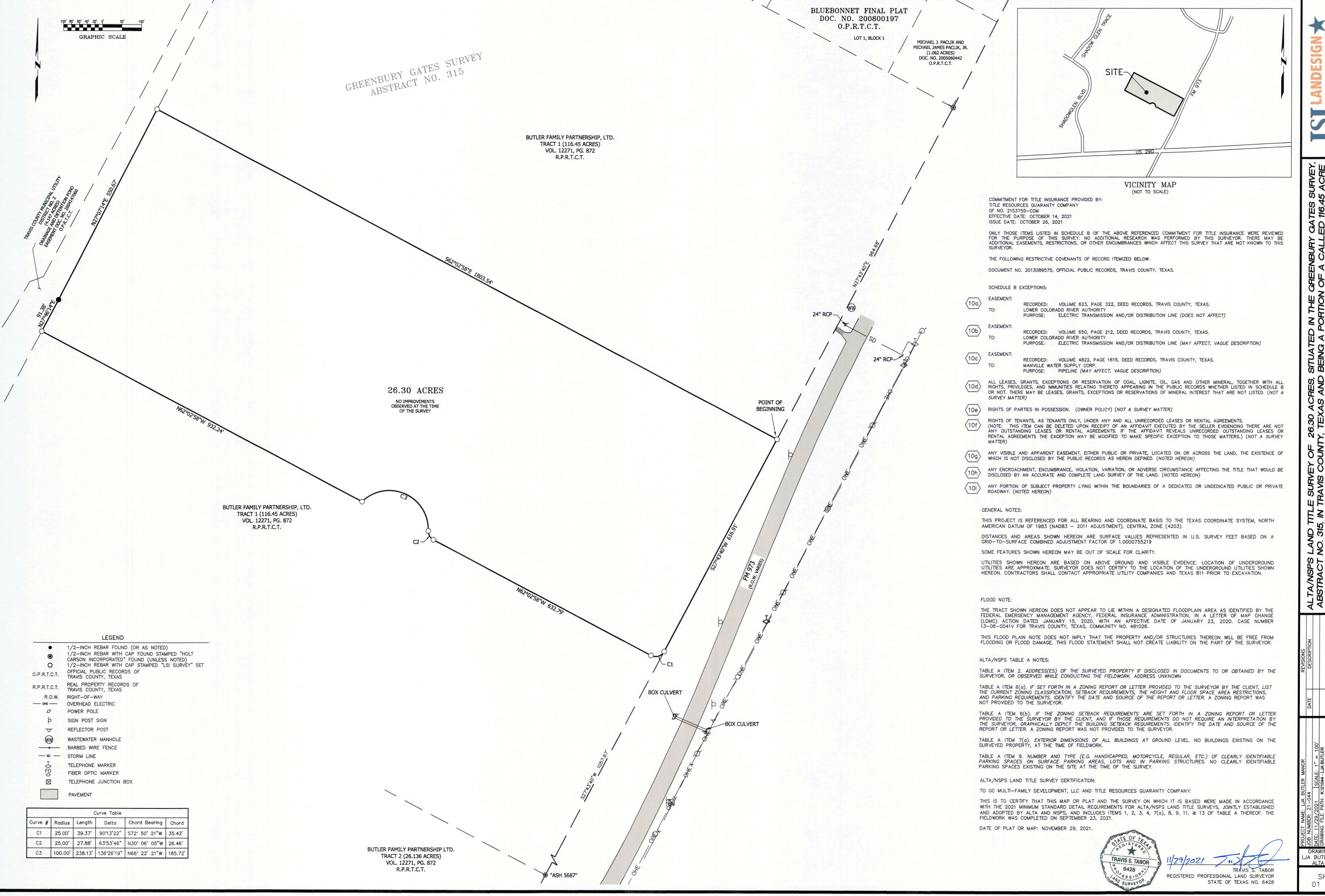


Current: Medium Commercial (C-2)

Proposed: Multi-Family 25 (MF-2)



Commercial



JA BUTLER MANOI ALTA NORTH

01 of 01



March 31, 2022

City of Manor Development Services

Notification for a Rezoning Application

Case Number: 2022-P-1426-ZO Case Manager: Scott Dunlop

Contact: sdunlop@cityofmanor.org - 512-215-8262

The City of Manor Planning and Zoning Commission and City Council will be conducting regularly scheduled meetings for the purpose of considering and acting upon on a Rezoning Application for 26.30 acres, more or less, and being located near the intersection of N. FM 973 and Shadowglen Trace, Manor, TX. The request will be posted on the agenda as follows:

<u>Public Hearing</u>: Conduct a public hearing on a Rezoning Application for 26.30 acres, more or less, out of the Greenbury Gates Survey No. 63 and James Manor Survey No. 40, and being located near the intersection of N. FM 973 and Shadowglen Trace, Manor, TX from Medium Commercial (C-2) to Multi-Family 25 (MF-2).

Applicant: Metcalfe, Wolff, Stuart & Williams, LLP

Owner: Edward Butler

The Planning and Zoning Commission will meet at 6:30PM on April 13, 2022 at 105 East Eggleston Street in the City Hall Council Chambers.

The City Council will meet at 7:00PM on April 20, 2022 at 105 East Eggleston Street in the City Hall Council Chambers.

You are being notified because you own property within 300 feet of the property for which this Rezoning Application has been filed. Comments may also be addressed to the email address or phone number above. Any communications received will be made available to the Commissioners and Council Members during the discussion of this item.

Wilken Walter William 11625 Sun Glass Dr. Manor, TX 78653-3885

Waldon Charles L & Aursha R 11621 Sun Glass Dr. Manor, TX 78653-3885

Itnyre Stephen C & Sandra L 11617 Sun Glass Dr. Manor, TX 78653-3885

Spead Brent William & Shyla Anahita 11613 Sun Glass Dr. Manor, TX 78653-3885

> Holmes Charlie P.O. Box 27626 Macon, GA 31221-7626

Vandenberg Kristin L & Scott P 11605 Sun Glass Dr. Manor, TX 78653-3883

> Bell-Sexton Coretta 11601 Sun Glass Dr. Manor, TX 78653-3883

> Lewis Gladys & Jeffrey 11517 Sun Glass Dr. Manor, TX 78653-3883

Hernandez Mayra 11513 Sun Glass Dr. Manor, TX 78653

White Jennifer & Michael 11509 Sun Glass Dr. Manor, TX 78653 Ajai Akinyemi P 11505 Sun Glass Dr. Manor, TX 78653

Phillips Todd Curtis 11501 Sun Glass Dr. Manor, TX 78653

Bita Aspazia 13832 Field Spar Dr. Manor, TX 78653

Prieto Daisy & Salvador U Flores 13828 Field Spar Dr. Manor, TX 78653

> Benedetti Brett R 13824 Field Spar Dr. Manor, TX 78653

Acosta Carmen & Rodolfo 13820 Field Spar Dr. Manor, TX 78653

Curtis Sean & Summer 913 N. Inyo St. Ridgecrest, CA 93555-3000

Emamian Seyed-Amir & Priscilla 13812 Field Spar Dr. Manor, TX 78653

Wood Terrence 25551 SE 41st Ct Sammamish, WA 98029-7769

Hernandez Alejandra & Carlos 13825 Long Shadow Dr. Manor, TX 78653 Gruza Agata & Eric Michael Daley 13824 Long Shadow Dr. Manor, TX 78653

Gigl Michael William 20417 Crooked Stick Dr. Pflugerville, TX 78660-8196

Haney David L & Josie U 13825 Tercel Trce. Manor, TX 78653

Kendrick Willie & Carmen Maria 13824 Tercel Trce. Manor, TX 78653

> Forsythe Stacia Kaye 13816 Tercel Trce. Manor, TX 78653

Jones Michael & Lindsay 13821 Field Spar Dr. Manor, TX 78653

Kim Chae Kyung 13817 Field Spar Dr. Manor, TX 78653

Taylor Williams Wesley Jr. 11733 Pillion Pl. Manor, TX 78653 Hayes Maura & Terrence III Suarez Humberto Del La Garza Benjamin & Marisa 11737 Pillion Pl. 11717 Pillion Pl. 11708 Pillion Pl. Manor, TX 78653 Manor, TX 78653 Manor, TX 78653 Henry Daffney A Mullen Thomas & Amanda Timmerman Commercial Investments LP 13745 Shady Ridge Ln. 11713 Pillion Pl. 501 Vale St. Manor, TX 78653 Manor, TX 78653 Austin, TX 78746-5732 **Hunt Anthony & Victoria** Stiggers Gary L Monroe Ozie SR Family Trust 11729 Pillion Pl. P.O. BOX 254 11720 Pillion Pl. Manor, TX 78653 Manor, TX 78653-0254 Manor, TX 78653 Board of Trustees of the Manor Mcarthur Marilyn D Independent Brown George Jr 11725 Pillion Pl. P.O. BOX 9190 P.O. Box 1158 Manor, TX 78653 % Butler Family Partnership Manor, TX 78653 Austin, TX 78766-9190 Manker Michael & Lauren Ambuhl Allen C & Debra K Young 11721 Pillion Pl. 11712 Pillion Pl. Manor, TX 78653 Manor, TX 78653